AGENDA® PLANNING AND ZONING COMMISSION MEETING CITY HALL, 385 SOUTH GOLIAD, ROCKWALL, TEXAS JUNE 9, 2020 IN THE CITY COUNCIL CHAMBERS AT 6:00 PM

(I) CALL TO ORDER

(II)**OPEN FORUM**

APPOINTMENTS (III)

(1) Appointment with an Architectural Review Board representative to receive the Board's recommendations and comments for items on the agenda requiring architectural review.

(IV)CONSENT AGENDA

(2) Approval of Minutes for the May 28, 2020 Planning and Zoning Commission meeting.

(3) P2020-019 (DAVID GONZALES)

Discuss and consider a request by Robert Gunby of Royse City Business Ventures for the approval of a Replat for Lot 9, Block C, Remington Park, Phase 2 Addition being a 3.04-acre tract of land identified as Lots 1 & 2, Block C, Remington Park, Phase 2 Addition, Rockwall County, Texas, situated within the Extraterritorial Jurisdiction (ETJ) of the City of Rockwall, addressed as 3958 & 3966 Ruger Drive, and take any action necessary.

(4) P2020-020 (DAVID GONZALES)

Discuss and consider a request by Clint Vincent of Bloomfield Homes, LP for the approval of a Final Plat for Phase 1 of the Terracina Estates Subdivision consisting of 110 single-family lots on a 54.995-acre portion of a larger 81.49-acre tract of land identified as Tract 16 of the J. A. Ramsay Survey, Abstract No. 186, City of Rockwall, Rockwall County, Texas, Planned Development District 82 (PD-82) for Single-Family 10 (SF-10) District land uses, situated on the west side of Rochelle Road south of SH-276, and take any action necessary.

(V) PUBLIC HEARING ITEMS

(5) Z2020-018 (RYAN MILLER)

Hold a public hearing to discuss and consider a request by Rex and Beverly Fithian for the approval of a Specific Use Permit (SUP) for Residential Infill in an Established Subdivision for the purpose of constructing a single-family home on a 3.03-acre parcel of land identified as Lot 1, Block A, Hodgdon Addition, City of Rockwall, Rockwall County, Texas, zoned Single-Family Estate 1.5 (SFE-1.5) District, addressed as 1055 Dalton Road, and take any action necessary.

(6) Z2020-019 (RYAN MILLER)

Hold a public hearing to discuss and consider a request by J. W. Jones for the approval of a Specific Use Permit (SUP) for Residential Infill in an Established Subdivision for the purpose of constructing a single-family home on a 0.33-acre parcel of land identified as a portion of Lot 1050 and all of Lot 1051, Rockwall Lake Estates #2 Addition, City of Rockwall, Rockwall County, Texas, zoned Planned Development District 75 (PD-75) for Single-Family 7 (SF-7) District land uses, addressed as 247 Chris Drive, and take any action necessary.

(7) Z2020-020 (RYAN MILLER)

Hold a public hearing to discuss and consider a request by Brian Bader on behalf of Victoria Kaprantzas for the approval of a Specific Use Permit (SUP) for Secondary Living Unit/Guest Quarters/Accessory Dwelling Unit and Carport on a 0.81-acre tract of land identified as Tract 27 of the D. Atkins Survey, Abstract No. 1, City of Rockwall, Rockwall County, Texas, zoned Single-Family 10 (SF-10) District, situated within the Scenic Overlay (SOV) District, addressed as 1308 Ridge Road, and take any action necessary.

(8) Z2020-021 (DAVID GONZALES)

Hold a public hearing to discuss and consider a request by Donald and Cathy Wallace for the approval of a Zoning Change from an Agricultural (AG) District to a Single-Family Estate 2.0 (SFE-2.0) District for a four (4) acre tract of land identified as a portion of Tract 44-01 of the W. W. Ford Survey, Abstract No. 80, City of Rockwall, Rockwall County, Texas, zoned Agricultural (AG) District, generally located northeast of the intersection of H. Wallace Lane and Horizon Road [FM-3097], and take any action necessary.

(9) Z2020-022 (RYAN MILLER)

Hold a public hearing to discuss and consider a request by Brad Johnson for the approval of a <u>Specific Use Permit (SUP)</u> for Detached Garage that exceeds the maximum square footage on a 0.666-acre parcel of land identified as Block 38 of the B. F. Boydston Addition, City of Rockwall, Rockwall County, Texas, zoned Single-Family 7 (SF-7) District, addressed as 803 Kernodle Street, and take any action necessary.

(VI) ACTION ITEMS

(10) P2020-021 (DAVID GONZALES)

Discuss and consider a request by Angel Hernandez for the approval of a <u>Preliminary Plat</u> for Lots 1-5, Block A, Hernandez Addition being a ten (10) acre tract of land identified as Tract 8-05 of the J. Merriman Survey, Abstract No. 155, Rockwall County, Texas, situated within the Extraterritorial Jurisdiction (ETJ) of the City of Rockwall, addressed as 3533 Backland Road, and take any action necessary.

(11) SP2020-005 (DAVID GONZALES)

Discuss and consider a request by Clay Cristy of ClayMoore Engineering on behalf of Grey Stogner of Metroplex Acquisition Fund, LP for the approval of a <u>Site Plan</u> for a daycare center on an eight (8) acre tract of land being identified as a portion of Lot 8, Block A, Stone Creek Retail Addition, City of Rockwall, Rockwall County, Texas, zoned Planned Development District 70 (PD-70) for General Retail (GR) District land uses, situated within the Scenic Overlay (SOV) District, generally located north of the intersection of Stone Creek Drive and Miramar Drive, and take any action necessary.

(12) SP2020-009 (RYAN MILLER)

Discuss and consider a request by Mallory Laremore on behalf of Corby Bell and Mandy Norman for the approval of a <u>Site Plan</u> for an office building on a 0.330-acre tract of land identified as Tract 23 of the B. J. T. Lewis Survey, Abstract No. 255, City of Rockwall, Rockwall County, Texas, zoned Planned Development District 53 (PD-53) for Residential-Office (RO) District land uses, situated within the Scenic Overlay (SOV) District, addressed 1006 Ridge Road, and take any action necessary.

(VII) DISCUSSION ITEMS

- (13) Director's Report of post City Council meeting outcomes for development cases (RYAN MILLER).
 - Z2020-011: SUP for an Accessory Building at 323 Julian Drive (APPROVED; 2ND READING)

(VIII) ADJOURNMENT

The City of Rockwall Planning and Zoning Commission reserves the right to adjourn into executive session at any time to discuss any matters listed on the agenda above, as authorized by Texas Local Government Code §55.071 (Consultation with City Attorney) or any other exception allowed under Chapter 551 of the Texas Local Government Code.

This facility is wheelchair accessible and accessible parking spaces are available. Request for accommodations or interpretive services must be made 48 hours prior to this meeting. Please contact the City Secretary's Office at (972) 772-6406 for further information.

I, Angelica Gamez, Planning and Zoning Coordinator for the City of Rockwall, Texas, do hereby certify that this Agenda was posted at City Hall, in a place readily accessible to the general public at all times, on <u>June 5, 2020</u> at 5:00 PM, and remained so posted for at least 72 continuous hours preceding the scheduled time of said meeting.

PLANNING AND ZONING COMMISSION WORK SESSION MEETING CITY HALL, 385 SOUTH GOLIAD, ROCKWALL, TEXAS <u>MAY 26, 2020</u> IN THE CITY COUNCIL CHAMBERS AT 6:00 PM

IN LIEU OF ATTENDING IN PERSON AND IN AN EFFORT TO COMPLY WITH CDC RECOMMENDATIONS REGARDING SOCIAL DISTANCING, SPECIAL NOTES PERTAINING TO "REMOTELY" OR "VIRTUALLY" PARTICIPATING IN TONIGHT'S PLANNING AND ZONING COMMISSION WORK SESSION MEETING ARE AS FOLLOWS:

SUBMIT COMMENTS VIA EMAIL

Citizens are encouraged to submit public forum comments at least 30 minutes in advance of the meeting by emailing them to <u>Planning@Rockwall.com</u>. Please include your name and address when submitting comments. Also, please be concise and limit your comments so that it may be read within three (3) minutes.

13 CITIZENS WATCHING THE MEETING

The public may watch the meeting live online by visiting the following link: http://www.rockwall.com/meetings/video.asp

NOTE: Please do not try to watch the meeting live and participate via ZOOM at the same time. There is a timing difference between the two streams. If you feel you need to watch live and also participate (as an applicant <u>only</u>) in the meeting via ZOOM, please mute the live stream audio (as it is delayed compared to ZOOM).

APPLICANTS PARTICIPATING IN THE MEETING

Applicants that wish to participate in the meeting virtually by joining with ZOOM, either via a computer, mobile device, and or telephone should follow the following instructions:

- (1) Register in advance to participate in the Planning and Zoning Commission Work Session meeting at this link: https://us02web.zoom.us/webinar/register/WN_noSbluIHTjehUNVEHNqY4g
- (2) After registering, you will receive a confirmation email containing information about joining the meeting. Alternatively, you can join via telephone at:

US: (301) 715-8592 or (312) 626-6799 Webinar ID: 334-916-504

NOTE: Press *9 to request to speak or to cancel your request. You will be acknowledged to provide comments during the meeting.

SPECIAL NOTES: Only the two-way 'audio' feature of ZOOM will be utilized during the meeting. No ZOOM video will be used. If you are watching remotely via the live stream, please note there is a seven (7) second delay, whereas, ZOOM is in real time.

I. CALL TO ORDER

Vice-Chairman Jerry Welch called the meeting to order at 6:10 PM. The Commissioners present at the meeting were John Womble, Sedric Thomas, and Mark Moeller. Chairman Eric Chodun, Commissioners Tracey Logan and Annie Fishman were present via ZOOM. Staff members present were Planning and Zoning Director Ryan Miller, Planning and Zoning Manager David Gonzales, Planning and Zoning Coordinator Angelica Gamez and City Engineer Amy Williams. Absent from the meeting were Civil Engineers Sarah Johnston and Jeremy White.

II. OPEN FORUM

Vice-Chairman Welch explained how open forum is conducted and asked if anyone wished to speak to come forward at this time. There being no one coming forward, Vice-Chairman Welch closed the open forum.

III. APPOINTMENTS

1. Appointment with the Planning and Zoning Director to receive the Architectural Review Board's recommendations and comments for items on the agenda requiring architectural review.

Planning and Zoning Director Ryan Miller gave a brief summary of the recommendations provided by the Architectural Review Board.

IV. CONSENT AGENDA

2. Approval of Minutes for the May 12, 2020 Planning and Zoning Commission meeting.

Commissioner Mark Moeller made a motion to approve the consent agenda. Commissioner Thomas seconded the motion which passed by a vote of 7-0.

V. ACTION ITEMS

3. MIS2020-007 (RYAN MILLER)

Discuss and consider a request by Diane Mullenix for the approval of a <u>Special Exception</u> to the fence standards for an existing single-family home on a 0.0810-acre parcel of land identified as Lot 8, Block F, Chandlers Landing, Phase 17 Addition, City of Rockwall, Rockwall County, Texas, zoned Planned Development 8 (PD-8) for Single-Family 10 (SF-10) District land uses, addressed as 5541 Canada Court, and take any action necessary.

Planning and Zoning Director Ryan Miller provided a brief summary in regards to the request. The applicant is requesting a special exception for the purpose of permitting a fence that was already built. The applicant is requesting this for a townhome and the townhome that is currently on the property is 1,534 square feet and was built in 1987. Originally, the applicant was looking to rehab a 44 foot section of their fence and received approval by their homeowners association. However, the applicant was unaware that they needed a permit from the City in order to build/replace anything over 25 linear feet or anything over five (5) posts. Upon realizing that she needed a permit, the applicant did submit an application but the material she used was pine. According to the Unified Development Code, the approved material is cedar and it should be about an inch and a half thick. She applied for a special exception and it allows the Planning and Zoning Commission to look at alternatives on a case by case basis and approve alternative materials then what the fencing ordinance allows. The approval of any exception is a discretionary decision to the Planning and Zoning Commission. Mr. Miller then advised Staff that the applicant and Staff were present to answer questions.

Vice-Chairman Welch had a question in regards to the Commission only being able to make a decision on the fence material and not on the lattice work that sits on top of the fence. Planning and Zoning Director Ryan Miller explained that the lattice work is comparable to others in the area. He also added that the structure of it does meet the code as opposed to the material.

Vice-Chairman Welch asked if the applicant was present.

Since the applicant was not present Vice-Chairman Welch asked brought the item back to the Commission for discussion or action.

Commissioner Thomas made a motion to approve item MIS2020-007 with staff recommendations. Commissioner Womble seconded that motion which passed by a vote of 7-0.

VI. DISCUSSION ITEMS

4. Z2020-018 (RYAN MILLER)

Hold a public hearing to discuss and consider a request by Rex and Beverly Fithian for the approval of a <u>Specific Use Permit (SUP)</u> for *Residential Infill in an Established Subdivision* for the purpose of constructing a single-family home on a 3.03-acre parcel of land identified as Lot 1, Block A, Hodgdon Addition, City of Rockwall, Rockwall County, Texas, zoned Single-Family Estate 1.5 (SFE-1.5) District, addressed as 1055 Dalton Road, and take any action necessary.

- Planning and Zoning Director Ryan Miller advised the Commission that the applicants were present and asked them to come
 down.
 - Rex Fithian 1055 Dalton Road
- **Rockwall, TX**

114The applicant came forward and provided a brief summary in regards to the request. He also wanted clarification as to the115description "Residential Infill in an Established Subdivision." Planning and Zoning Director Ryan Miller explained that the116term" Residential Infill" was adopted in September 1, 2019 and that ordinance requires any infill development in an117established subdivision, what the meaning of "subdivision" be required to obtain a Specific Use Permit (SUP). The ordinance118also requires any home within 500 feet of an established subdivision to be notified to ensure that the discretionary oversight

 is paid, and isn't adverse to the current aesthetics of those subdivisions. In this case, the applicant is adjacent to the neighborhood to the East and they share a common boundary so that is why the SUP was enforced. Mr. Miller explained to the board that this home faces Dalton Road, is on a larger estate lot, which means the applicant is building a larger estate home as shown in the exhibits in the PowerPoint. Another thing to point out is that the plans indicate a future guest house and accessory structure that will be built at the same time as the primary home. Planning and Zoning Director Ryan Miller explained that he had already spoken to the applicant and the accessory structure does meet all of the requirements but the applicant will have to submit another SUP for the guest house. With that being said, the request does meet all other zoning requirements.

Vice-Chairman Welch asked whether or not the applicant would have to pay dues to a Homeowners Association but Mr., Miller explained that the applicant does not live within the neighborhood so he wouldn't be responsible for that.

There being no further questions Vice-Chairman Welch indicated the case will return to the Commission for action at the next scheduled meeting on June 9, 2020.

5. **Z2020-019 (RYAN MILLER)**

Hold a public hearing to discuss and consider a request by J. W. Jones for the approval of a <u>Specific Use Permit (SUP)</u> for *Residential Infill in an Established Subdivision* for the purpose of constructing a single-family home on a 0.33-acre parcel of land identified as a portion of Lot 1050 and all of Lot 1051, Rockwall Lake Estates #2 Addition, City of Rockwall, Rockwall County, Texas, zoned Planned Development District 75 (PD-75) for Single-Family 7 (SF-7) District land uses, addressed as 247 Chris Drive, and take any action necessary.

The applicant came forward.

J.W. Jones 555 North 5th Street Suite 114 Garland, TX 75040

The applicant (JW Jones) came forward and provided a brief summary in regards to the request. He explained that the applicants are currently living in a mobile home on the lot but will remove it once the home is completed. He added that they had spoken to Building Inspections department and they were told that they did not need a Specific Use Permit until they submitted their plans so he recommended that a better process take place.

Chairman Chodun had a question in regards to the location of the mobile home but the applicant explained that the family will be living in it until the house is built. Planning and Zoning Director Ryan Miller clarified that the utilities will not be turned on in the house until the existing mobile home is removed.

Planning and Zoning Director Ryan Miller asked whether or not there was not going to be a garage on the house or if the carport was going to be left in place. Mr. Jones replied that there is not an existing carport in the area, only a small covered patio that's part of the existing mobile home.

There being no further questions Vice-Chairman Welch indicated the case will return to the Commission for action at the next scheduled meeting on June 9, 2020.

6. Z2020-020 (RYAN MILLER)

Hold a public hearing to discuss and consider a request by Brian Bader on behalf of Victoria Kaprantzas for the approval of a <u>Specific Use Permit (SUP)</u> for Secondary Living Unit/Guest Quarters/Accessory Dwelling Unit and Carport on a 0.81-acre tract of land identified as Tract 27 of the D. Atkins Survey, Abstract No. 1, City of Rockwall, Rockwall County, Texas, zoned Single-Family 10 (SF-10) District, situated within the Scenic Overlay (SOV) District, addressed as 1308 Ridge Road, and take any action necessary.

- 172 The applicant came forward.
- 174
 Brian Bader/Victoria Kaprantzas

 175
 20603 CR 31

 176
 Quinlan, TX 75474

 177
 177

178The applicant came forward and provided a brief summary in regards to the request. He explained that the adjacent property179of the house was built in 1983 and the original house was built in the late 1960s. Both of these will be completely renovated.180The plan for this new living area is for the daughter of Victoria Kaprantzas to move in. He added that Carroll Architects will181be drawing up the plans for the renovation.182

Planning and Zoning Director Ryan Miller added that the reason this project was going before the Commission was that the applicant indicated that the home was built in 1978 and it was 1,800 square feet. The Planning and Zoning Department allows accessory dwelling units to be up to 30% of the main structure, which in this case, the main structure is 3,276 square feet. Additionally, they are adding a carport exceeding the maximum size allowed which is 500 square feet. The carport is also supposed to be integrated to the primary structure and not the accessory structure as shown in this case. In order to begin construction, the family would have to demolish the existing garage and demolition was started without a permit. The applicant did have one taken out by the time the meeting had begun making the property in compliance.

Commissioner Logan asked if it were two different properties instead of one. Mr. Miller explained that the building footprint on this building was not changing because there is an older structure out on the property with a detached garage. In the ordinance located inside the Commissioner's packets, there was a condition put in place that reads that the property cannot be subdivided in a manner that would make these two properties separate.

Mr. Miller then asked if the applicant could provide the Commission with any elevations as to how the carport was going to be arranged.

There being no further questions Vice-Chairman Welch indicated the case will return to the Commission for action at the next scheduled meeting on June 9, 2020.

7. Z2020-021 (DAVID GONZALES)

Hold a public hearing to discuss and consider a request by Donald and Cathy Wallace for the approval of a <u>Zoning Change</u> from an Agricultural (AG) District to a Single-Family Estate 2.0 (SFE-2.0) District for a four (4) acre tract of land identified as a portion of Tract 44-01 of the W. W. Ford Survey, Abstract No. 123, City of Rockwall, Rockwall County, Texas, zoned Agricultural (AG) District, generally located northeast of the intersection of H. Wallace Lane and Horizon Road [*FM-3097*], and take any action necessary.

The applicants came forward.

Cathy Wallace 330 H. Wallace Lane Rockwall, TX 75032

Amie Wallace 2305 Falls View Rockwall, TX 75087

The applicant came forward and provided a brief summary in regards to the request. Planning and Zoning Manager David Gonzales added that the applicants will be returning to request to rezone the property to Single-Family Estate 2.0 (SFE-2.0) lots.

There being no further questions Vice-Chairman Welch indicated the case will return to the Commission for action at the next scheduled meeting on June 9, 2020.

8. Z2020-022 (RYAN MILLER)

Hold a public hearing to discuss and consider a request by Brad Johnson for the approval of a <u>Specific Use Permit (SUP)</u> for Detached Garage that exceeds the maximum square footage on a 0.666-acre parcel of land identified as Block 38 of the B. F. Boydston Addition, City of Rockwall, Rockwall County, Texas, zoned Single-Family 7 (SF-7) District, addressed as 803 Kernodle Street, and take any action necessary.

The applicant came forward.

233	Brad Johnson
234	803 Kernodle Street
235	Rockwall, TX 75087
236	

The applicant came forward and provided a brief summary in regards to the request. The applicant would like to build a three car detached garage with a concrete drive which can happen by extending the driveway he has now.

Chairman Chodun asked how tall the garage would be and the applicant replied that it would be 13 feet 6 inches. The pitch will be slightly lower than the primary residence. The applicant explained that the lot slopes on the west making the garage seem almost 2 feet lower than the primary home. He also added that he's putting in a 25 foot wide sliding gate across the driveway coming off of the main house.

Commissioner Moeller asked if the existing shed would be removed after the fact but the applicant explained that it was already gone. The only other structure with the house would be the detached garage.

Commissioner Logan asked what kind of material would be used for the building. The applicant replied that it would be a metal building.

Planning and Zoning Director Ryan Miller asked that the structure does meet all the area and zoning requirements with the exception of the size. According to the Unified Development Code, the accessory structure should be architecturally compatible with the primary structure. In this case, that will be a discretionary decision throughout the SUP process. If approved, the lot backs up to a street and we require the same front yard setbacks to any area where it lies adjacent to the street. Mr. Miller pointed out that there are other houses in the area that have accessory structures that were acquired before the Unified Development Code came into place. Also, if approved, the applicant would have to follow up with an application to the Board of Adjustments to allow the encroachment into the 20 feet. Mr. Miller explained that the way the property slopes back towards the north side makes it almost impossible for the applicant to meet the 20 foot setback and still provide the detached garage next to the driveway.

The applicant, Mr. Johnson, wanted further clarification in regards to the size variance.

Commissioner Logan asked if the neighbors would be asked for their opinion and Mr. Miller replied that notices had been sent out to all homeowners and occupants within 500 feet.

The applicant added that there are several houses with a detached garage but unsure of how many are metal buildings.

There being no further questions Vice-Chairman Welch indicated the case will return to the Commission for action at the next scheduled meeting on June 9, 2020.

9. P2020-019 (DAVID GONZALES)

Discuss and consider a request by Robert Gunby of Royse City Business Ventures for the approval of a <u>Replat</u> for Lot 9, Block C, Remington Park, Phase 2 Addition being a 3.04-acre tract of land identified as Lots 1 & 2, Block C, Remington Park, Phase 2 Addition, Rockwall County, Texas, situated within the Extraterritorial Jurisdiction (ETJ) of the City of Rockwall, addressed as 3958 & 3966 Ruger Drive, and take any action necessary.

The applicant came forward.

Luis De La Fuente 8235 Douglas Ave. Suite 350 Dallas, TX 75225

The applicant came forward and provided a brief summary in regards to this request. He advised that they would like to add another building that will be approximately 28,000 square feet. In order to do that, the building would be crossing property lines. Essentially, they would like to joint he lots in order to have the building there.

Chairman Chodun asked what was located in the area surrounding the lot due to it looking vacant on the maps. Planning and Zoning Director Ryan Miller answered that there are mostly industrial buildings on those properties. He added that any engineering work needed to be done should go through the City of Rockwall's Engineering department.

There being no further questions Vice-Chairman Welch indicated the case will return to the Commission for action at the next scheduled meeting on June 9, 2020.

10. P2020-020 (DAVID GONZALES)

Discuss and consider a request by Clint Vincent of Bloomfield Homes, LP for the approval of a *Final Plat* for Phase 1 of the Terracina Estates Subdivision consisting of 110 single-family lots on a 54.995-acre portion of a larger 81.49-acre tract of land identified as

Tract 16 of the J. A. Ramsay Survey, Abstract No. 186, City of Rockwall, Rockwall County, Texas, Planned Development District 82 (PD-82) for Single-Family 10 (SF-10) District land uses, situated on the west side of Rochelle Road south of SH-276, and take any action necessary.

Planning and Zoning Manager David Gonzales advised the Commission that the applicants were present online via ZOOM but failed to make a connection.

Planning and Zoning Director Ryan Miller explained to the Commission that the only reason why the case is coming before them is because the case is also going to be presented to the Parks Board. The case would have to meet all of the technical requirements of the Planned Development.

There being no further questions Vice-Chairman Welch indicated the case will return to the Commission for action at the next scheduled meeting on June 9, 2020.

11. P2020-021 (DAVID GONZALES)

Discuss and consider a request by Angel Hernandez for the approval of a <u>Preliminary Plat</u> for Lots 1-5, Block A, Hernandez Addition being a ten (10) acre tract of land identified as Tract 8-05 of the J. Merriman Survey, Abstract No. 155, Rockwall County, Texas, situated within the Extraterritorial Jurisdiction (ETJ) of the City of Rockwall, addressed as 3533 Backland Road, and take any action necessary.

The applicant came forward.

Angel Hernandez 593 Sun Valley Drive Rovse City, TX 75189

The applicant came forward and provided a brief summary in regards to the request. His father bought 10 acres in hopes of dividing it and having his children live there. He added that there was a metal building and a mobile home on the property which they want to be placed on separate lots if the request is granted. He explained that during moratorium he received approval by the county to purchase and deliver his mobile home on what would be the third lot. After conversation with Rockwall County, he was informed that he would have to subdivide the property. He cleared up a comment in regards to them wanting to sell the last two lots of the land and stated that that was not true. He asked whether or not he did have to subdivide the property and also whether or not he had to add the \$200,000- \$300,000 concrete road that was requested in order for them to live there.

Planning and Zoning Manager David Gonzales explained that this was a preliminary plat that was turned in with the purpose of subdividing the land which is why the applicant is being asked to. Also, if he's looking to go that route then he would need to follow the guidelines for City of Rockwall's Interlocal agreement.

Planning and Zoning Director Ryan Miller asked the applicant if Rockwall County was asking the applicant to subdivide because he was looking to get a septic permit. The applicant replied that he was correct. Mr. Miller added that the applicant cannot subdivide the property in four (4) lots in the manner he presented because he does not have access. Even if the applicant does put in a cross access easement, the Interlocal agreement requires that there be a public roadway to connect those properties. Mr. Miller explained that the plat does not meet technical requirements at the moment and, by law, they would have to deny it unless the applicant reconfigures the plat. The applicant is having to subdivide the property because anytime that you want to divide lots smaller than ten (10) acres you have to go through a zoning process to ensure that a lot is not created without access.

The applicant asked if he built the required roadway then would he be within requirements of subdividing the property in the form presented. Mr. Miller replies that he would be within requirements because then all properties n that lot would have access. The applicant asked if the road could be gravel but they replied that it has to be concrete.

City Engineer Amy Williams asked if the applicant of he only had one (1) existing water tie in on the property. The applicant replied that right now there are two (2) water meters from Blackland Water Supply and a third one was to be put in for his home coming in July. Mrs. Williams replied that Blackland Water Supply is not allowed to put another meter in off their line. She explains that the City of Rockwall supplies them water and they are over their allotted number of meters. The will not be able to issue another meter until there is an agreement worked out with the City of Rockwall.

Planning and Zoning Director Ryan Miller added that the Planning and Zoning commission is not able to permit the applicant's home but only to act as the approving body to the preliminary and final plats. These have technical criteria which the applicant needs to meet. One of the criteria is that utilities be provided to that property but the water provider cannot provide anybody else water until they work out a new contract with the City of Rockwall. In order to plat the property, the applicant must put in the roadway and provide the Commission with a will=serve letter from Blackland Water Supply stating that they can serve him.

There being no further questions Vice-Chairman Welch indicated the case will return to the Commission for action at the next scheduled meeting on June 9, 2020.

12. SP2020-005 (DAVID GONZALES)

Discuss and consider a request by Clay Cristy of ClayMoore Engineering on behalf of Grey Stogner of Metroplex Acquisition Fund, LP for the approval of a <u>Site Plan</u> for a daycare center on an eight (8) acre tract of land being identified as a portion of Lot 8, Block A, Stone Creek Retail Addition, City of Rockwall, Rockwall County, Texas, zoned Planned Development District 70 (PD-70) for General Retail (GR) District land uses, situated within the Scenic Overlay (SOV) District, generally located north of the intersection of Stone Creek Drive and Miramar Drive, and take any action necessary.

The applicant came forward.

Clay Cristy 1903 Central Drive Bedford, TX 76021

 The applicant came forward and provided a brief summary in regards to the request. He added that it would be a standard Primrose School that would have infant sized children all the way up to grade school. Average pick up times would be drop off at 6:00 AM and pick up by 6:00 PM. The daycare center would have backyard playground equipment that requires to meet the state's requirements and he has discussed with Staff some requirements that would need to be followed in order to make it. Mr. Cristy then advised the Commission that he was available for questions.

Chairman Chodun asked if the case had gone through Architectural Review Board.

Clay Cristy added that ARB had reviewed the building and the material and were not fond of the cultured stone which is the standard for Primrose's material selection. He added that he will be going back with the architects to see about a more natural stone as opposed to the cultured stone and present it next time.

There being no further questions Vice-Chairman Welch indicated the case will return to the Commission for action at the next scheduled meeting on June 9, 2020.

13. SP2020-009 (RYAN MILLER)

Discuss and consider a request by Mallory Laremore on behalf of Corby Bell and Mandy Norman for the approval of a <u>Site Plan</u> for an office building on a 0.330-acre tract of land identified as Tract 23 of the B. J. T. Lewis Survey, Abstract No. 255, City of Rockwall, Rockwall County, Texas, zoned Planned Development District 53 (PD-53) for Residential-Office (RO) District land uses, situated within the Scenic Overlay (SOV) District, addressed 1006 Ridge Road, and take any action necessary.

Planning and Zoning Director Ryan Miller provided a brief summary in regards to the request. The applicant is requesting to convert the existing home into a residential office building which is allowed in the Residential Office District. This case came as a referral from Code Enforcement due to the applicant starting to operate in the building before anything was done to the structure including not acquiring a Certificate of Occupancy. The applicant was told they were not allowed to operate until they go through this process so they engaged an engineer and provided plans. There were some recommendations made including rearranging some of the parking areas and they indicated they were going to comply with that. There were also several landscaping requirements that were associated with this property. Specifically, there were the Overlay District requirements along Ridge Road, tree requirements along Summit, and the required increased screening when there is a residential and non-residential property next to each other. We allow them to decrease that in a Residential Office District by putting in a wood fence for maintaining the residential look. The resident to the North went through a process with the Planning and Zoning Department and they planted crape myrtles along their fence- we are asking that the applicant continue following this same trend. Everything else falls within compliance since nothing is being removed or added to the exterior of the building and the use for the office would be for a title company. Mr. Miller advised the Commission that he was available to answer any questions.

There being no further questions Vice-Chairman Welch indicated the case will return to the Commission for action at the next scheduled meeting on June 9, 2020.

14. Director's Report of post City Council meeting outcomes for development cases (RYAN MILLER).

420		
421		 Z2020-011: SUP for an Accessory Building at 323 Julian Drive (APPROVED; 1st READING)
422		• Z2020-016: SUP for a Secondary Living Unit/Guest Quarters and Carport at 844 Zion Hill Circle (APPROVED; 1st
423		READING)(tabled to June 30 th meeting)
424		
425 426		Planning and Zoning Director Ryan Miller provided a brief update about the outcome of the above referenced cases at the City Council meeting.
427		
428 429	VII.	ADJOURNMENT
430 431		Vice-Chairman Welch adjourned the meeting at 7:10 p.m.
432		PASSED AND APPROVED BY THE PLANNING & ZONING COMMISSION OF THE CITY OF ROCKWALL, Texas, this
433		day of, 2020.
434		
435		
436		Jerry Welch, Vice-Chairman
437		
438		Attest:
439		
440		Angeline Camez, Blanning and Zaning Coordinator
441 442		Angelica Gamez, Planning and Zoning Coordinator



CITY OF ROCKWALL

PLANNING AND ZONING COMMISSION CASE MEMO

PLANNING AND ZONING DEPARTMENT 385 S. GOLIAD STREET • ROCKWALL, TX 75087 PHONE: (972) 771-7745 • EMAIL: PLANNING@ROCKWALL.COM

TO:	Planning and Zoning Commission
DATE:	June 9, 2020
APPLICANT:	Robert Gunby; Royse City Business Ventures
CASE NUMBER:	P2020-019; Lot 9, Block C, Remington Park, Phase 2 Addition (ETJ)

SUMMARY

Discuss and consider a request by Robert Gunby of Royse City Business Ventures for the approval of a <u>Replat</u> for Lot 9, Block C, Remington Park, Phase 2 Addition being a 3.04-acre tract of land identified as Lots 1 & 2, Block C, Remington Park, Phase 2 Addition, Rockwall County, Texas, situated within the Extraterritorial Jurisdiction (ETJ) of the City of Rockwall, addressed as 3958 & 3966 Ruger Drive, and take any action necessary

PLAT INFORMATION

- ☑ The applicant is requesting to replat a 3.04-acre tract of land identified as Lots 1 & 2, Block C, Remington Park, Phase 2 Addition by removing a lot line and combining the two lots to create *Lot 9, Block C, Remington Park, Phase 2 Addition* for the purpose of constructing an additional building and providing the necessary easements for the development of the site. The subject property is addressed as 3958 & 3966 Ruger Drive, Rockwall County, Texas, and situated within the Extraterritorial Jurisdiction (ETJ) of the City of Rockwall.
- ☑ The purpose of the replat is to provide sufficient information to evaluate and review the general design of the development ensuring compliance with Chapter 38, *Subdivisions*, of the City's Municipal Code of Ordinances, the City's *Standards of Design and Construction Manual*, and *Exhibit 'A'*, *Subdivision Regulations for Review of Plats in the Extraterritorial Jurisdiction (ETJ) of the City of Rockwall*, of the *Interim Interlocal Agreement* between Rockwall County and the City of Rockwall. The proposed replat does meet the intent and stated purpose for development of the site.
- ☑ The surveyor has completed the majority of the technical revisions requested by staff, and this plat -- *conforming to the requirements for plats as stipulated by the Chapter 38, Subdivisions, of the Municipal Code of Ordinances and Exhibit 'A' of the Interim Interlocal Cooperation Agreement between Rockwall County and the City of Rockwall-- is recommended for conditional approval pending the completion of final technical modifications and submittal requirements.*
- ☑ Conditional approval of this plat by the City Council shall constitute approval subject to the conditions stipulated in the *Conditions of Approval* section below.
- ☑ With the exception of the items listed in the *Conditions of Approval* section of this case memo, this plat is in substantial compliance with the requirements of Chapter 38, *Subdivisions*, of the Municipal Code of Ordinances and *Exhibit 'A*' of the *Interim Interlocal Cooperation Agreement between Rockwall County and the City of Rockwall.*

CONDITIONS OF APPROVAL

If the Planning and Zoning Commission chooses to recommend approval of the replat for *Lot 9, Block C, Remington Park, Phase 2 Addition*, staff would propose the following conditions of approval:

(1) All technical comments from City Staff (*i.e. Engineering, Planning and Fire Department*) and Rockwall County shall be addressed prior to filing of the plat with Rockwall County; and,

- (2) The applicant shall have the city approved plat mylar signed by the Rockwall County Judge prior to staff accepting the plat for filing purposes; and,
- (3) Any construction resulting from the approval of this plat shall conform to the requirements set forth by the Unified Development Code (UDC), the International Building Code (IBC), the Rockwall Municipal Code of Ordinances, city adopted engineering and fire codes and with all other applicable regulatory requirements administered and/or enforced by the state and federal government.

~ ~					
	DEVELOPMENT APPLICAT City of Rockwall Planning and Zoning Department 385 S. Goliad Street Rockwall, Texas 75087	NOTE: THE APPLICATION	SE NO. P 2020 - 019 IS NOT CONSIDERED ACCEPTED BY TH S DIRECTOR AND CITY ENGINEER HAV		
Please check the ap	propriate box below to indicate the type of develop	oment req	uest [SELECT ONLY ON	E BOX]:	
 [] Preliminary Pla [] Final Plat (\$300) [] Amending or N [] Plat Reinstater Site Plan Application [] Site Plan (\$250) 	100.00 + \$15.00 Acre) ¹ at (\$200.00 + \$15.00 Acre) ¹ 0.00 + \$20.00 Acre) ¹ 0 + \$20.00 Acre) ¹ 0 + \$20.00 Acre) ¹ Ainor Plat (\$150.00) ment Request (\$100.00)	[] Zon [] Sper [] PD I Other A [] Tree [] Vari Notes: 1: In dete		+ \$15.00 Acre) 1	
PROPERTY INFO	RMATION [PLEASE PRINT]				
Address	3958 RUGER DRIVE				
Subdivision	REMINGTON PARK PHASE TO	wo	Lot	1/2 Block C	
General Location	ROYSE CITY				
	LAN AND PLATTING INFORMATION [PLEASE	PRINT			
Current Zoning		Currer	it Use		
Proposed Zoning		Propose	d Use		
	3.04 Lots [Current]	2		[Proposed]	
	PLATS: By checking this box you acknowledge that due to the the to address any of staff's comments by the date provided on t				proval
OWNER/APPLIC	ANT/AGENT INFORMATION [PLEASE PRINT/CHI	ECK THE PRI	MARY CONTACT/ORIGINAL	SIGNATURES ARE REQUIRED	
[] Owner	ROYSE CITY BUSINESS VENTURES	[] Appl	icant SAME	MAY 15	2020
	Robert Gunby	Contact Pe	erson	MATIJ	2020
Address	8235 Doug LAS AVE	Ad	dress		
	SUITE 350				
	Fining, IN ISEES	City, State	& Zip		
	214 - 4445 - 4305	Р	hone		
E-Mail	RhookERE RtgCAPITOL, COM	E	-Mail		
Before me, the undersig	CATION [REQUIRED] med authority, on this day personally appeared	C 60	[Owner] the und	lersigned, who stated the informati	
cover the cost of this ap, that the City of Rockwa permitted to reproduce information."	m the owner for the purpose of this application; all information plication, has been paid to the City of Rockwall on this the II (i.e. "City") is authorized and permitted to provide informati any copyrighted information submitted in conjunction with this ad seal of office on this the day of Owner's Signature Roan C. Haun	on containe	d within this application to	120 . By signing this application, if the public. The City is also authorized	ed and
Notary Public in a	and for the State of Texas		My Com	mission Expires	
DEVELOPME				221 773 7748 - (8] (833) 771 7727	





City of Rockwall

Planning & Zoning Department 385 S. Goliad Street Rockwall, Texas 75032 (P): (972) 771-7745 (W): www.rockwall.com The City of Rockwall GIS maps are continually under development and therefore subject to change without notice. While we endeavor to provide timely and accurate information, we make no guarantees. The City of Rockwall makes no warranty, express or implied, including warranties of merchantability and fitness for a particular purpose. Use of the information is the sole responsibility of the user.



City of Rockwall



Project Plan Review History

			Revisio	on 1 Comme	nts Higi	nlighted	Applied	5/15/2020	AG
Project Name L Type A Subtype R	P2020-019 Lots 1&2, Block C, Remingto PLAT REPLAT P&Z HEARING	on Park Phase	Owne Appli		T GUNBY		Approved Closed Expired Status	5/21/2020	DG
Site Address		City, State Zi	р						
3958 RUGER DRIVE		Royse City,	TX 75189				Zoning		
Subdivision		Tract		Block	Lot No	o Parcel No	General Pla	an	
	es Contact Russell McDowell	Sent 5/15/2020	Due 5/22/2020	Received 5/19/2020	Elapsed 4	Status APPROVED	Remarks		
BUILDING ENGINEERING	Russell McDowell Sarah Johnston		5/22/2020		4		Remarks See note		
BUILDING ENGINEERING (5/20/2020 8:31	Russell McDowell Sarah Johnston	5/15/2020 5/15/2020	5/22/2020 5/22/2020	5/19/2020 5/20/2020	4	APPROVED APPROVED	See note	ction.	
	Russell McDowell Sarah Johnston AM SJ)	5/15/2020 5/15/2020 be through en	5/22/2020 5/22/2020	5/19/2020 5/20/2020 eview and must r	4 5 meet the I	APPROVED APPROVED	See note	ction.	
BUILDING ENGINEERING (5/20/2020 8:31 - Any improveme	Russell McDowell Sarah Johnston AM SJ) ents to the site will need to	5/15/2020 5/15/2020 be through en	5/22/2020 5/22/2020 ngineering re 5/22/2020	5/19/2020 5/20/2020 eview and must r	4 5 meet the I	APPROVED APPROVED Engineering Standards o	See note	ction.	

Type of Review	/ Notes	Contact
----------------	---------	---------

Sent

Due

P2020-019; Replat for Lot 9, Block C, Remington Park Phase II- ETJ

Please address the following comments (M= Mandatory Comments; I = Informational Comments)

1.1 This is a request for the approval of a replat for Lot9, Block C, Remington Park, Phase 2 Addition being a 3.04-acre tract of land identified as Lots 1 & 2, Block C, Remington Park, Phase 2 Addition, Rockwall County, Texas, situated within the Extraterritorial Jurisdiction (ETJ) of the City of Rockwall, addressed as 3958 & 3966 Ruger Drive.

1.2 For questions or comments concerning this case please contact David Gonzales in the Planning Department at(972) 772-6488 or email dgonzales@rockwall.com.

M.3 For reference, include the case number (P2020-019) in the lower right-hand corner of all pages of all revised plan submittals (i.e. site plan and landscape plan).

1.4 This project is subject to all requirements stipulated by the Interim Interlocal Cooperation Agreement for Subdivision Regulation between Rockwall County and the City of Rockwall and is applicable to the subject property.

M.5 Please refer to the mark-ups on the Checklist for Plat Submittals provided by staff as found in the Interim Interlocal Cooperative Agreement for Subdivision Regulation document and make the following corrections and/or provide a statement for each of the following items

- a) Case number
- b) Engineering information
- c) Title Block
- d) Vicinity Map
- e) Lot and Block
- f) Building Setbacks
- g) Easements
- h) Right-of-Way and Centerline
- i) Corner Clips
- j) Adjacent Properties
- k) Dedication
- I) Standard Plat Wording
- m) Legal Description
- n) Storm Drainage Improvements
- o) Public Improvement Statement
- p) Plat Approval Signatures

M.6 Please provide two (2) large copies [18" X 24" FOLDED] and one PDF version for a subsequent/final review by staff.

1.7 Staff has identified the aforementioned items necessary to continue the submittal process Please make these revisions and corrections and return to staff assoon as practical, and provide any additional information that is requested

1.8 Please note that once the plat has been approved by the Planning and Zoning Commission and City Council, all staff comments are to be addressed and all revisions are to be approved (by staff) prior to the plat being submitted on mylar for filing.

1.9 The Planning and Zoning Work Session Meeting will be held on May 26, 2020.

I.10 The Planning and Zoning Regular Meeting will be held on June 9, 2020.

I.11 The City Council meeting for this case is scheduled to be held on June 15, 2020.

1.12 IN LIEU OF ATTENDING IN PERSON AND IN AN EFFORT TO COMPLY WITH CDC RECOMMENDATIONS REGARDING SOCIAL DISTANCINGSPECIAL NOTES

Туре	of	Review	/	Notes		Contact	
------	----	--------	---	-------	--	---------	--

Due

Received Elapsed Status

Remarks

PERTAINING TO "REMOTELY" OR "VIRTUALLY" PARTICIPATING IN THE PLANNING AND ZONING COMMISSION WORK SESSION MEETING WILL BE PROVIDED TO APPLICANTS PRIOR TO THE SCHEDULED MEETING. ALL MEETINGS WILL BE HELD IN THE CITY'S COUNCIL CHAMBERS AND BEGIN AT6:00 P.M. PLEASE CONTACT STAFF SHOULD YOU HAVE ANY QUESTIONS.

PLANNING	David Gonzales	6/4/2020	6/11/2020 6/4/2020	COMMENTS	See comments	
----------	----------------	----------	--------------------	----------	--------------	--

(6/4/2020 4:05 PM DG)

P2020-019; Revision 1 Replat for Lot 9, Block C, Remington Park Phase II - ETJ

Please address the following comments (M= Mandatory Comments; I = Informational Comments)

I.1 This is a request for the approval of a replat for Lot 9, Block C, Remington Park, Phase 2 Addition being a 3.04-acre tract of land identified as Lots 1 & 2, Block C, Remington Park, Phase 2 Addition, Rockwall County, Texas, situated within the Extraterritorial Jurisdiction (ETJ) of the City of Rockwall, addressed as 3958 & 3966 Ruger Drive.

1.2 For questions or comments concerning this case please contact David Gonzales in the Planning Department at (972) 772-6488 or email dgonzales@rockwall.com.

1.3 This project is subject to all requirements stipulated by the Interim Interlocal Cooperation Agreement for Subdivision Regulation between Rockwall County and the City of Rockwall and is applicable to the subject property.

M.4 Please refer to the mark-ups on the Checklist for Plat Submittals provided by staff as found in the Interim Interlocal Cooperative Agreement for Subdivision Regulation document and make the following corrections and/or provide a statement for each of the following items:

a) Dedication – Provide all language as indicated under Section 5, Certification and Dedication Language, (a) Owners Certification, of Exhibit 'A', Subdivision Regulations for Review of Plats in the ETJ, of the Interim Interlocal Agreement.

b) Standard Plat Wording - Provide all language as indicated under Section 5, Certification and Dedication Language, (a) Owners Certification, of Exhibit 'A', Subdivision Regulations for Review of Plats in the ETJ, of the Interim Interlocal Agreement.

c) Public Improvement Statement – Provide an appropriate statement indicating no construction will be permitted until all public improvements are accepted by the City and County as provided in this agreement.

M.5 Please provide one (1) large copy [18" X 24" FOLDED] and one PDF version for a subsequent/final review by staff.

1.6 Please note that once the plat has been approved by the Planning and Zoning Commission and City Council, all staff comments are to be addressed and all revisions are to be approved (by staff) prior to the plat being submitted on mylar for filing.

M.7 Once staff has approved the plat for filing, the mylar copies must be signed by the Rockwall County Judge prior to staff accepting the plat for filing purposes.

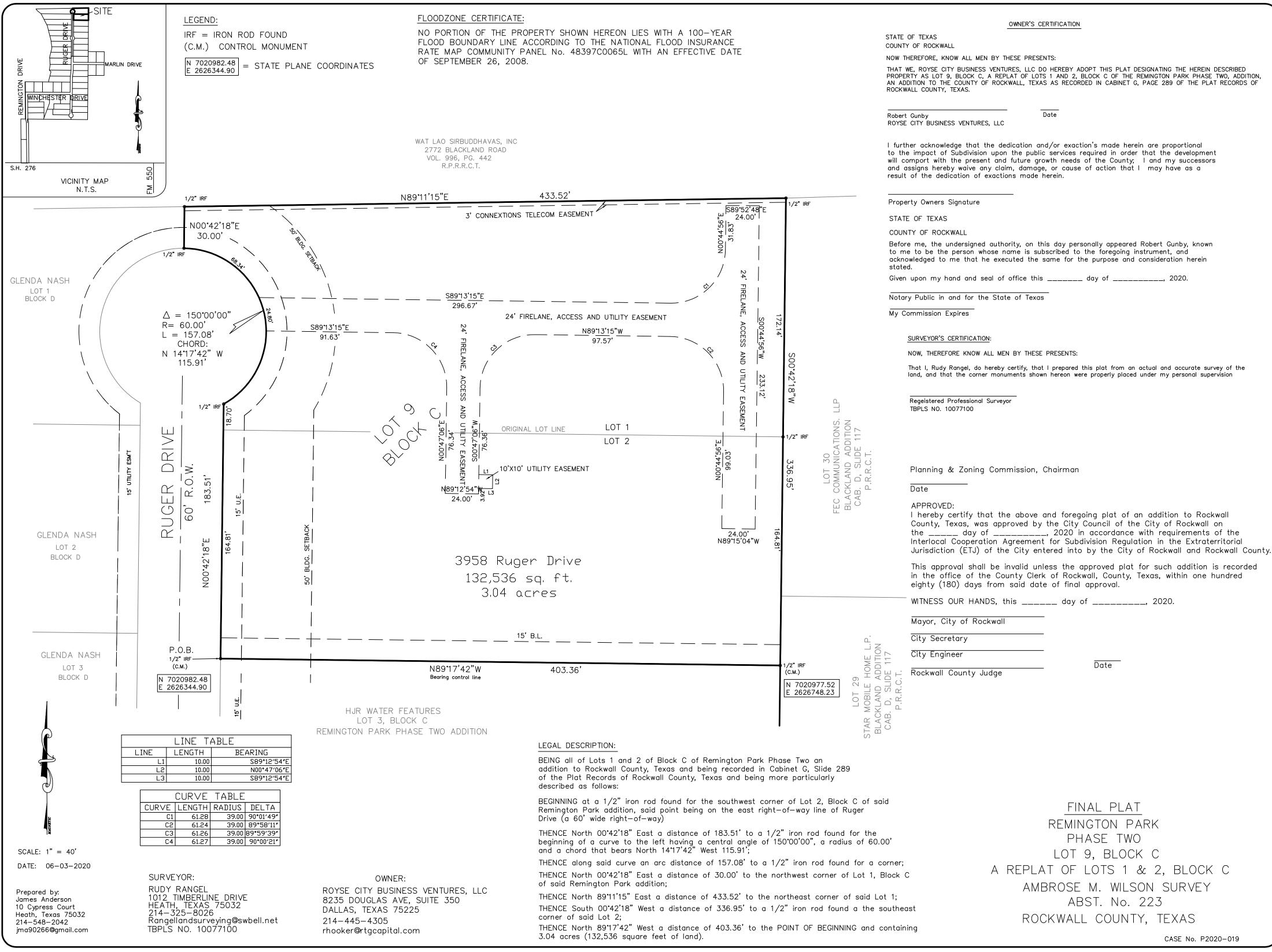
1.8 The Planning and Zoning Regular Meeting will be held on June 9, 2020.

1.9 The City Council meeting for this case is scheduled to be held on June 15, 2020.

I.10 THE ROCKWALL PLANNING AND ZONING COMMISSION MEETING WILL BE HELD IN-PERSON AT ROCKWALL CITY HALL; HOWEVER, AS AN ALTERNATIVE TO ATTENDING THE MEETINGS APPLICANTS MAY JOIN REMOTELY VIA ZOOM (AUDIO PARTICIPATION ONLY). ALL MEETINGS WILL BE HELD IN THE CITY'S COUNCIL CHAMBERS AND BEGIN AT 6:00 P.M. PLEASE CONTACT STAFF SHOULD YOU HAVE ANY QUESTIONS.

Rockwall County	David Gonzales	5/26/2020	6/5/2020	5/26/2020	COMMENTS	See comments		
(5/26/2020 1:47								
Per Ron Merritt via email on 05.26.2020:								
The final plat is g	The final plat is good as shown							
Rockwall County	David Gonzales	6/4/2020	6/14/2020	6/4/2020	APPROVED	See comment		

Type of Review / Notes	Contact	Sent	Due	Received	Elapsed Status	Remarks
(6/4/2020 3:24 PM	DG)					
Per Ron Merritt via	email on06.04.2020:					
Looks Good						





CITY OF ROCKWALL

PLANNING AND ZONING COMMISSION CASE MEMO

PLANNING AND ZONING DEPARTMENT 385 S. GOLIAD STREET • ROCKWALL, TX 75087 PHONE: (972) 771-7745 • EMAIL: PLANNING@ROCKWALL.COM

TO:	Planning and Zoning Commission
DATE:	June 9, 2020
APPLICANT:	Clint Vincent; Bloomfield Homes, LP.
CASE NUMBER:	P2020-020; Final Plat for Terracina Estates, Phase 1

SUMMARY

Discuss and consider a request by Clint Vincent of Bloomfield Homes, LP for the approval of a <u>*Final Plat*</u> for Phase 1 of the Terracina Estates Subdivision consisting of 110 single-family lots on a 54.995-acre portion of a larger 81.49-acre tract of land identified as Tract 16 of the J. A. Ramsay Survey, Abstract No. 186, City of Rockwall, Rockwall County, Texas, Planned Development District 82 (PD-82) for Single-Family 10 (SF-10) District land uses, situated on the west side of Rochelle Road south of SH-276, and take any action necessary.

PLAT INFORMATION

- ☑ The applicant is requesting the approval of a final plat for a 54.995-acre portion of a larger 81.49-acre tract of land identified Tract 16 of the J. A. Ramsay Survey, Abstract No. 186. The purpose of the final plat is to establish 110 single-family residential lots as part of the Terracina Estates, Phase 1 Subdivision. This is the first of three (3) phases of the Terracina Estates Subdivision, which upon completion will consist of a total of 352 single-family lots for Planned Development District 82 (PD-82).
- ☑ The proposed final plat conforms to the Preliminary Plat (*i.e. P2017-055*) and Master Plat (*i.e. P2017-054*), which were approved by the City Council on November 20, 2017.
- ☑ On June 20, 2016, the City Council approved a zoning change for the subject property from an Agricultural (AG) District to Planned Development District 82 (PD-82) by Ordinance No. 16-43 [i.e. Case No. Z2016-043]. On January 2, 2018, the City Council approved Ordinance No. 18-08 [Case No. Z2017-063] amending Planned Development District 82 (PD-82) for the purpose of incorporating an additional 98.341-acre tract of land within PD-82 and creating a 179.831-acre singlefamily residential subdivision consisting of three (3) phases.
- ☑ On June 2, 2020, the Parks and Recreation Board reviewed the final plat, and made a motion to recommend approval of the final plat with the proposed 8.24-acre park with the condition that the park land and amenities meet or exceed the total for pro-rata equipment fees in the amount of \$52,360.00 (*i.e.* \$476.00 x 110 lots) and cash in lieu of land fees in the amount of \$55,330.00 (i.e. \$503.00 x 110 lots) or a total of \$107,690.00. The park and amenities are to be built to city specifications.
- ☑ The surveyor has completed the majority of the technical revisions requested by staff, and this plat -- *conforming to the requirements for final plats as stipulated by the Chapter 38, Subdivisions, of the Municipal Code of Ordinances* -- is recommended for conditional approval pending the completion of final technical modifications and submittal requirements.
- ☑ Conditional approval of this plat by the City Council shall constitute approval subject to the conditions stipulated in the *Conditions of Approval* section below.
- ☑ With the exception of the items listed in the *Conditions of Approval* section of this case memo, this plat is in substantial compliance with the requirements of Chapter 38, *Subdivisions*, of the Municipal Code of Ordinances.

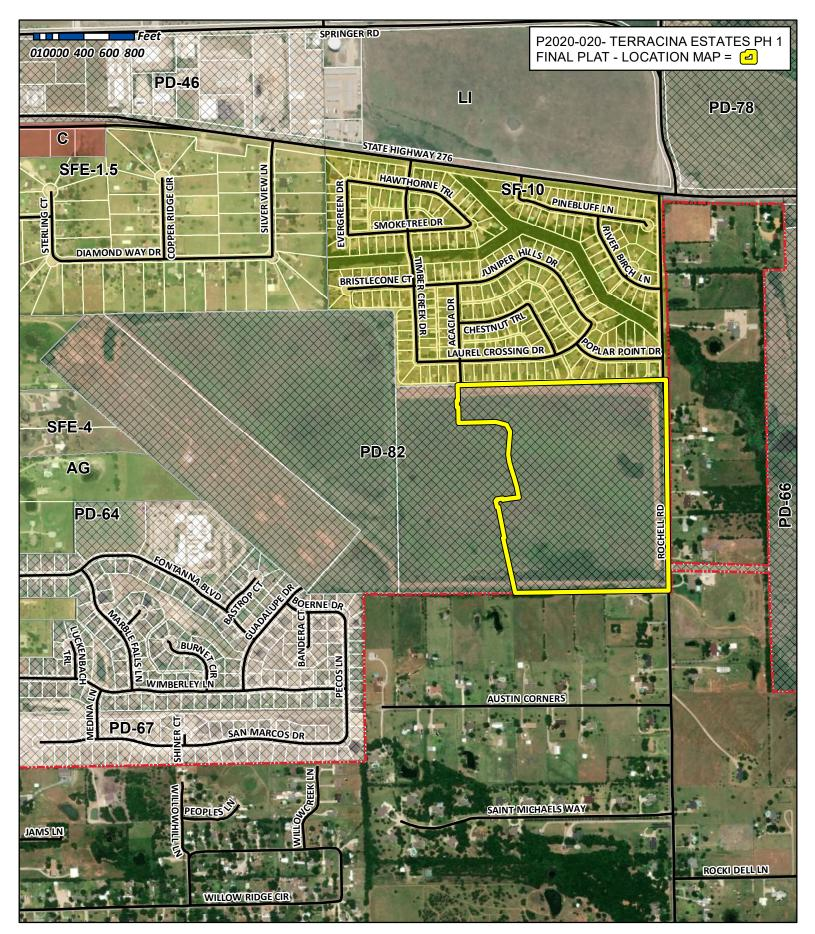
CONDITIONS OF APPROVAL

If the Planning and Zoning Commission chooses to recommend approval of the *Final Plat for Phase 1 of the Terracina Estates Subdivision*, staff would propose the following conditions of approval:

- (1) All technical comments from the Engineering, Planning and Fire Departments shall be addressed prior to the filing of this plat; and,
- (2) The applicant shall adhere to the recommendations made by the Parks Board; and,
- (3) Any construction resulting from the approval of this plat shall conform to the requirements set forth by the Unified Development Code (UDC), the International Building Code (IBC), the Rockwall Municipal Code of Ordinances, city adopted engineering and fire codes and with all other applicable regulatory requirements administered and/or enforced by the state and federal government.

	DEVELOPMENT APPL City of Rockwall Planning and Zoning Depart 385 S. Goliad Street Rockwall, Texas 75087		<u>NOTE:</u> TH CITY UNTI SIGNED B	G & ZONING CASE NO. P E APPLICATION IS NOT CONS IL THE PLANNING DIRECTOR ELOW. & OF PLANNING:	SIDERED ACCEPTED BY THE
Platting Application [] Master Plat (\$10) [] Preliminary Plat (\$100) [] Preliminary Plat (\$300.00) [] Replat (\$300.00) [] Amending or Min [] Plat ReInstatemen Site Plan Application [] Site Plan (\$250.0)	$\begin{array}{l} 0.00 + $15.00 \ Acre \) \ ^{1} \\ ($200.00 + $15.00 \ Acre \) \ ^{1} \\ 51 \ AC \times $20 = $10 \\ + $20.00 \ Acre \) \ ^{1} \ ^{1} \ ^{$	20	Zoning Applicatio [] Zoning Change [] Specific Use Pe [] PD Developme Other Application [] Tree Removal [] Variance Requi- Notes: ³ : In determining the	n Fees: e (\$200.00 + \$15.00 Acre) ermit (\$200.00 + \$15.00 <i>J</i> ent Plans (\$200.00 + \$15. 9 Fees: (\$75.00) lest (\$100.00)	Acre) 1 00 Acre) 1 sage when multiplying by the
PROPERTY INFOR	MATION [PLEASE PRINT]				
Address	3500 BLOCK ROCK	HELL	ROAD		
Subdivision	TERRACINA PHASE			Lot	Block
General Location	WEST SIDE OF ROCHE	ELL P	D. APPROX.	1500FT. SOUT	H OF HWY 276
ZONING. SITE PLA	N AND PLATTING INFORMATION				
Current Zoning	PD-B2	5 - S 2	Current Use	PASTURE	
Proposed Zoning	PD-82		Proposed Use	SINGLE FAM	11LY RESIDENTIAL
Acreage	50.154 Lots [Cu	rrent]	1	Lots [Proposed	
	LATS: By checking this box you acknowledge that to address any of staff's comments by the date pr				
	NT/AGENT INFORMATION [PLEASE			-	•
🔀 Owner	BLOOMFIELD HOMES,		[] Applicant		
Contact Person	CUNT VINCENT		Contact Person		
Address	1050 E. HWY. 114, SUITE		Address		
	그는 것 같아요. 성장 문화				
City, State & Zip	SOUTHLAKE, TX 7609	2 (City, State & Zip		
Phone	817-416-1572		Phone		
E-Mail			E-Mail		
NOTARY VERIFIC. Before me, the undersigned this application to be true	ATION [REQUIRED] ed authority, on this day personally appeared <u></u> and certified the following:	lint v	rincent .	<i>Owner</i>] the undersigned, v	who stated the information on
cover the cost of this appli that the City of Rockwall	the owner for the purpose of this application; all it ication, has been paid to the City of Rockwall on th (i.e. "City") is authorized and permitted to provid ny copyrighted information submitted in conjunction	ls the <u>14</u> le Information	day of on contained within th	, 20 <u>20</u> , By is application to the public. roduction is associated or in	signing this application, I agree The City is also authorized and
	seal of office on this the $\underline{14}$ day of \underline{M}	ay	, 20 <u>10</u> .	SK	YE MARIE FLENNER
	Owner's Signature	1-	A	Com	y Public, State of Texas m. Expires 12-04-2023
Notary Public in an	d for the State of Texas	~	0	Wy commission ta	otary ID -132273252

Notary Public in and for the State of Texas DEVELOPMENT APPLICATION • CITY OF ROCKWALL 385 SOUTH GOLIAD STREET • ROCKWALL, TX 75087 • [P] (972) 771-7745 • [F] (972) 771-7727





City of Rockwall Planning & Zoning Department 385 S. Goliad Street

Rockwall, Texas 75032

(W): www.rockwall.com

(P): (972) 771-7745

The City of Rockwall GIS maps are continually under development and therefore subject to change without notice. While we endeavor to provide timely and accurate information, we make no guarantees. The City of Rockwall makes no warranty, express or implied, including warranties of merchantability and fitness for a particular purpose. Use of the information is the sole responsibility of the user.



City of Rockwall



Project Plan Review History

		L		Comments	J	J	Applied	5/15/2020	AG
Туре	P2020-020 Terracina, Phase I PLAT FINAL		Own Appli		INCENT		Approved Closed Expired Status	5/21/2020	DG
Status	P&Z HEARING							0,, _0_0	20
Site Address		City, State Zi	-						
3500 ROCHELLE		ROCKWALL,	TX 75032				Zoning		
Subdivision		Tract		Block	Lot No	Parcel No	General Pla	an	
TIMBER CREEK EST	ATES	16			16	0186-0000-00	16-00-0R		
Type of Review / No	tes Contact	Sent	Due	Received	Elapsed S	tatus	Remarks		
BUILDING	Russell McDowell	5/15/2020	5/22/2020	5/19/2020	4 A	APPROVED			
M - Label the 10 M - Need the Se M - 1-X Open Sp M - Must includ	Sarah Johnston 13 AM SJ) /all Easement "to be mair 00-year floodplain. See ma eparate Instrument Numb pace to be maintained by le a 10' Utility Easement a not overlap the 10' RWE.	ntained by prope arkup. bers before filing the HOA. llong all street fr	the plat.	HOA."		COMMENTS vn on markup.	See notes	and attachme	ent.
ENGINEERING	Sarah Johnston	6/4/2020	6/11/2020	6/4/2020	C	COMMENTS	Must have	e instrument n	umbers
FIRE	Ariana Hargrove	5/15/2020	5/22/2020	5/19/2020	4 A	APPROVED			
FIRE	Ariana Hargrove	6/3/2020	6/3/2020	6/3/2020	Δ	APPROVED	revisions		
GIS	Lance Singleton	5/15/2020	5/22/2020						
	WENDY YOUNG	6/3/2020	6/10/2020	6/4/2020	1 0		See comm	ents	

K. Johnson made a motion to accept the final plat for Terracina Phase 1 with cash in lieu of land fees totaling \$55,330 and the pro-rata equipment fees totaling \$52,360 and to build a park that exceeds this amount to city specifications. Denny seconded the motion which passed unanimously.

Type of Review / Notes	Contact	Sent	Due	Received	Elap	sec	Status	Remarks
PLANNING	David Gonzales	5/15/2020	5/22/2020	5/21/2020		6	COMMENTS	See comments
P2020-020; Final Plat for Terracina Estates, Phase 1 Addition								

Please address the following comments (M= Mandatory Comments; I = Informational Comments)

1.1 This is a request for the approval of a Final Plat for Phase 1 of the Terracina Estates Subdivision consisting of 110 single-family lots on a 54.995-acre portion of a larger 81.49-acre tract of land identified as Tract 16 of the J. A. Ramsay Survey, Abstract No. 186, City of Rockwall, Rockwall County, Texas, Planned Development District 82 (PD-82) for Single-Family 10 (SF-10) District land uses, situated on the west side of Rochelle Road south of SH-276.

1.2 For questions or comments concerning this case please contact David Gonzales in the Planning Department at (972) 772-6488 or email dgonzales@rockwall.com.

M.3 For reference, include the case number (P2020-020) in the lower right-hand corner of all pages of all revised plan submittals.

1.4 This project is subject to all requirements stipulated by the Unified Development Code (UDC) and Planned Development District No. 82 (PD-82), staff comments provided by the Planning, Engineering, Building Inspections, and Fire Department as indicated in the Project Plan Review document that are applicable to the subject property. [§01.02(D), Art. 11, UDC]

M.5 Submittal and approval of street names prior to the plat being filed. Contact Lance Singleton, GIS Supervisor – lsingleton@rockwall.com. [§01.02(D), Art. 11, UDC]

M.6 Correct lot dimensional information for Lot 14, Block A (i.e. curvilinear lot), to standards established in PD-82 that requires the minimum lot width to be 80-feet measured at the Front Yard Building Setback. Provide a label meeting or exceeding the minimum standard for this lot width. [Ordinance No. 18-08, PD-82]

M.7 Relabel the lots located in Blocks A & B by re-numbering these lots sequentially starting with Lot 1, Block A and Lot 1, Block B. [Section 38-10, of Chapter 38, Subdivision Regulations, Municipal Code of Ordinances]M.8 Correct Title Block to read as follows:

Final Plat Terracina Estates, Phase 1 Being 50.154-Acres Situated in the John A. Ramsey Survey, Abstract No. 186 City of Rockwall, Rockwall County, Texas

[Chapter 38, Subdivision Regulations, Municipal Code of Ordinances]

M.9 Correct Zoning District: PD-82 information to state 1.96 dwelling units per acre (maximum overall density) [Ordinance No. 18-08, PD-82]

I.10 Notary certificate is not necessary when plat is stamped by surveyor.

M.11 Under the Owner's Certification and Dedication page, add the following statement: 7. Property Owner shall be responsible for maintaining, repairing, and replacing all systems within the drainage and detention easements. [§01.02(D), Art. 11, UDC]

I. 12 Correct pages and swap Sheets 3 & 4 (i.e. Sheet 3 needs to be Sheet 4 and vice-a-versa). The signature page is the last page of the plat document.

M.13 Delineate and label the right-of-way dedication for Rochelle Road. [Section 38-10, of Chapter 38, Subdivision Regulations, Municipal Code of Ordinances]

Type of Review / Notes	Contact	Sent	Due	Received	Elapsed Status	Remarks
incomplete submit			-	-		t in the automatic denial of the case on the grounds of an I a new application and fee will be required to resubmit
the case.	ono (1) largo conv [19)] and one PC	E vorsion for a	subsequent/final review	v by staff. Please email a PDF version for a
•			-		hat you do not resubmit	-
I.16 Staff has ident		ned items nece	ssary to conti	nue the submi		e these revisions and corrections and return to staff as
I.17 The Planning a	nd Zoning Work Sessi	on Meeting wil	l be held on N	/lay26, 2020.		
I.18 The Parks and	Recreation Board Me	eting for this ca	se is schedule	ed to be held o	on June2, 2020.	
I.19 The Planning a	nd Zoning Regular Me	eting will be he	eld on June 9,	2020.		
I.20 The City Counc	il meeting for this cas	e is scheduled	to be held on	June 15, 2020		
	e that once the plat h approved (by staff) pri	• •		•	•	Y Council, all staff comments are to be addressed and all
I.22 IN LIEU OF ATT	ENDING IN PERSON A	ND IN AN EFFC	RT TO COMP	LY WITH CDC I	RECOMMENDATIONS RE	GARDING SOCIAL DISTANCINGSPECIAL NOTES
PERTAINING TO "RE	MOTELY OR "VIRTUA	ALLY' PARTICIPA	TING IN THE	PLANNING AN	ID ZONING COMMISSIO	WORK SESSION MEETING WILL BE PROVIDED TO
APPLICANTS PRIOR	TO THE SCHEDULED	MEETING. ALL I	MEETINGS W	ILL BE HELD IN	THE CITY'S COUNCIL CH	AMBERS AND BEGIN AT6:00 P.M. PLEASE CONTACT STAFF
SHOULD YOU HAVE	ANY QUESTIONS.					
PLANNING	David Gonzales	6/4/2020	6/11/2020	6/4/2020	COMMENT	S Revision 1 comments

(6/4/2020 9:34 AM DG)

P2020-020; Revision 1 Final Plat for Terracina Estates, Phase 1 Addition

Please address the following comments (M= Mandatory Comments; I = Informational Comments)

1.1 This is a request for the approval of a Final Plat for Phase 1 of the Terracina Estates Subdivision consisting of 110 single-family lots on a 54.995-acre portion of a larger 81.49-acre tract of land identified as Tract 16 of the J. A. Ramsay Survey, Abstract No. 186, City of Rockwall, Rockwall County, Texas, Planned Development District 82 (PD-82) for Single-Family 10 (SF-10) District land uses, situated on the west side of Rochelle Road south of SH-276.

I.2 For questions or comments concerning this case please contact David Gonzales in the Planning Department at (972) 772-6488 or email dgonzales@rockwall.com.

I.3 This project is subject to all requirements stipulated by the Unified Development Code (UDC) and Planned Development District No. 82 (PD-82), staff comments provided by the Planning, Engineering, Building Inspections, and Fire Department as indicated in the Project Plan Review document that are applicable to the subject property. [§01.02(D), Art. 11, UDC]

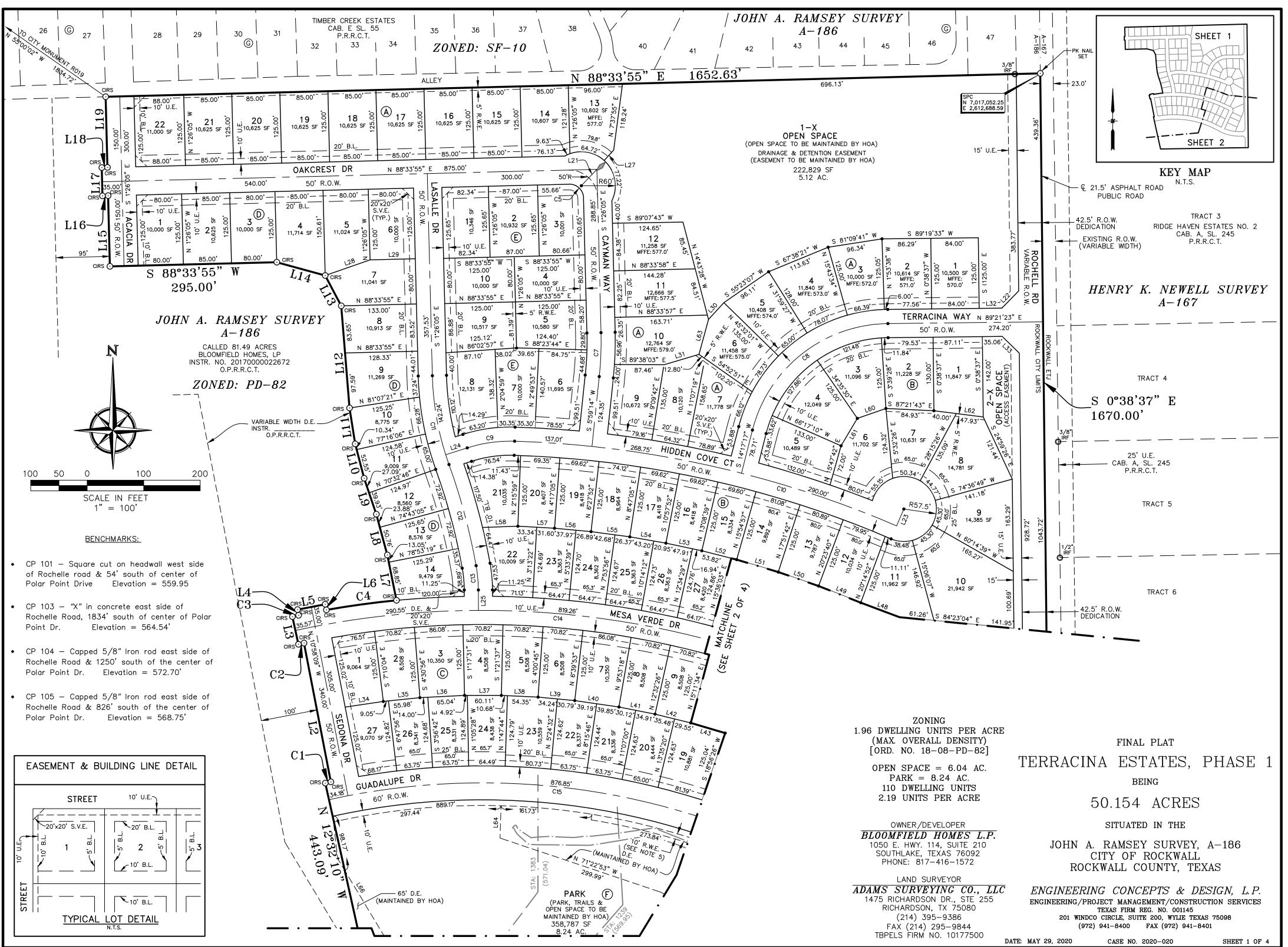
M.4 Correct lot dimensional information for Lot 14, Block A (i.e. curvilinear lot), to standards established in PD-82 that requires the minimum lot width to be 80-feet measured at the Front Yard Building Setback. Provide a label meeting or exceeding the minimum standard for this lot width. [Ordinance No. 18-08, PD-82]

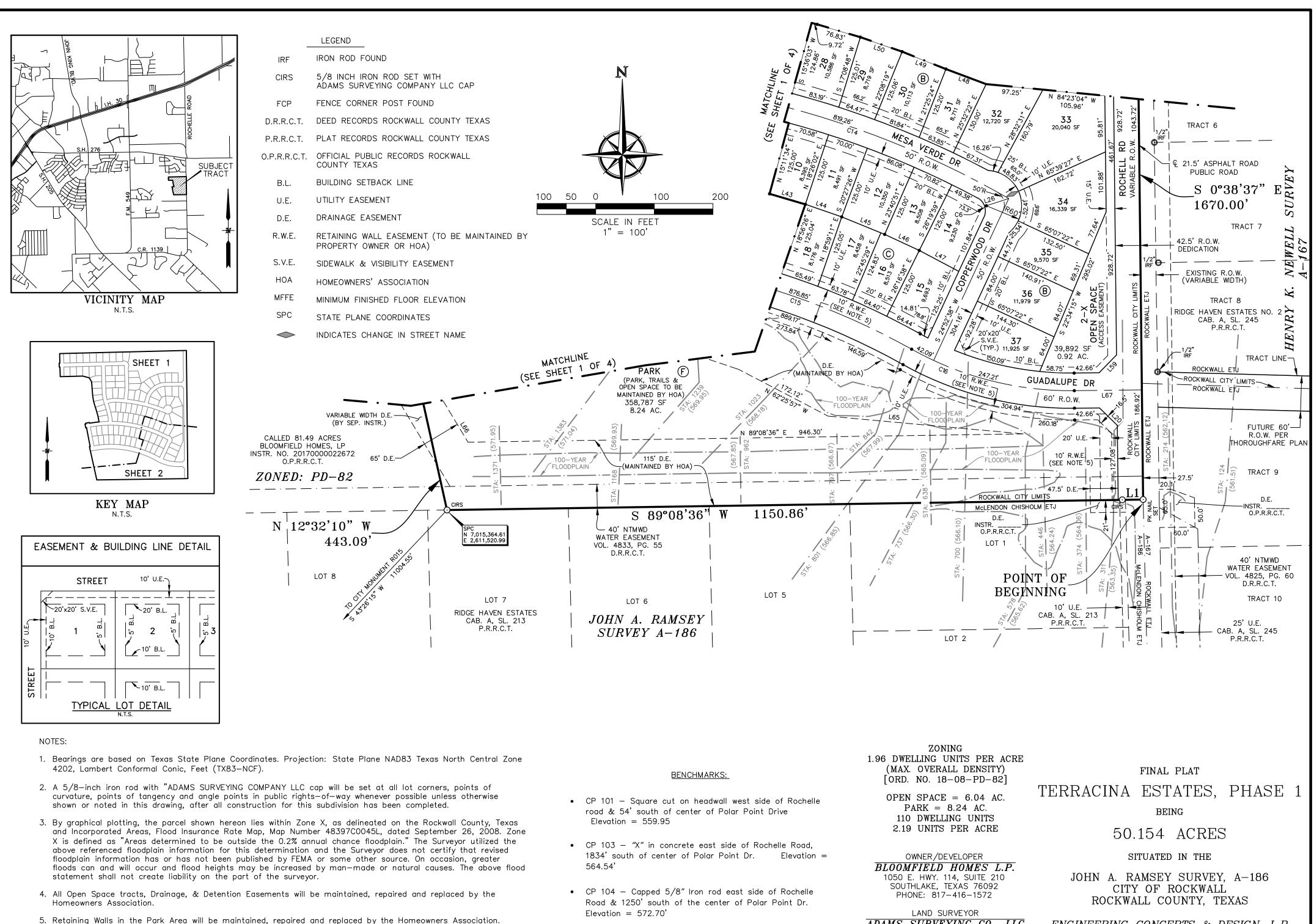
1.5 The Planning and Zoning Regular Meeting will be held on June 9, 2020.

1.6 The City Council meeting for this case is scheduled to be held on June 15, 2020.

M.7 Please note that once the plat has been approved by the Planning and Zoning Commission and City Council, all staff comments are to be addressed and all revisions are to be approved (by staff) prior to the plat being submitted on mylar for filing.

1.8 THE ROCKWALL PLANNING AND ZONING COMMISSION MEETING WILL BE HELD IN-PERSON AT ROCKWALL CITY HALL; HOWEVER, AS AN ALTERNATIVE TO ATTENDING THE MEETINGS APPLICANTS MAY JOIN REMOTELY VIA ZOOM (AUDIO PARTICIPATION ONLY). ALL MEETINGS WILL BE HELD IN THE CITY'S COUNCIL CHAMBERS AND BEGIN AT 6:00 P.M. PLEASE CONTACT STAFF SHOULD YOU HAVE ANY QUESTIONS.





- 5. Retaining Walls in the Park Area will be maintained, repaired and replaced by the Homeowners Association.
- 6. Driveway depth must be 25' or more between the front of garage and edge of sidewalk.
- 7. Retaining Walls in Residential Lots will be maintained, repaired and replaced by the Property Owners.

- Elevation = 568.75'

• CP 105 - Capped 5/8" Iron rod east side of Rochelle Road & 826' south of the center of Polar Point Dr.

ADAMS SURVEYING CO., LLC 1475 RICHARDSON DR., STE 255 RICHARDSON, TX 75080 (214) 395-9386 FAX (214) 295-9844 TBPELS FIRM NO. 10177500 DATE: MAY 29, 2020

ENGINEERING CONCEPTS & DESIGN, L.P. ENGINEERING/PROJECT MANAGEMENT/CONSTRUCTION SERVICES TEXAS FIRM REG. NO. 001145 201 WINDCO CIRCLE, SUITE 200, WYLIE TEXAS 75098 (972) 941-8400 FAX (972) 941-8401

> CASE NO. 2020-020 SHEET 2 OF 4 06537\DWG\6537 Final Plat Ph 1.dwg

OWNER'S CERTIFICATE AND DEDICATION

STATE OF TEXAS COUNTY OF TARRANT

WHEREAS BLOOMFIELD HOMES, LP, BEING THE OWNER OF A TRACT of land in the County of Rockwall, State of Texas, said tract being described as follows:

BEING a 50.154 acre tract of land situated in the John A. Ramsey Survey, Abstract 186, City of Rockwall, Rockwall County, Texas and being part of a called 81.49 acre tract of land described in deed to Bloomfield Homes, LP, recorded in Instrument 20170000022672, Deed Records, Rockwall County, Texas, said 50.154 acre tract being more particularly described by metes and bounds as follows:

BEGINNING at a PK Nail set for the southeast corner of said 81.49 acre tract in the center of Rochell Road, a 21.5 ft. asphalt public road (proposed 60 ft. right-of-way);

THENCE South 89 degrees 08 minutes 49 seconds West, with the south line of said 81.49 acre tract, a distance of 35.63 feet to a 1/2-inch iron rod with cap stamped ADAMS SURVEYING CO. set for the northeast corner of Lot 1, Ridge Haven Estates, an addition to Rockwall County, recorded in Cabinet A. Slide 213. Plat Records. Rockwall County. Texas:

THENCE South 89 degrees 08 minutes 36 seconds West, with the common line of said 81.49 acre tract and said Ridge Haven Estates, a distance of 1150.86 feet to a 1/2-inch iron rod with cap stamped ADAMS SURVEYING CO, set for corner:

THENCE North 12 degrees 32 minutes 10 seconds West, a distance of 443.09 feet to a 1/2-inch iron rod with cap stamped ADAMS SURVEYING CO. set for the beginning of a non-tangent curve to the right having a radius of 1280.00 feet, whose chord bears North 77 degrees 41 minutes 16 seconds East, a distance of 10.00 feet;

THENCE Northeasterly, with said curve to the right, through a central angle of 00 degrees 26 minutes 52 seconds, an arc distance of 10.00 feet to a 1/2-inch iron rod with cap stamped ADAMS SURVEYING CO, set for the end of said curve:

THENCE North 10 degrees 58 minutes 09 seconds West, a distance of 250.04 feet to a 1/2-inch iron rod with cap stamped ADAMS SURVEYING CO. set for the beginning of a non-tangent curve to the left having a radius of 1530.00 feet, whose chord bears South 77 degrees 54 minutes 26 seconds West, a distance of 10.00 feet;

THENCE Southwesterly, with said curve to the left, through a central angle of 00 degrees 22 minutes 28 seconds. an arc distance of 10.00 feet to a 1/2-inch iron rod with cap stamped ADAMS SURVEYING CO. set for the end of said curve:

THENCE North 12 degrees 16 minutes 48 seconds West, a distance of 50.00 feet to a 1/2-inch iron rod with cap stamped ADAMS SURVEYING CO. set for the beginning of a non-tangent curve to the right having a radius of 1580.00 feet, whose chord bears North 77 degrees 55 minutes 20 seconds East, a distance of 11.15 feet;

THENCE Northeasterly, with said curve to the right, through a central angle of 00 degrees 24 minutes 15 seconds, an arc distance of 11.15 feet to a 1/2-inch iron rod with cap stamped ADAMS SURVEYING CO. set for the end of said curve:

THENCE North 10 degrees 58 minutes 09 seconds West, a distance of 10.20 feet to a 1/2-inch iron rod with cap stamped ADAMS SURVEYING CO. set for corner;

THENCE North 79 degrees 01 minutes 51 seconds East, a distance of 50.00 feet to a 1/2-inch iron rod with cap stamped ADAMS SURVEYING CO. set for corner;

THENCE South 10 degrees 58 minutes 09 seconds East, a distance of 10.20 feet to a 1/2-inch iron rod with cap stamped ADAMS SURVEYING CO. set for the beginning of a non-tangent curve to the right having a radius of 1580.00 feet, whose chord bears North 82 degrees 12 minutes 29 seconds East, a distance of 125.19 feet;

THENCE Northeasterly, with said curve to the right, through a central angle of 04 degrees 32 minutes 28 seconds, an arc distance of 125.23 feet to a 1/2-inch iron rod with cap stamped ADAMS SURVEYING CO. set for the end of said curve;

THENCE North 11 degrees 22 minutes 18 seconds West, a distance of 81.90 feet to a 1/2-inch iron rod with cap stamped ADAMS SURVEYING CO. set for corner;

THENCE North 15 degrees 12 minutes 53 seconds West, a distance of 74.64 feet to a 1/2-inch iron rod with cap stamped ADAMS SURVEYING CO. set for corner:

THENCE North 18 degrees 37 minutes 29 seconds West, a distance of 67.02 feet to a 1/2-inch iron rod with cap stamped ADAMS SURVEYING CO. set for corner:

THENCE North 14 degrees 35 minutes 37 seconds West, a distance of 62.88 feet to a 1/2-inch iron rod with cap stamped ADAMS SURVEYING CO. set for corner:

THENCE North 09 degrees 02 minutes 55 seconds West, a distance of 64.32 feet to a 1/2-inch iron rod with cap stamped ADAMS SURVEYING CO. set for corner;

THENCE North 04 degrees 38 minutes 17seconds West, a distance of 181.25 feet to a 1/2-inch iron rod with cap stamped ADAMS SURVEYING CO. set for corner;

THENCE North 27 degrees 50 minutes 10 seconds West, a distance of 60.72 feet to a 1/2-inch iron rod with cap stamped ADAMS SURVEYING CO. set for corner;

THENCE North 74 degrees 39 minutes 57 seconds West, a distance of 88.77 feet to a 1/2-inch iron rod with cap stamped ADAMS SURVEYING CO. set for corner:

THENCE South 88 degrees 33 minutes 55 seconds West, a distance of 295.00 feet to a 1/2-inch iron rod with cap stamped ADAMS SURVEYING CO. set for corner;

THENCE North 01 degrees 26 minutes 05 seconds West, a distance of 125.00 feet to a 1/2-inch iron rod with cap stamped ADAMS SURVEYING CO. set for corner:

THENCE South 88 degrees 33 minutes 55 seconds West, a distance of 10.00 feet to a 1/2-inch iron rod with cap stamped ADAMS SURVEYING CO. set for corner;

THENCE North 01 degrees 26 minutes 05 seconds West, a distance of 50.00 feet to a 1/2-inch iron rod with cap stamped ADAMS SURVEYING CO. set for corner;

THENCE North 88 dearees 33 minutes 55 seconds East, a distance of 10.00 feet to a 1/2-inch iron rod with cap stamped ADAMS SURVEYING CO. set for corner:

THENCE North 01 dearees 26 minutes 05 seconds West, a distance of 125.00 feet to a 1/2-inch iron rod with cap stamped ADAMS SURVEYING CO. set for corner in the common line of said 81.49 acre tract and Timber Creek Estates, an addition to the City of Rockwall, recorded in Cabinet E, Slide 55 of said Plat Records;

THENCE North 88 degrees 33 minutes 55 seconds East, with the common line of said 81.49 acre tract and said Timber Creek Estates, a distance of 1652.63 feet to a PK Nail set for the northeast corner of said 81.49 acre tract in the center of said Rochell Road;

THENCE South 00 degrees 38 minutes 37 seconds East, with the east line of said 81.49 acre tract and along the center of said Rochell Road, a distance of 1670.00 feet to the POINT OF BEGINNING AND CONTAINING 2,184,726 square feet or 50.154 acres of land.

Until an escrow deposit, sufficient to pay for the cost of such improvements, as determined by the city's engineer and/or city administrator, computed on a private commercial rate basis, has been made with the city secretary, accompanied by an agreement signed by the developer and/or owner, authorizing the city to make such improvements at prevailing private commercial rates, or have the same made by a contractor and pay for the same out of the escrow deposit, should the developer and/or owner fail or refuse to install the required improvements within the time stated in such written agreement, but in no case shall the City be obligated to make such improvements itself. Such deposit may be used by the owner and/or developer as progress payments as the work progresses in making such improvements by making certified requisitions to the city secretary, supported by evidence of work done; or Until the developer and/or owner files a corporate surety bond with the city secretary in a sum equal to the cost of such improvements for the designated area, guaranteeing the installation thereof within the time stated in the bond, which time shall be fixed by the city council of the City of Rockwall.

I (we) further acknowledge that the dedications and/or exaction's made herein are proportional to the impact of the Subdivision upon the public services required in order that the development will comport with the present and future growth needs of the City; I (we), my (our) successors and assigns hereby waive any claim, damage, or cause of action that I (we) may have as a result of the dedication of exactions made herein.

Given under my hand and seal of office this ____ day of _____, 2020.

NOW, THEREFORE, KNOW ALL MEN BY THESE PRESENTS:

I (we) the undersigned owner of the land shown on this plat, and designated herein as the TERRACINA. PHASE 1. an addition to the City of Rockwall. Texas, and whose name is subscribed hereto, hereby dedicates to the use of the public forever all streets, alleys, parks, water courses, drains, easements and public places thereon shown on the purpose and consideration therein expressed. I (we) further certify that all other parties who have a mortaaae or lien interest in the TERRACINA, PHASE 1 have been notified and signed this plat. I (we) understand and do hereby reserve the easement strips shown on this plat for the purposes stated and for the mutual use and accommodation of all utilities desiring to use or using same. I (we) also understand the following:

1. No structures shall be constructed or placed upon, over, or across the utility easements as described herein.

2. Any public utility shall have the right to remove and keep removed all or part of any buildings, fences, trees, shrubs, or other growths or improvements which in any way endanger or interfere with construction, maintenance or efficiency of their respective system on any of these easement strips: and any public utility shall at all times have the right of ingress or earess to, from and upon the said easement strips for purpose of construction, reconstruction, inspecting, patrolling, maintaining, and either adding to or removing all or part of their respective system without the necessity of, at any time, procuring the permission of anyone.

3. The City of Rockwall will not be responsible for any claims of any nature resulting from or occasioned by the establishment of grade of streets in the subdivision.

4. The developer and subdivision engineer shall bear total responsibility for storm drain improvements.

5. The developer shall be responsible for the necessary facilities to provide drainage patterns and drainage controls such that properties within the drainage area are not adversely affected by storm drainage from the development.

6. No house dwelling unit, or other structure shall be constructed on any lot in this addition by the owner or any other person until the developer and/or owner has complied with all requirements of the Subdivision Regulations of the City of Rockwall regarding improvements with respect to the entire block on the street or streets on which property abuts, including the actual installation of streets with the required base and paving, curb and gutter, water and sewer, drainage structures, storm structures, storm sewers, and alleys, all according to the specifications of the City of Rockwall; or

7. Property Owner shall be responsible for maintaining, repairing and replacing all systems within the drainage and detention easements.

FOR: BLOOMFIELD HOMES. LP.

a Texas limited partnership

- BY: Bloomfield Properties, Inc.
- a Texas corporation, General Partner

BY:

Donald J. Dykstra, President

STATE OF TEXAS COUNTY OF TARRANT

Before me, the undersigned authority, on this day personally appeared Donald J. Dykstra, known to me to be the person whose name is subscribed to the foregoing instrument, and acknowledged to me that he executed the same for the purpose and consideration therein stated.

Notary Public in and for the State of Texas My Commission Expires:

> ZONING 1.96 DWELLING UNITS PER ACRE (MAX. OVERALL DENSITY) [ORD. NO. 18-08-PD-82]

> > OPEN SPACE = 6.04 AC. PARK = 8.24 AC.110 DWELLING UNITS 2.19 UNITS PER ACRE

OWNER / DE VELOPER BLOOMFIELD HOMES L.P. 1050 E. HWY. 114, SUITE 210 SOUTHLAKE, TEXAS 76092 PHONE: 817-416-1572

LAND SURVEYOR ADAMS SURVEYING CO., LLC 1475 RICHARDSON DR., STE 255 RICHARDSON, TX 75080 (214) 395-9386 FAX (214) 295-9844 TBPELS FIRM NO. 10177500 DATE: MAY 29, 2020 FINAL PLAT

TERRACINA ESTATES, PHASE

BEING

50.154 ACRES

SITUATED IN THE

JOHN A. RAMSEY SURVEY, A-186 CITY OF ROCKWALL ROCKWALL COUNTY. TEXAS

ENGINEERING CONCEPTS & DESIGN, L.P. ENGINEERING/PROJECT MANAGEMENT/CONSTRUCTION SERVICES TEXAS FIRM REG. NO. 001145 201 WINDCO CIRCLE, SUITE 200, WYLIE TEXAS 75098 (972) 941-8400 FAX (972) 941-8401

CASE NO. 2020-020

06537\DWG\6537 Final Plat Ph 1.dwg

SHEET 3 OF 4

	LINE TABLI	-
NO.	DIRECTION	DISTANCE
L1	S 89°08'49" W	35.63'
L2	N 10°58'09" W	250.04'
L3	N 12°16'48" W	50.00'
L4	N 10°58'09" W	10.20'
L5	N 79°01'51" E	50.00'
L6	S 10 ° 58'09" E	10.20'
L7	N 11°22'18" W	81.90'
L8	N 15°12'53" W	74.64'
L9	N 18°37'29" W	67.02'
L10	N 14°35'37" W	62.88'
L11	N 9°02'55"W	64.32'
L12	N 4°38'17"W	181.25'
L13	N 27°50'10" W	60.72'
L14	N 74°39'57"W	88.77'
L15	N 1°26'05" W	125.00'
L16	S 88°33'55" W	10.00'
L17	N 1°26'05" W	50.00'
L18	N 88°33'55" E	10.00'
L19	N 1°26'05" W	125.00'
L20	N 45°38'37" W	42.43'
L21	N 43°33'55" E	40.00'
L22	N 44°21'23" E	42.43'
L23	S 23°14'44" W	32.50'
L24	N 72°15'55" E	39.95'
L25	S 0°15'48" E	36.06'
L26	N 72°06'38" E	40.00'
L27	N 42°11'50" E	25.00'
L28	N 70°48'45" E	84.00'
L29	N 88°33'55" E	80.00'
L30	S 42°25'07" W	40.52'
L31	N 73°25'41" E	64.63'
L32	N 89°21'23" E	40.14'
L33	N 45°38'37" W	42.43'
L34	N 81°26'23" E	68.21'

	LINE TABLE	Ξ
NO.	DIRECTION	DISTANCE
L35	N 84°09'30" E	65.03'
L36	N 87°05'46" E	79.04'
L37	S 89°57'57" E	65.03'
L38	S 87°18'49" E	65.03'
L39	S 84°39'41" E	65.03'
L40	S 81°43'25" E	79.04'
L41	S 78°47'08" E	65.03'
L42	S 76°08'00" E	65.03'
L43	S 73°31'09" E	63.50'
L44	S 70°52'25" E	65.58'
L45	S 67°55'52" E	79.04'
L46	S 64°59'35" E	65.03'
L47	S 62°11'52" E	76.17'
L48	S 69°29'28" E	73.10'
L49	S 68°21'39" E	80.27'
L50	S 70°52'19" E	75.36'
L51	S 73°25'26" E	76.83'
L52	S 75°47'40" E	63.55'
L53	S 77°56'45" E	64.86'
L54	S 80°07'31" E	64.86'
L55	S 82°22'31" E	69.05'
L56	S 84°37'32" E	64.86'
L57	S 86°48'23" E	64.94'
L58	N 87°52'02" E	62.41'
L59	N 44°21'23" E	42.43'
L60	N 70°52'31" E	53.34'
L61	N 30°44'04" E	56.36'
L62	S 82°47'59" E	87.93'
L63	N 15°13'03" E	64.00'
L64	N 1°32'54" E	57.24'
L65	N 84°47'48" W	333.62'
L66	S 30°57'58" E	189.60'
L67	S 89°21'23" W	115.16'

			CURVE 1	ABLE		
CURVE	DELTA	RADIUS	TANGENT	LENGTH	CHORD BEARING	CHORD
C1	000 ° 26'52"	1280.00'	5.00'	10.00'	S 77°41'16" W	10.00'
C2	000°22'28"	1530.00'	5.00'	10.00'	S 77°54'26" W	10.00'
C3	000°24'15"	1580.00'	5.57'	11.15'	S 77°55'20" W	11.15'
C4	004°32'28"	1580.00'	62.65'	125.23'	S 82°12'29" W	125.19
C5	090°00'00"	25.00'	25.00'	39.27'	N 46°26'05" W	35.36'
C6	086°41'40"	25.00'	23.60'	37.83'	N 18°28'13" W	34.32'
C7	007°25'19"	600.00'	38.92'	77.72'	N 2°16'35" E	77.67'
C8	075°04'06"	250.00'	192.07'	327.55'	S 51°49'20" W	304.62
C9	019°29'25"	250.00'	42.94'	85.04'	S 82°00'38" W	84.63'
C10	021°29'24"	1855.00'	352.01'	695.75'	N 77°29'58" W	691.68
C11	018°23'27"	500.00'	80.94'	160.49'	S 10°37'48" E	159.80
C12	009°39'31"	1100.00'	92.94'	185.43'	N 14 * 59'46" W	185.21
C13	009°54'13"	250.00'	21.66'	43.21'	N 5°12'54" W	43.16'
C14	042°12'11"	1555.00'	600.07'	1145.39'	N 81°10'42" W	1119.67
C15	041°45'32"	1250.00'	476.81'	911.04'	N 81°39'24" W	891.01
C16	029*51'59"	555.00'	148.02'	289.30'	S 75°42'37" E	286.04

SURVEYOR'S CERTIFICATE

NOW, THEREFORE KNOW ALL MEN BY THESE PRESENTS:

That I, Paul Hubert, do hereby certify that this plat was prepared under my supervision, from an actual and accurate survey of the land, and that the corner monuments shown thereon were properly placed under my personal supervision.

GIVEN UNDER MY SEAL OF OFFICE THIS THE ____ DAY OF _____, 2020.

Preliminary, this document shall not be recorded for any purpose. For Final Plat review purposes only.

PAUL HUBERT REGISTERED PROFESSIONAL LAND SURVEYOR STATE OF TEXAS NO. 1942

AP	PROVAL CERTI	FICATE
Planning & Zoning Commiss	ion, Chairman	Date
	s approved by the	g plat of an addition to the e City Council of the City of , 2020.
	e County Clerk o	roved plat for such addition is f Rockwall, County, Texas, withi te of final approval.
WITNESS OUR HANDS, this _	day of	, 2020.
Mayor, City of Rockwall	City Secreto	ary City Engineer

ZONING
1.96 DWELLING UNITS PER ACRE
1.96 DWELLING UNITS PER ACRE (MAX. OVERALL DENSITY)
[ORD. NO. 18-08-PD-82]
OPEN SPACE = 6.04 AC.

PARK = 8.24 AC. 110 DWELLING UNITS 2.19 UNITS PER ACRE

OWNER/DEVELOPER **BLOOMFIELD HOMES L.P.** 1050 E. HWY. 114, SUITE 210 SOUTHLAKE, TEXAS 76092 PHONE: 817-416-1572

LAND SURVEYOR ADAMS SURVEYING CO., LLC 1475 RICHARDSON DR., STE 255 RICHARDSON, TX 75080 (214) 395–9386 FAX (214) 295–9844 TBPELS FIRM NO. 10177500 DATE: MAY 29, 2020

FINAL PLAT

TERRACINA ESTATES, PHASE 1

BEING

50.154 ACRES

SITUATED IN THE

JOHN A. RAMSEY SURVEY, A-186 CITY OF ROCKWALL ROCKWALL COUNTY, TEXAS

ENGINEERING CONCEPTS & DESIGN, L.P. ENGINEERING/PROJECT MANAGEMENT/CONSTRUCTION SERVICES TEXAS FIRM REG. NO. 001145 201 WINDCO CIRCLE, SUITE 200, WYLLE TEXAS 75098 (972) 941-8400 FAX (972) 941-8401

CASE NO. 2020-020

06537\DWG\6537 Final Plat Ph 1.dwg

SHEET 4 OF 4



CITY OF ROCKWALL

PLANNING AND ZONING COMMISSION CASE MEMO PLANNING AND ZONING DEPARTMENT

385 S. GOLIAD STREET • ROCKWALL, TX 75087 PHONE: (972) 771-7745 • EMAIL: PLANNING@ROCKWALL.COM

TO:	Planning and Zoning Commission
DATE:	June 9, 2020
APPLICANT:	Rex and Beverly Fithian
CASE NUMBER:	Z2020-018; Specific Use Permit (SUP) for Residential Infill for 1055 Dalton Road

SUMMARY

Hold a public hearing to discuss and consider a request by Rex and Beverly Fithian for the approval of a <u>Specific Use Permit</u> (<u>SUP</u>) for Residential Infill in an Established Subdivision for the purpose of constructing a single-family home on a 3.03-acre parcel of land identified as Lot 1, Block A, Hodgdon Addition, City of Rockwall, Rockwall County, Texas, zoned Single-Family Estate 1.5 (SFE-1.5) District, addressed as 1055 Dalton Road, and take any action necessary.

BACKGROUND

The subject property was annexed by the City Council on November 7, 1983 by Ordinance No. 83-57 [Case No. A1983-002]. At the time of annexation, the subject property was zoned Agricultural (AG) District. On November 6, 2017, the subject property -- which was a part of a larger 12.327-acre tract of land (i.e. Tract 1-01 of the T. Dean Survey, Abstract No. 69) -- was rezoned from an Agricultural (AG) District to a Single-Family Estate 2.0 (SFE-2.0) District by Ordinance No. 17-58 [Case No. Z2017-045]. Following this change in zoning, the larger 12.327-acre tract of land was platted into two (2) lots (i.e. Lots 1 & 2, Block A, Hodgdon Addition) by Case No. P2017-049 on October 16, 2017. This created the 3.03-acre subject property. On February 4, 2019, the City Council approved an up-zoning request (Case No. Z2018-059) changing the zoning designation of the subject property from Single-Family Estate 2.0 (SFE-2.0) to Single-Family Estate 1.5 (SFE-1.5). Currently, the subject property is vacant.

<u>PURPOSE</u>

The applicant, is requesting the approval of a Specific Use Permit (SUP) for the purpose of constructing a single-family home on the subject property in accordance with Subsection 02.03(B)(11), *Residential Infill in or Adjacent to an Established Subdivision*, of Article 04, *Permissible Uses*, of the Unified Development Code (UDC).

ADJACENT LAND USES AND ACCESS

The subject property is located at 1055 Dalton Road. The land uses adjacent to the subject property are as follows:

- <u>North</u>: Directly north of the subject property is Dalton Road, which is identified as a M4U (*major collector, four [4] lane, undivided roadway*) on the City's Master Thoroughfare Plan contained in the OURHometown Vision 2040 Comprehensive Plan. Beyond this is a 45.62-acre tract of vacant land (*i.e. Tract 1 of the C. W. Jones Survey, Abstract No. 127*) zoned Agricultural (AG) District. North of this, is Phase 3 of the Castle Ridge Subdivision, which is zoned Single-Family 10 (SF-10) District and consists of 60 single-family residential lots.
- <u>South</u>: Directly south of the subject property is a 9.33-acre parcel of land (*i.e. Lot 2, Block A, Hodgdon Addition*), which is occupied with a single-family home. Beyond this is the Promenade Harbor Subdivision, which is zoned Single-Family 10 (SF-10) District and consists of 168 single-family residential lots.
- *East*: Directly east of the subject property is Phase 6 of the Shores North Subdivision, which is zoned Planned Development District 3 (PD-3) for single-family land uses and consists of 70 single-family residential lots. Contained

within this subdivision is Shores Boulevard, which is designated as a *Minor Collector* on the City's Master Thoroughfare Plan.

<u>West</u>: Directly west of the subject property is a 9.33-acre parcel of land (*i.e. Lot 2, Block A, Hodgdon Addition*), which is occupied with a single-family home. Beyond this is the Promenade Harbor Subdivision, which is zoned Single-Family 10 (SF-10) District and consists of 168 single-family residential lots.

CHARACTERISTICS OF THE REQUEST AND CONFORMANCE TO THE CITY'S CODES

Article 13, *Definitions*, of the Unified Development Code (UDC) defines *Residential Infill in or Adjacent to an Established Subdivision* as "(t)he new development of a single-family home or duplex on an existing vacant or undeveloped parcel of land or the redevelopment of a developed parcel of land for a new single-family home or duplex within an established subdivision that is mostly or entirely built-out." An *established subdivision* is further defined in Subsection 02.03(B)(11) of Article 04, *Permissible Uses*, of the UDC as "...a subdivision that consists of five (5) or more lots, that is 90% developed, and that has been in existence for more than ten (10) years." This section goes on to require that "... (a)ll proposed residential infill housing that is located within an Established Subdivision or a lot or tract of land that is located within 50-feet of an Established Subdivision shall be required to apply for a Specific Use Permit." In this case, the subject property shares a common boundary (*i.e. the eastern property line*) with Phase 6 of the Shores North Subdivision, which was platted in 2002 and is considered to be 100% developed. Based on this adjacency the proposed home requires a Specific Use Permit (SUP).

In addition, according to Subsection 02.03(B)(11) of Article 04, *Permissible Uses*, of the UDC states that, "...the Planning and Zoning Commission and City Council shall consider the proposed size, location, and architecture of the home compared to the existing housing ... [and] (a)ll housing proposed under this section [*i.e. Residential Infill in or Adjacent to an Established Subdivision*] shall be constructed to be architecturally and visually similar or complimentary to the existing housing ..." With this being said, the proposed home is oriented toward Dalton Road and is physically separated from the established subdivision by a stand of trees and floodplain. In addition, only one (1) other home faces on to Dalton Road (*i.e. the home on Lot 1, Block A, Hodgdon Addition -- 1085 Dalton Road*) that is in a close proximity to the subject property, and both the proposed home and the existing home are built in a single-family estate style (*i.e. larger home on a larger lot*) as opposed to the more traditional suburban style of the existing homes in the Shores North Subdivision. Based on this, the traditional criteria used to compare homes in an *Established Subdivision* is not applicable in this case.

The home being proposed by the applicant has a ~7,752 SF building footprint and will incorporate a 384 SF accessory building (*i.e. labeled as pool/cabana on the site plan*). Architecturally the home will utilize a farmhouse style utilizing a HardiBoard oriented in a board-and-batten style. Asphalt shingles will be used as the primary material on the roof with metal accent roofs used on the overhangs and gables. The chimneys will be brick. The proposed home meets or exceeds all requirements of the Unified Development Code (UDC) for a home in the Single-Family Estate 1.5 (SFE-1.5) District. With this being said, the approval of this request is a discretionary decision for the City Council pending a recommendation from the Planning and Zoning Commission.

NOTIFICATIONS

On May 27, 2020, staff mailed 72 notices to property owners and occupants within 500-feet of the subject property. Staff also sent a notice to the Promenade Harbor, Rockwall Shores, and the Shores on Lake Ray Hubbard Homeowner's Associations (HOAs), which are the only HOA's or Neighborhood Organizations within 1,500-feet of the subject property participating in the Neighborhood Notification Program. Additionally, staff posted a sign on the subject property, and advertised the public hearings in the Rockwall Herald Banner as required by the Unified Development Code (UDC). At the time this report was drafted, staff had received three (3) notices in favor of the applicant's request.

CONDITIONS OF APPROVAL

If the Planning and Zoning Commission chooses to recommend approval of the applicant's request for a Specific Use Permit (SUP) to construct a single-family home as a *Residential Infill within an Established Subdivision*, then staff would propose the following conditions of approval:

- (1) The applicant shall be responsible for maintaining compliance with the operational conditions contained in the Specific Use Permit (SUP) ordinance and which are detailed as follows:
 - (a) Development of the *Subject Property* shall generally conform to the *<u>Residential Plot Plan</u>* as depicted in *Exhibit 'B'* of the draft ordinance.
 - (b) Construction of a single-family home on the *Subject Property* shall generally conform to the *Building Elevations* depicted in *Exhibit 'C'* of the draft ordinance; and,
 - (c) Once construction of the single-family home has been completed, inspected, and accepted by the City, the Specific Use Permit (SUP) shall expire, and no further action by the property owner shall be required.
- (2) Any construction resulting from the approval of this zoning change shall conform to the requirements set forth by the Unified Development Code (UDC), the International Building Code (IBC), the Rockwall Municipal Code of Ordinances, city adopted engineering and fire codes and with all other applicable regulatory requirements administered and/or enforced by the state and federal government.

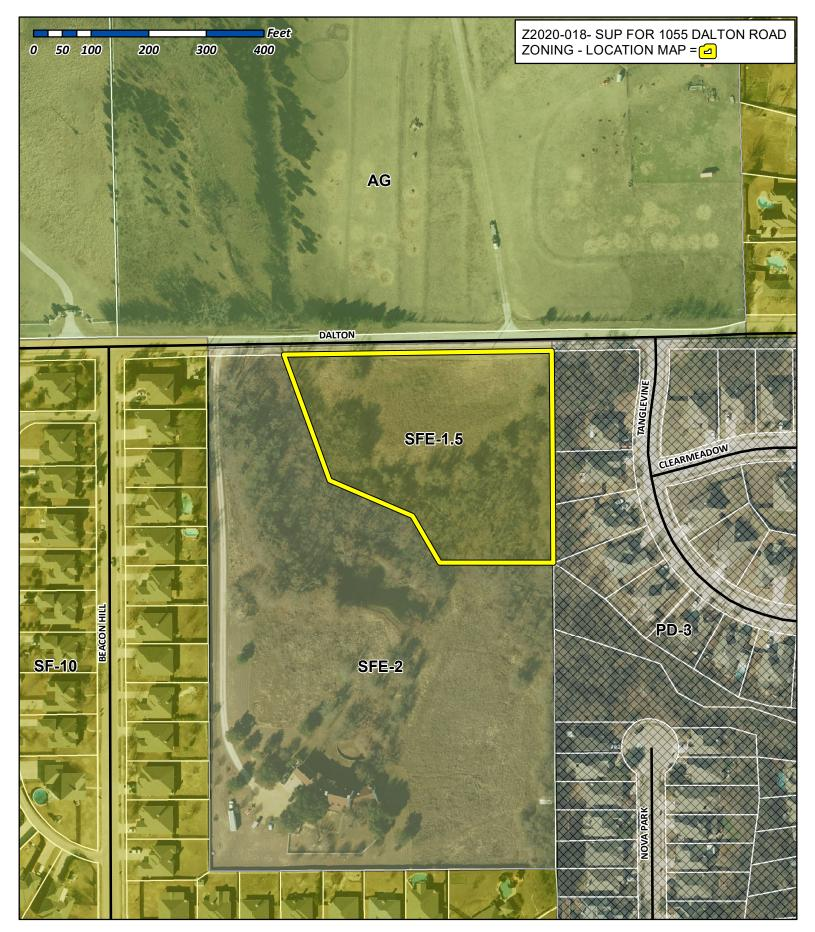
Please check the appropriate box below to indicate the type of development request (SELECT ONLY ONE BOX): Prioring Application Fees: I Master Has (\$100.00 + \$15.00 Acre) I prioring intervention of the state of		DEVELOPMEN City of Rockwall Planning and Zonin 385 S. Goliad Street Rockwall, Texas 75087	g Department		STAFF USE ONLY PLANNING & ZONING CASE NO. フレンロン (多 <u>NOTE:</u> THE APPLICATION IS NOT CONSIDERED ACCEPTED BY THE CITY UNTIL THE PLANNING DIRECTOR AND CITY ENGINEER HAVE SIGNED BELOW. DIRECTOR OF PLANNING: CITY ENGINEER:
[] Master Plat (\$100.00 + \$15.00 Acre): [] Preliminary Plat (\$200.00 + \$15.00 Acre): [] Preliminary Plat (\$200.00 + \$20.00 Acre): [] Final Plat (\$300.00 + \$20.00 Acre): [] Amendig or Minor Plats (\$150.00) [] Plat Reinstatement Request (\$100.00) Site Plan Application Fees: [] Jamendig or Minor Plats (\$250.00 + \$20.00 Acre): [] Amendig Site Plan,/Elevations/Landscaping Plan (\$100.00) Site Plan Application Fees: [] Jamendig Site Plan/Elevations/Landscaping Plan (\$100.00) PROPERTY INFORMATION [PLEASE PRINT] Address /055 DALTON Road, R	Please check the app	propriate box below to indicat	e the type of develo	pment req	equest [SELECT ONLY ONE BOX]:
Address /055 DALTON ROAD, ROCKLAVALL, TK TSOBT Subdivision HODGDEN ADDITION Lot / Block A General Location DALTON ROAD APPLOY, 4/2, MILE LUEST & T& Lowy 205 ZONING, SITE PLAN AND PLATTING INFORMATION [PLEASE PRINT] Current Zoning SIGLE FAMILY RESIDENTIAL Current Use VICANT Proposed Zoning SIGLE FAMILY RESIDENTIC Proposed Use SINGLE FAMILY (Lowe Acreage 3.03 Lots [Current] Lots [Proposed] / [] <u>SITE PLANS AND PLATS</u> : By checking this box you acknowledge that due to the passage of <u>HB3167</u> the City no longer has flexibility with regard to its approval process, and failure to address any of staff's comments by the date provided on the Development Calendar will result in the denial of your case. OWNER/APPLICANT/AGENT INFORMATION [PLEASE PRINT/CHECK THE PRIMARY CONTACT/ORIGINAL SIGNATURES ARE REQUIRED] [VIOWNER PEX - BEVERLY FITHIAN [] Applicant Contact Person REX FITHIAN COntact Person Address 653 MITHION DRIVE Address City, State & Zip POCKLANC, TH 75087 City, State & Zip Phone ZIH ZIHS ZOB PLACE ADDRESS PHONE	[] Master Plat (\$10 [] Preliminary Plat [] Final Plat (\$300.00 [] Replat (\$300.00 [] Amending or Mi [] Plat Reinstatem Site Plan Applicatio [] Site Plan (\$250.0	00.00 + \$15.00 Acre) ¹ (\$200.00 + \$15.00 Acre) ¹ (00 + \$20.00 Acre) ¹ + \$20.00 Acre) ¹ inor Plat (\$150.00) ent Request (\$100.00) In Fees: 00 + \$20.00 Acre) ¹	(\$100.00)	[] Zon [] Spec [] PD [Other A [] Tree [] Vari Notes: E in dete	pring Change (\$200.00 + \$15.00 Acre) ¹ pecific Use Permit (\$200.00 + \$15.00 Acre) ¹ D Development Plans (\$200.00 + \$15.00 Acre) ¹ Application Fees: ree Removal (\$75.00) ariance Request (\$100.00)
Address /055 DALTON ROAD, ROCKLEVALL, TK TSOBT Subdivision HODGDON ADDITION Lot / Block A General Location DALTON ROAD APPLOY, 1/2, MILE LUEST OF THE HOWY 205 ZONING, SITE PLAN AND PLATTING INFORMATION [PLEASE PRINT] Current Zoning SUBJEC FAMILY RESERVED FOR USE VICANT Proposed Zoning SubJEC FAMILY RESERVED Proposed Use SUBJECT FAMILY (Lowe Acreage 3.03 Lots [Current] / Lots [Proposed] / I <u>STE PLANS AND PLATS</u> : By checking this box you acknowledge that due to the passage of <u>HB3167</u> the City no longer has flexibility with regard to its approval process, and failure to address any of staff's comments by the date provided on the Development Calendar will result in the denial of your case. OWNER/APPLICANT/AGENT INFORMATION [PLEASE PRINT/CHECK THE PRIMARY CONTACT/ORIGINAL SIGNATURES ARE REQUIRED] [VIOWNER PEX - BEVERLY FITHIAN [] Applicant Contact Person REX FITHIAN DEVE Address City, State & Zip POCKLEVAL, TH 75087 City, State & Zip Phone ZIH ZIHS ZOB PLATS ZOB Phone	PROPERTY INFOR	MATION (PLEASE PRINT)			
Subdivision HODGDON ADDITION Lot / Block A General Location DALTON POAD APPROX, 1/2 MILE LUBST OF THE HOLY 205 ZONING, SITE PLAN AND PLATTING INFORMATION [PLEASE PRINT] Current Zoning SIJGLE FAMILY RESIDENTIAL Current Use VMCANT Proposed Zoning SALE FAMILY RESIDENTIAL Current Use SALE FAMILY (LORE Acreage 3.03 Lots [Current] / Lots [Proposed] / [] SITE PLANS AND PLATS: By checking this box you acknowledge that due to the passage of HB3167 the City no longer has flexibility with regard to its approval process, and failure to address any of staff's comments by the date provided on the Development Calendar will result in the denial of your case. OWNER/APPLICANT/AGENT INFORMATION [PLEASE PRINT/CHECK THE PRIMARY CONTACT/ORIGINAL SIGNATURES ARE REQUIRED] [MOWNER REX BEVERLY FITHIAN [] Applicant Contact Person REX FITHIAN [] Applicant Contact Person REX FITHIAN CONTACT PERSON Address G53 MILLIANT DRIVE Address City, State & Zip PLORE LUBALL, TH TSOUT City, State & Zip Phone ZIH ZIGS ZOBD PHONE			ROAD RA	Aller	ALL TK KORT
General Location DALTON ROAD APPONS, 1/2 MILE LUSEST OF THE HAVY ZOS ZONING, SITE PLAN AND PLATTING INFORMATION [PLEASE PRINT] Current Zoning S. SGLE FAMILY RESEARCH RESEARCH Current Use VMCANT Proposed Zoning SALLE FAMILY RESEARCH RESEARCH LISE SALEFAMILY (LONE Acreage 3.03 Lots [Current] / Lots [Proposed] / [] SITE PLANS AND PLATS: By checking this box you acknowledge that due to the passage of HB3167 the City no longer has flexibility with regard to its approval process, and failure to address any of staff's comments by the date provided on the Development Calendar will result in the denial of your case. OWNER/APPLICANT/AGENT INFORMATION [PLEASE PRINT/CHECK THE PRIMARY CONTACT/ORIGINAL SIGNATURES ARE REQUIRED] [V Owner REX SECURITY FITHIAN [] Applicant Contact Person REX FITHIAN [] Applicant Contact Person Address 653 MISSION DRIVE Address City, State & Zip POCKLEARCH, TH 75087 City, State & Zip Phone ZIH ZIG ZO30 Phone		1 1 1-	- /		
ZONING, SITE PLAN AND PLATTING INFORMATION [PLEASE PRINT] Current Zoning S.J.GLE FAMILY RESIDENTAL Eurrent Use VMCANT Proposed Zoning S.J.GLE FAMILY RESIDENTAL Eurrent Use VMCANT Acreage 3.03 Lots [Current] Lots [Proposed] [] SITE PLANS AND PLATS: By checking this box you acknowledge that due to the passage of HB3167 the City no longer has flexibility with regard to its approval process, and failure to address any of staff's comments by the date provided on the Development Calendar will result in the denial of your case. OWNER/APPLICANT/AGENT INFORMATION [PLEASE PRINT/CHECK THE PRIMARY CONTACT/ORIGINAL SIGNATURES ARE REQUIRED] [] MOwner [] MOwner PEX PROVERULY FITHIAN [] Applicant Contact Person Rex FITHIAN [] Applicant Contact Person Rex FITHIAN Data E Address G53 MITHION DRIVE Address City, State & Zip ProckLUALL, TH TSORT City, State & Zip Phone ZIH ZIG ZO3 Phone	Subdivision	HOUGUON AU	ALCON		Lot Block
ZONING, SITE PLAN AND PLATTING INFORMATION [PLEASE PRINT] Current Zoning S.J.GLE FAMILY RESIDENTAL Eurrent Use VMCANT Proposed Zoning S.J.GLE FAMILY RESIDENTAL Eurrent Use VMCANT Acreage 3.03 Lots [Current] Lots [Proposed] [] SITE PLANS AND PLATS: By checking this box you acknowledge that due to the passage of HB3167 the City no longer has flexibility with regard to its approval process, and failure to address any of staff's comments by the date provided on the Development Calendar will result in the denial of your case. OWNER/APPLICANT/AGENT INFORMATION [PLEASE PRINT/CHECK THE PRIMARY CONTACT/ORIGINAL SIGNATURES ARE REQUIRED] [] MOwner [] MOwner PEX PROVERULY FITHIAN [] Applicant Contact Person Rex FITHIAN [] Applicant Contact Person Rex FITHIAN Data E Address G53 MITHION DRIVE Address City, State & Zip ProckLUALL, TH TSORT City, State & Zip Phone ZIH ZIG ZO3 Phone	General Location	DALTON ROAD	APPROX 1	12 Mb	WE WEST OF THE Hary ZOS
Current Zoning SI, SGLE FAMILY RESUDENTIAL Eurrent Use VICANT Proposed Zoning SIXALE FAMILY RESUDENTIAL Eurrent Use VICANT Acreage 3.03 Lots [Current] Lots [Proposed] / SITE PLANS AND PLATS: By checking this box you acknowledge that due to the passage of <u>HB3167</u> the City no longer has flexibility with regard to its approval process, and failure to address any of staff's comments by the date provided on the Development Calendar will result in the denial of your case. OWNER/APPLICANT/AGENT INFORMATION [PLEASE PRINT/CHECK THE PRIMARY CONTACT/ORIGINAL SIGNATURES ARE REQUIRED] [VIOwner PEX BEVERLY FITHIAN [] Applicant Contact Person PEX FITHIAN Contact Person Address 653 MIGHION DRIVE Address City, State & Zip PLOCHLIAN, TH 755087 City, State & Zip Phone ZIH ZIG ZOBO Phone	ZONING SITE PLA				8
Acreage 3.03 Lots [Current] Lots [Proposed] [] SITE PLANS AND PLATS: By checking this box you acknowledge that due to the passage of HB3167 the City no longer has flexibility with regard to its approval process, and failure to address any of staff's comments by the date provided on the Development Calendar will result in the denial of your case. OWNER/APPLICANT/AGENT INFORMATION [PLEASE PRINT/CHECK THE PRIMARY CONTACT/ORIGINAL SIGNATURES ARE REQUIRED] [VOwner PEX > BEVERLY FITHAN [] Address Contact Person Rex & FITHAN Address G53 Mitshow DRIXE City, State & Zip Phone Phone Ziff Ziff Zoff Output City, State & Zip	Current Zoning	Lage Ennie	(Res Dra T		1 AM AN PT
Acreage 3.03 Lots [Current] Lots [Proposed] [] SITE PLANS AND PLATS: By checking this box you acknowledge that due to the passage of HB3167 the City no longer has flexibility with regard to its approval process, and failure to address any of staff's comments by the date provided on the Development Calendar will result in the denial of your case. OWNER/APPLICANT/AGENT INFORMATION [PLEASE PRINT/CHECK THE PRIMARY CONTACT/ORIGINAL SIGNATURES ARE REQUIRED] [VOwner PEX > BEVERLY FITHAN [] Address Contact Person Rex & FITHAN Address G53 Mitshow DRIXE City, State & Zip Phone Phone Ziff Ziff Zoff Output City, State & Zip	Current Zoning	Jour Penno	g marians.		int use Victory (
Acreage 3.03 Lots [Current] Lots [Proposed] [] SITE PLANS AND PLATS: By checking this box you acknowledge that due to the passage of HB3167 the City no longer has flexibility with regard to its approval process, and failure to address any of staff's comments by the date provided on the Development Calendar will result in the denial of your case. OWNER/APPLICANT/AGENT INFORMATION [PLEASE PRINT/CHECK THE PRIMARY CONTACT/ORIGINAL SIGNATURES ARE REQUIRED] [VOwner PEX > BEVERLY FITHAN [] Address Contact Person Rex & FITHAN Address G53 Mitshow DRIXE City, State & Zip Phone Phone Ziff Ziff Zoff Output City, State & Zip	ProposedZoning 🧉	TALE FAULLY F	ES DOSTAL	- Proposed	ed Use Specific family flome
process, and failure to address any of staff's comments by the date provided on the Development Calendar will result in the denial of your case. OWNER/APPLICANT/AGENT INFORMATION [PLEASE PRINT/CHECK THE PRIMARY CONTACT/ORIGINAL SIGNATURES ARE REQUIRED] [VIOwner PEX=BEVERLY FITHIAN [] Applicant Contact Person PEX FITHIAN Contact Person Address 653 Mithical DRIVE Address City, State & Zip Phone ZIA ZIA ZOBO Phone		3.03		l	
[VOwner PEX-BEVERLY FITHIAN [] Applicant Contact Person REX FITHIAN Contact Person Address 653 Mithical DRIVE Address City, State & Zip Phone ZIG ZIG ZOBO Phone	[] <u>SITE PLANS AND P</u> process, and failure	LATS: By checking this box you ackr to address any of staff's comments i	nowledge that due to th by the date provided on t	e passage of the Developm	of <u>HB3167</u> the City no longer has flexibility with regard to its approval oment Calendar will result in the denial of your case.
[VOwner PEX-BEVERLY FITHIAN [] Applicant Contact Person REX FITHIAN Contact Person Address 653 Mithical DRIVE Address City, State & Zip Phone ZIG ZIG ZOBO Phone	OWNER/APPLICA	NT/AGENT INFORMATIO	ON [PLEASE PRINT/CHI	ECK THE PRIN	IMARY CONTACT/ORIGINAL SIGNATURES ARE REQUIRED
Contact Person Address City, State & Zip Phone ZIG ZIG ZOBO Contact Person Address Contact Person Address Contact Person Address Contact Person Address Address Phone Difference Phone City, State & Zip Phone City, State & Zip Phone	[V Owner]	LEX-BEVERLY 1	FITHIAN		
City, State & Zip Phone ZIG ZIG ZOBO Phone	•			Contact Pe	Person
Phone Z14 Z15 Z030 Phone	Address	653 Mission DR	1 VE	Add	ddress
THE ARE SPECIAL ANT				• •	

NOTARY VERIFICATION [REQUIRED]

NOTARY VERIFICATION [REQUIRED] Before me, the undersigned authority, on this day personally appeared Rex Fithian / Beverly Fithig Owner] the undersigned, who stated the information on this application to be true and certified the following:

"I hereby certify that I am the owner for the purpose of this application; all information submitted herein is true and correct; and the application fee of \$, to cover the cost of this application, has been paid to the City of Rockwall on this the 13 day of $\cancel{20}$, 20 $\cancel{20}$. By signing this application, I agree that the City of Rockwall (i.e. "City") is authorized and permitted to provide information contained within this application to the public. The City is also authorized and permitted to reproduce any copyrighted information submitted in conjunction with this application, if such reproduction is associated or in response to a request for public information

injointation.	
Given under my hand and seal of office on this the 13 day of Muy , 2020 .	THERESAL MOSS
Owner's Signature Man Beverly fittin	Comm. Expires 12-08-2020
Notary Public in and for the State of Texas They esa & Mon	My Commission Expires 12-08-2020
DEVELOPMENT APPLICATION	





City of Rockwall

Planning & Zoning Department 385 S. Goliad Street Rockwall, Texas 75032 (P): (972) 771-7745 (W): www.rockwall.com The City of Rockwall GIS maps are continually under development and therefore subject to change without notice. While we endeavor to provide timely and accurate information, we make no guarantees. The City of Rockwall makes no warranty, express or implied, including warranties of merchantability and fitness for a particular purpose. Use of the information is the sole responsibility of the user.

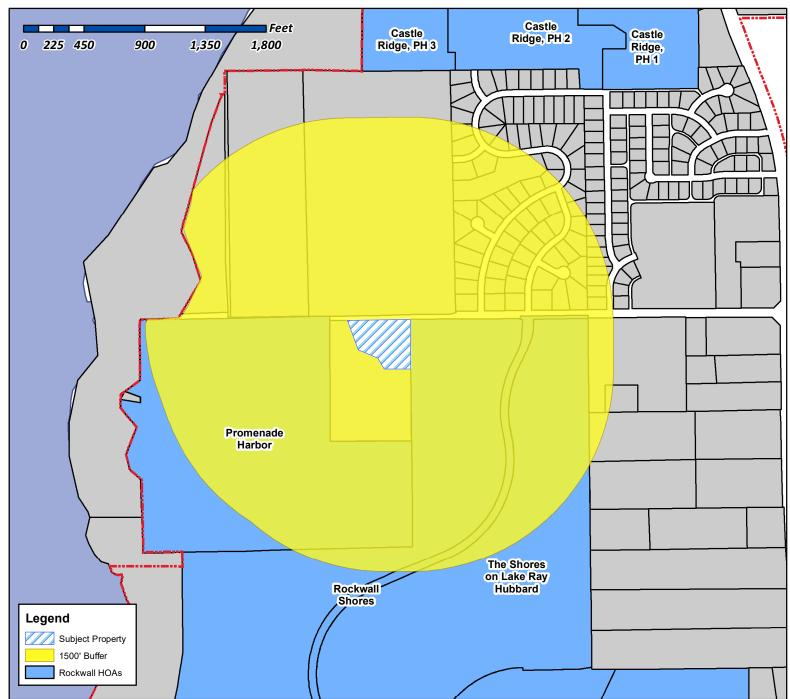


City of Rockwall



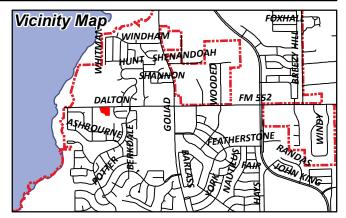
Planning & Zoning Department 385 S. Goliad Street Rockwall, Texas 75087 (P): (972) 771-7745 (W): www.rockwall.com The City of Rockwall GIS maps are continually under development and therefore subject to change without notice. While we endeavor to provide timely and accurate information, we make no guarantees. The City of Rockwall makes no warranty, express or implied, including warranties of merchantability and fitness for a particular purpose. Use of the information is the sole responsibility of the user.





Case Number:Z2020-018Case Name:SUP for 1055 Dalton RdCase Type:Specific Use PermitZoning:Single-Family Estates 1.5 (SFE-1.5)DistrictDistrictCase Address:1055 Dalton Road

Date Created: 5/17/2020 For Questions on this Case Call (972) 771-7745



From:	Gamez, Angelica
Cc:	<u>Miller, Ryan; Gonzales, David</u>
Subject:	Neighborhood Notification Program
Date:	Wednesday, May 20, 2020 11:45:31 AM
Attachments:	HOA Map (05.14.2020).pdf PUBLIC NOTICE.PDF

HOA/Neighborhood Association Representative:

Per your participation in the <u>Neighborhood Notification Program</u>, you are receiving this notice to inform your organization that a zoning case has been filed with the City of Rockwall that is located within 1,500-feet of the boundaries of your neighborhood. As the contact listed for your organization, you are encouraged to share this information with the residents of your subdivision. Please find the attached map detailing the property requesting to be rezoned in relation to your subdivision boundaries. Additionally, below is the summary of the zoning case that will be published in the Rockwall Herald Banner on <u>May 29, 2020</u>. The Planning and Zoning Commission will hold a public hearing on <u>Tuesday</u>, June 9, 2020 at 6:00 PM, and the City Council will hold a public hearing on <u>Monday</u>, June 15, 2020 at 6:00 PM. Both hearings will take place at 6:00 PM at City Hall, 385 S. Goliad, Rockwall, TX 75087.

All interested parties are encouraged to submit public comments via email to <u>Planning@rockwall.com</u> at least 30 minutes in advance of the meeting. Please include your name, address, and the case number your comments are referring to. These comments will be read into the record during each of the public hearings. Additional information on all current development cases can be found on the City's website:

https://sites.google.com/site/rockwallplanning/development/development-cases.

Z2020-018 SUP for Residential Infill for 1055 Dalton Road

Hold a public hearing to discuss and consider a request by Rex and Beverly Fithian for the approval of a <u>Specific Use Permit (SUP)</u> for Residential Infill in an Established Subdivision for the purpose of constructing a single-family home on a 3.03-acre parcel of land identified as Lot 1, Block A, Hodgdon Addition, City of Rockwall, Rockwall County, Texas, zoned Single-Family Estate 1.5 (SFE-1.5) District, addressed as 1055 Dalton Road, and take any action necessary.

Thank you,

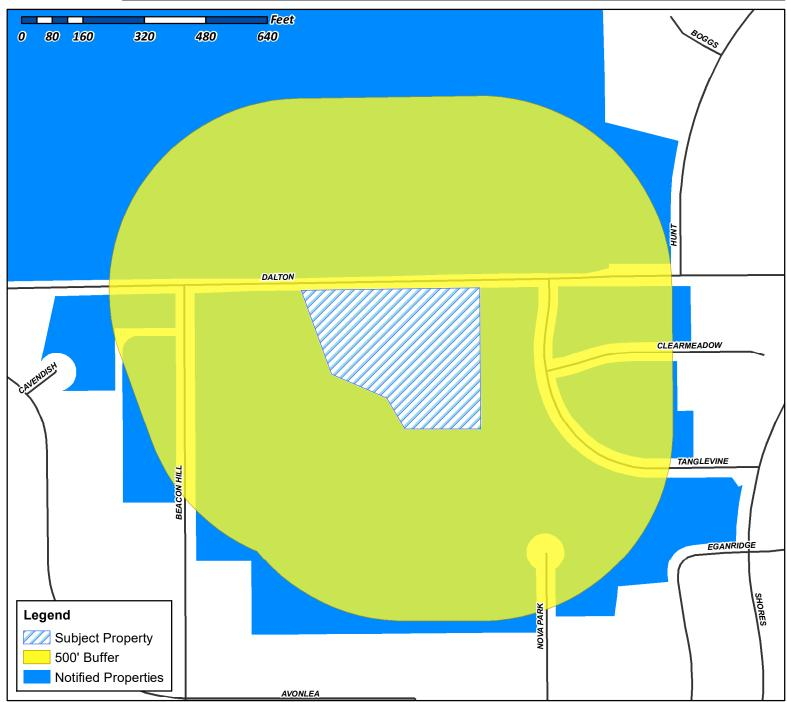
Angelíca Gamez

Planning & Zoning Coordinator City of Rockwall 972.771.7745 Office 972.772.6438 Direct http://www.rockwall.com/planning/ **City of Rockwall**



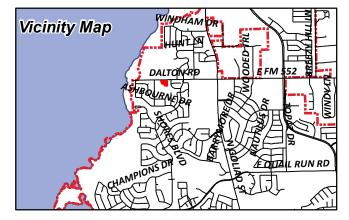
Planning & Zoning Department 385 S. Goliad Street Rockwall, Texas 75087 (P): (972) 771-7745 (W): www.rockwall.com The City of Rockwall GIS maps are continually under development and therefore subject to change without notice. While we endeavor to provide timely and accurate information, we make no guarantees. The City of Rockwall makes no warranty, express or implied, including warranties of merchantability and fitness for a particular purpose. Use of the information is the sole responsibility of the user.





Case Number:Z2020-018Case Name:SUP for 1055 Dalton RoadCase Type:Specific Use PermitZoning:Single-Family Estate 1.5 (SFE-1.5)DistrictDistrictCase Address:1055 Dalton Road

Date Created: 5/17/2020 For Questions on this Case Call (972) 771-7745



CURRENT RESIDENT 1085 DALTONRD ROCKWALL, TX 75087

JESTER IRVING P & ALICE 1345 TANGLEVINE LN ROCKWALL, TX 75087

CURRENT RESIDENT **1355 TANGLEVINE** ROCKWALL, TX 75087

HEARN LESLIE **1365 TANGLEVINE DR** ROCKWALL, TX 75087

CURRENT RESIDENT 1375 CLEARMEADOW ROCKWALL, TX 75087

NEECE DAVID W SR & LYNNE MARIE 1390 TANGLEVINE LN ROCKWALL, TX 75087

WILSON ANDREW AND CARRI 1400 TANGLEVINE LANE ROCKWALL, TX 75087

COFFMAN THOMAS E & LINDA DARNELL 1431 COASTAL DR ROCKWALL, TX 75087

WILLIS MICHAEL & LISA 1750 DALTON RD ROCKWALL, TX 75087

PARKS NADINE R 2701 NOVA PARK CT ROCKWALL, TX 75087 WALKER LEONARD A JR & TRESSIA Y **1340 TANGLEVINE LN** ROCKWALL, TX 75087

> CURRENT RESIDENT 1350 CLEARMEADOW ROCKWALL, TX 75087

SAMPLES CHRISTINA ELISE **1360 TANGLEVINE LN** ROCKWALL, TX 75087

VANDERVER WES A & SARA A 1370 CLEAR MEADOW COURT ROCKWALL, TX 75087

1380 TANGLEVINE LANE ROCKWALL, TX 75087

GREGORY MAYO HOWARD 1395 CLEAR MEADOW CT ROCKWALL, TX 75087

> BRINKLEY JESSE K 1410 TANGLEVINE DR

1440 TANGLEVINE ROCKWALL, TX 75087

ALVES SAMUEL 2080 BERKDALE LN ROCKWALL, TX 75087

THOMAS PATIENCE AND JAMES 2710 NOVA PARK ROCKWALL, TX 75087

CURRENT RESIDENT 1345 CLEARMEADOW ROCKWALL, TX 75087

SANDERS BRIAN PETER AND CASSANDRA ALICE 1355 CLEAR MEADOW CT ROCKWALL, TX 75087

> CURRENT RESIDENT 1365 CLEARMEADOW ROCKWALL, TX 75087

SAENZ SANDRA AND ADRIAN **1370 TANGLEVINE LANE** ROCKWALL, TX 75087

> CURRENT RESIDENT 1385 TANGLEVINE ROCKWALL, TX 75087

> CURRENT RESIDENT **1395 TANGLEVINE** ROCKWALL, TX 75087

SHOLTIS EUGENE J JR AND SHANNON L 1420 TANGLEVINE LN ROCKWALL, TX 75087

CLARK CHARLES L & SANDRA J TRUSTEES CHARLES L & SANDRA J CLARK FAMILY TRUST **1739 MORLEY STREET** SIMI VALLEY, CA 93065

> LANGSTON TIFFINI S 215 HARRIS COVE LONGVIEW, TX 75605

MICHIE JOHN D & PHYLLIS R 2711 NOVA PARK CT ROCKWALL, TX 75087

ROCKWALL, TX 75087

CURRENT RESIDENT

LANGFORD JAMES GORDON

HOWARD STEPHANIE RAMAGE AND

IZAK MARY L 2720 NOVA PARK CT ROCKWALL, TX 75087

NIEBUR ALAN R & COURTNEY 2731 EGANRIDGE LN ROCKWALL, TX 75087

> NABI HOSNI A & LYNN 2740 NOVA PARK CT ROCKWALL, TX 75087

CURRENT RESIDENT 2760 BEACON HILL ROCKWALL, TX 75087

THOMPSON DONALD AND MARY 2775 BEACON HILL DR ROCKWALL, TX 75087

> CURRENT RESIDENT 2790 BEACON HILL ROCKWALL, TX 75087

CURRENT RESIDENT 2805 BEACON HILL ROCKWALL, TX 75087

WALKER DONALD H 2815 BEACON HILL DR ROCKWALL, TX 75087

JOHNSON DAVID J 2825 BEACON HILL DR ROCKWALL, TX 75087

AMH 2015-2 BORROWER LLC 30601 AGOURA RD SUITE 200 AGOURA HILLS, CA 91301

DIANE SAUTUCCI DEWBERRY LIVING TRUST **DIANE S DEWBERRY - TRUSTEE** 2721 NOVA PARK CT ROCKWALL, TX 75087

> **DELLA FRANK E II** 2731 NOVA PARK COURT ROCKWALL, TX 75087

WOODDELL SCOTT W AND DEBBIE L 2741 NOVA PARK CT ROCKWALL, TX 75087

> SCHAFFHAUSER SUSAN K 2765 BEACON HILL DR ROCKWALL, TX 75087

BARBARA J 2780 BEACON HILL DR ROCKWALL, TX 75087

CURRENT RESIDENT 2795 BEACON HILL ROCKWALL, TX 75087

2810 BEACON HILL ROCKWALL, TX 75087

HOLBROOK SANDRA 2820 BEACON HILL DR ROCKWALL, TX 75087

JACOBSON KYLE AND CHLOE A REED 2830 BEACON HILL DR ROCKWALL, TX 75087

CULLINS KENNETH & HEATHER 3114 STONEY HOLLOW LANE ROCKWALL, TX 75087

SAENZ RICHARD GEORGE AND BERNADINE 2730 NOVA PARK CT ROCKWALL, TX 75087

> **KEEL DON E & NANCY A** 2740 BEACON HILL DR ROCKWALL, TX 75087

GRASTY RAYMOND B 2750 BEACON HILL DR ROCKWALL, TX 75087

CURRENT RESIDENT 2770 BEACON HILL ROCKWALL, TX 75087

BERGMANN KATHARINA 2785 BEACON HILL DR ROCKWALL, TX 75087

ONEILL KATHLEEN E 2800 BEACON HILL DRIVE ROCKWALL, TX 75087

MCDANIEL DAVID L & LINDA D 2810 CAVENDISH CT ROCKWALL, TX 75087

> EDWARDS SUSAN L 2820 CAVENDISH CT ROCKWALL, TX 75087

> CHIU THOMAS **301 CRESTBROOK** ROCKWALL, TX 75087

DAYMAN DENNIS & JENNIFER 519 CELLARS CT ROCKWALL, TX 75087

CURRENT RESIDENT

BRITTAIN WAYNE W &

DATTA SOURYA AND REKHA HARIHARAN 558 FLAGLER ST SAN JOSE, CA 95127

CURRENT RESIDENT 7105 HUNT LN ROCKWALL, TX 75087

ARP 2014-1 BORROWER LLC ATTN: PROPERTY TAX DEPARTMENT 30601 AGOURA ROAD SUITE 200PT AGOURA HILLS, CA 91301

HODGDON DAVID L & SUE WYCHE PO BOX 1106 ROCKWALL, TX 75087 NABORS MIKE N ETUX JULIE 7101 HUNT LN ROCKWALL, TX 75087

CSH 2016-2 BORROWER LLC 8665 EAST HARTFORD DR SUITE 200 SCOTTSDALE, AZ 85255

ESB PRIVATE TRUST C/O EDWARD JONES TRUST COMPANY P. O. BOX 66503 ST. LOUIS, MO 63166

> FLORES JAMES AND PATRICIA ORR FLORES PO BOX 237 ROCKWALL, TX 75087

DOWNS MICHAEL 7103 HUNT LN ROCKWALL, TX 75087

PALMIERI THERESE 970 W YELLOWJACKET LN APT 618 ROCKWALL, TX 75087

VANWINKLE DAVID T AND PATRICIA K P. O. BOX 773451 STEAMBOAT SPRINGS, CO 80477

> FLORES JAMES & PATRICIA PO BOX 992 ROCKWALL, TX 75087



To Whom It May Concern:

You are hereby notified that the City of Rockwall Planning and Zoning Commission and City Council will consider the following application:

Case No. Z2020-018: SUP for Residential Infill for 1055 Dalton Road

EMAIL: PLANNING@ROCKWALL.COM

Hold a public hearing to discuss and consider a request by Rex and Beverly Fithian for the approval of a Specific Use Permit (SUP) for Residential Infill in an Established Subdivision for the purpose of constructing a single-family home on a 3.03-acre parcel of land identified as Lot 1, Block A, Hodgdon Addition, City of Rockwall, Rockwall County, Texas, zoned Single-Family Estate 1.5 (SFE-1.5) District, addressed as 1055 Dalton Road, and take any action necessary.

For the purpose of considering the effects of such a request, the Planning and Zoning Commission will hold a public hearing on **Tuesday**, 6/9/2020 at 6:00 p.m., and the City Council will hold a public hearing on **Monday**, 6/15/2020 at 6:00 p.m. These hearings will be held in the City Council Chambers at City Hall, 385 S. Goliad Street.

As an interested property owner, you are encouraged to submit public comments via email to <u>Planning@rockwall.com</u> at least 30 minutes in advance of the meeting. Please include your name, address, and the case number your comments are referring to. Alternatively, you may fill out and return this form to:

Ryan Miller Rockwall Planning and Zoning Dept. 385 S. Goliad Street Rockwall, TX 75087

Your comments must be received by 6/15/2020 to ensure they are included in the information provided to the City Council.

Sincerely,

Ryan Miller, AICP Director of Planning & Zoning



MORE INFORMATION ON THIS CASE CAN BE FOUND ON THE CITY'S WEBSITE:

HTTPS://SITES.GOOGLE.COM/SITE/ROCKWALLPLANNING/DEVELOPMENT/DEVELOPMENT-CASES

- - PLEASE RETURN THE BELOW FORM

Case No. Z2020-018: SUP for Residential Infill for 1055 Dalton Road

Please place a check mark on the appropriate line below:

I am in favor of the request for the reasons listed below.

I am opposed to the request for the reasons listed below.

Name:		
Address:		

Tex. Loc. Gov. Code, Sec. 211.006 (d) If a proposed change to a regulation or boundary is protested in accordance with this subsection, the proposed change must receive, in order to take effect, the affirmative vote of at least three-fourths of all members of the governing body. The protest must be written and signed by the owners of at least 20 percent of either: (1) the area of the lots or land covered by the proposed change; or (2) the area of the lots or land immediately adjoining the area covered by the proposed change and extending 200 feet from that area.

PLEASE RETURN THE BELOW FORM

Case No. Z2020-018: SUP for Residential Infill for 1055 Dalton Road Please place a check mark on the appropriate line below: I am in favor of the request for the reasons listed below.

I am opposed to the request for the reasons listed below.

Name: Cullins Address: 3/14 Stoneyttollow/ 401B Country Ridge Rd

Tex. Loc. Gov. Code, Sec. 211.006 (d) If a proposed change to a regulation or boundary is protested in accordance with this subsection, the proposed change must receive, in order to take effect, the affirmative vote of at least three-fourths of all members of the governing body. The protest must be written and signed by the owners of at least 20 percent of either: (1) the area of the lots or land covered by the proposed change; or (2) the area of the lots or land immediately adjoining the area covered by the proposed change and extending 200 feet from that area.

Case No. Z2020-018: SUP for Residential Infill for 1055 Dalton Road Please place a check mark on the appropriate line below:

I am in favor of the request for the reasons listed below.

I am opposed to the request for the reasons listed below.

As is constantly collects trash. Would be nice to see Genething builton this area -

Name: Sandra Holbrook Address: 2822 Beacon Hill Dr

Tex. Loc. Gov. Code, Sec. 211.006 (d) If a proposed change to a regulation or boundary is protested in accordance with this subsection, the proposed change must receive, in order to take effect, the affirmative vote of at least three-fourths of all members of the governing body. The protest must be written and signed by the owners of at least 20 percent of either: (1) the area of the lots or land covered by the proposed change; or (2) the area of the lots or land immediately adjoining the area covered by the proposed change and extending 200 feet from that area.

DI EACE DETHION THE BELOW EODY

Case No. 72020-018: SLIP for Residential Infill for 1055 Dalton Road Please place a check mark on the appropriate line below: I am in favor of the request for the reasons listed below.

I am opposed to the request for the reasons listed below.

Name: Andrew & Carri Wilson Address: 1400 Tangievine Dr. Rockwall 75087

Tex. Loc. Gov. Code, Sec. 211.006 (d) If a proposed change to a regulation or boundary is protested in accordance with this subsection, the proposed change must receive, in order to take effect, the affirmative vote of at least three-fourths of all members of the governing body. The protest must be written and signed by the owners of at least 20 percent of either: (1) the area of the lots or land covered by the proposed change; or (2) the area of the lots or land immediately adjoining the area covered by the proposed change and extending 200 feet from that area.

2020 Notice of Appraised Value

Property ID: 94334

Legal Acres:

Ownership %: 100.00

Owner ID: 1097351 EFile PIN: zjVtAduMEgbS

GEO ID: S3984-000A-0001-00-0R

Legal: HODGDON ADDITION, BLOCK A, LOT 1

Situs: DALTON RD ROCKWALL, TX 75087

Do Not Pay From This Notice

ROCKWALL CENTRAL APPRAISAL DISTRICT 841 JUSTIN ROAD ROCKWALL, TX 75087

Phone: 972-771-2034 Fax: 972-771-6871

DATE OF NOTICE: April 15, 2020

Dear Property Owner,

We have appraised the property listed above for the tax year 2020. As of January 1, our appraisal is outlined below.

Ap	praisal Information		Last Year	r - 2019		Proposed - 2020		
Improvements (Structures / Buildi	ngs. etc.) Market Value				0	0		
Market Value of Non Ag/Timber L	and				157.5	30	262.700	
Market Value of Ag/Timber Land						0	0	
Market Value of Personal Propert	y/Minerals					0	0	
Total Market Value					157,5	50	262,700	
Productivity Value of Ag/Timber L	and					0	0	
Appraised Value		157,560			262,700			
Homestead Cap Value excluding				0	0			
Exemptions (DV - Disabled Vet,	ver 65)							
2019 2019		2020	2020	2020	2019	2020	E V	

2019 Exemption Amount	2019 Taxable Value	Taxing Unit	2020 Proposed Assessed Value	2020 Exemption Amount	2020 Taxable Value	2019 Tax Rate	2020 Estimated Taxes	FreezeYear and Tax Ceiling
0	157,560	CITY OF ROCKWALL	262.700	0	262 700	0.387900	1,019.02	
0	157 560	ROCKWALL COUNTY	262,700	0	262.700	0 325000	853.78	
0	157.560	ROCKWALL ISD	262,700	0	262.700	1 350000	3.546.45	

DO NOT PAY FROM THIS NOTICE Total Estimated

Total Estimated Tax: \$5.419.25

"The Texas Legislature does not set the amount of your local taxes. Your property tax burden is decided by your locally elected officials, and all inquiries concerning your taxes should be directed to those officials."

"Your residence homestead is protected from future appraisal value increases in excess of 10% per year from the date of the last appraisal PLUS the value of any new improvements. Any property previously omitted from the appraisal will be added as allowed by Section 25.21 of the Texas Property Tax Code. The above tax estimates use last year's tax rates for the taxing units shown. The governing body of each unit (school board, county commissioners, and so forth) decides whether property taxes increase. The appraisal district only determines your property's value. The taxing units will set tax rates later this year. If you wish to appeal, you must file a WRITTEN protest with the ARB by the deadline date:

** If you are age 65 or older and received the \$10,000 school tax exemption on your home last year from the school listed above, your school taxes for this year will not be higher than when you first received the exemption on your home. If you are disabled and received the \$10,000 school tax exemption on your home last year from the school listed above, your school taxes for this year will not be higher than the 2003 taxes or the first year you received the exemption, whichever is later. If your county, city, or junior college has approved a limitation on your taxes in the preceding year, your county, city, or junior college taxes will not be higher than the first year your county, city, or junior college approved the limitation or the first year you qualified for the limitation. If you improved your property (by adding rooms or buildings) your school, county, city, or junior college celling may increase for these improvements. If you are a surviving spouse age 55 or older of a person that qualified for the age 65 or older exemption, you may retain the school, county, city, or junior college tax ceiling.

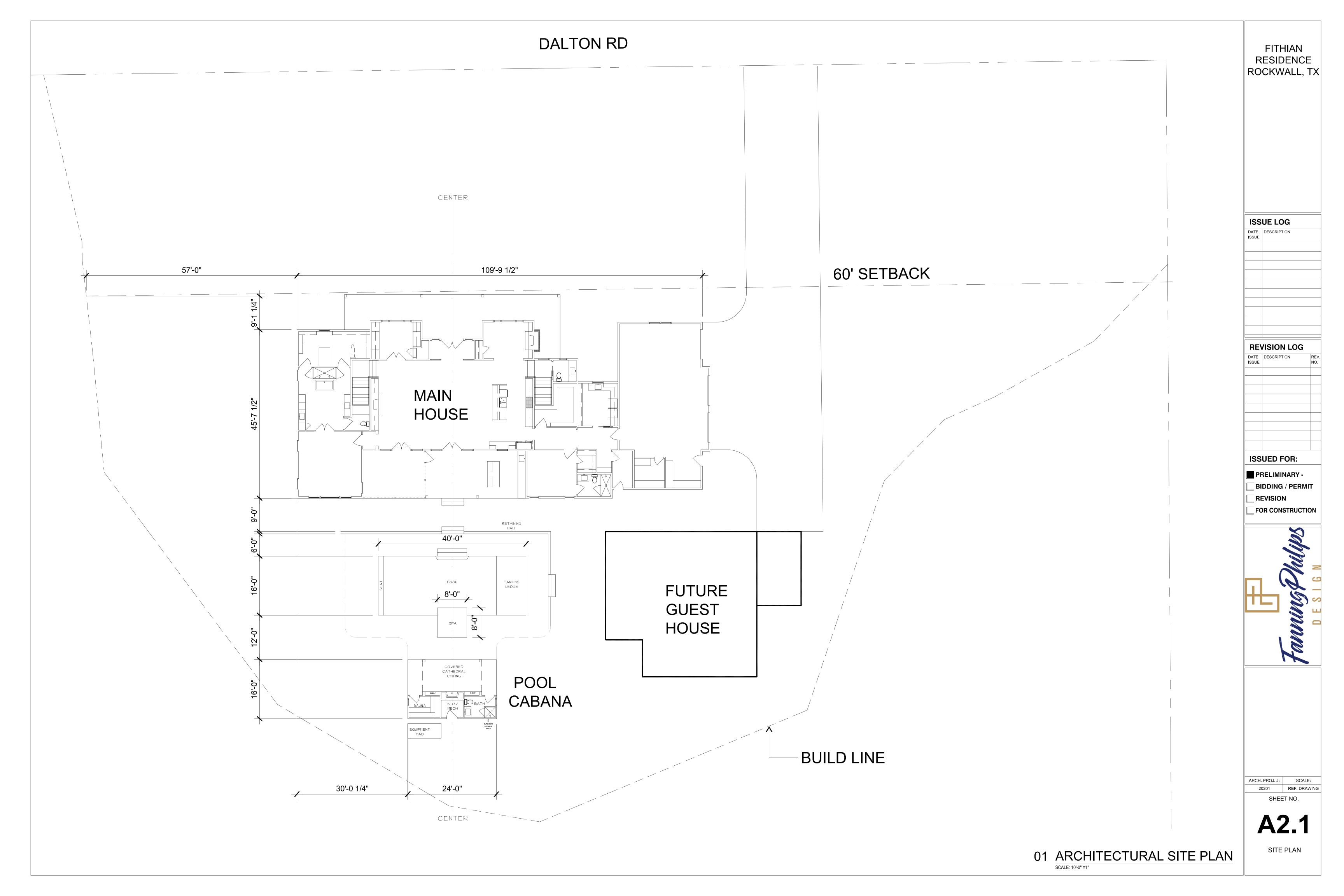
Contact the appraisal office if you disagree with this year's proposed value for your property or if you have any concerns with the property description or address information. If the issue cannot be resolved, you have the right to appeal to the Appraisal Review Board (ARB).

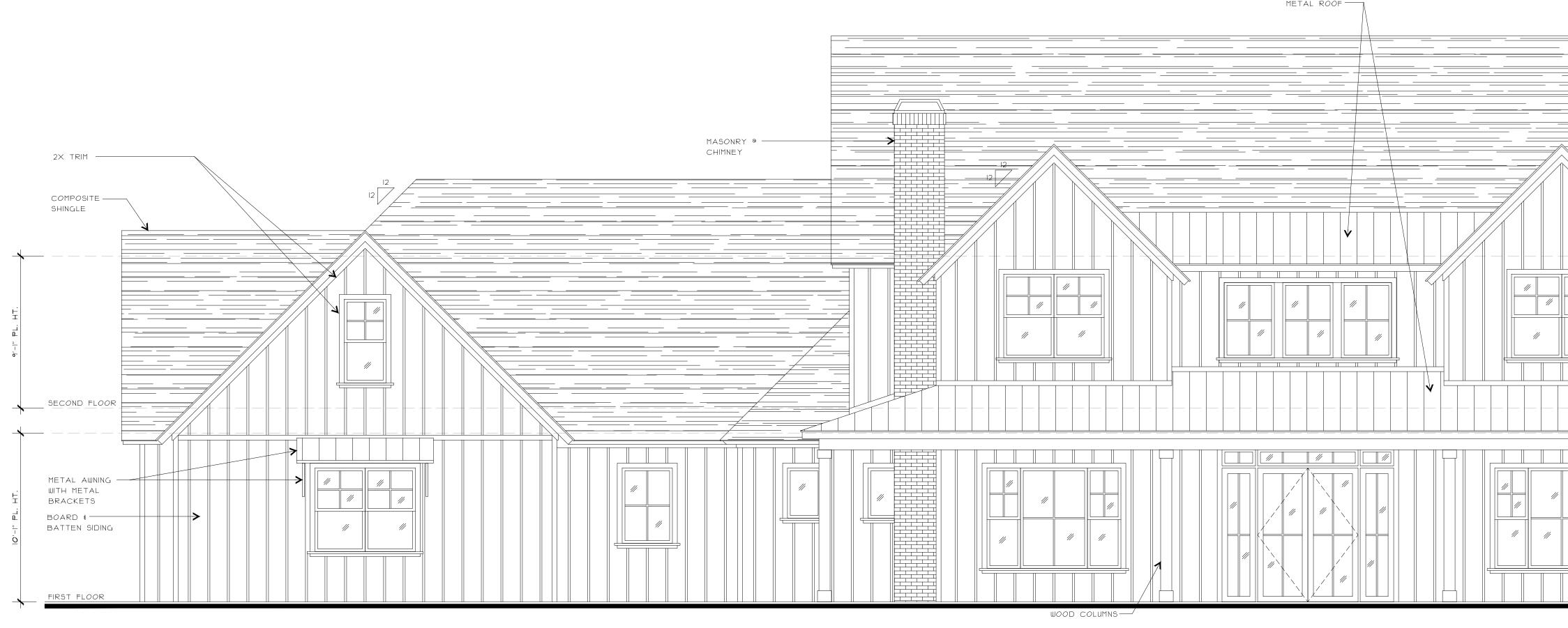
Deadline for filing a protest: Location of Hearings: ARB will begin hearings: May 15, 2020 841 JUSTIN ROAD, ROCKWALL, TX 75087 May 18, 2020

A PROTEST FORM to send to the Appraisal District Office is on the back of this notice. if you intend to appear and present evidence before the ARB. A protest is sufficient if it includes the protesting property owner, account number, property address and reason for protesting. The ARB will notify you of the date, time, and place of your scheduled hearing. Enclosed, also, is information to help you in preparing your protest.

If you have any questions or need more information, please contact the appraisal district office at 972-771-2034 or at the address shown above. Sincerely.

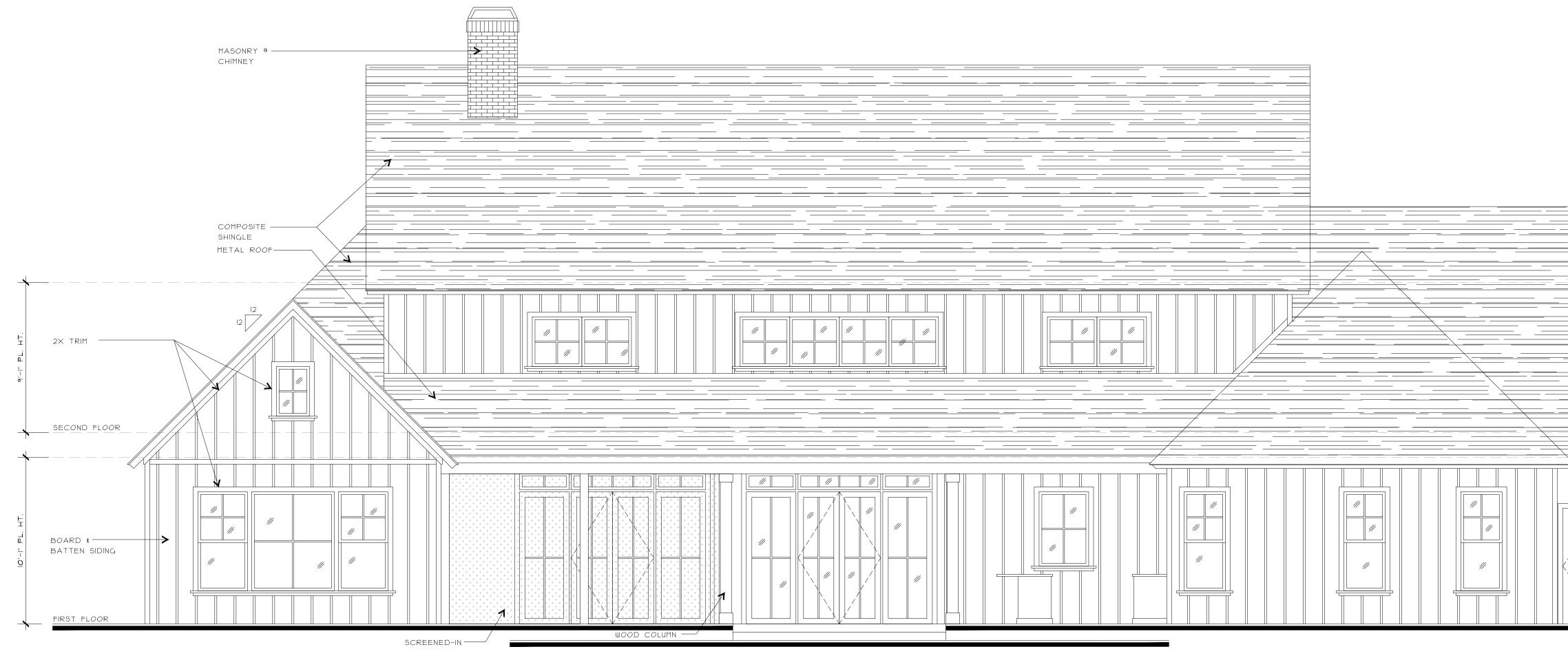
Chief Appraiser

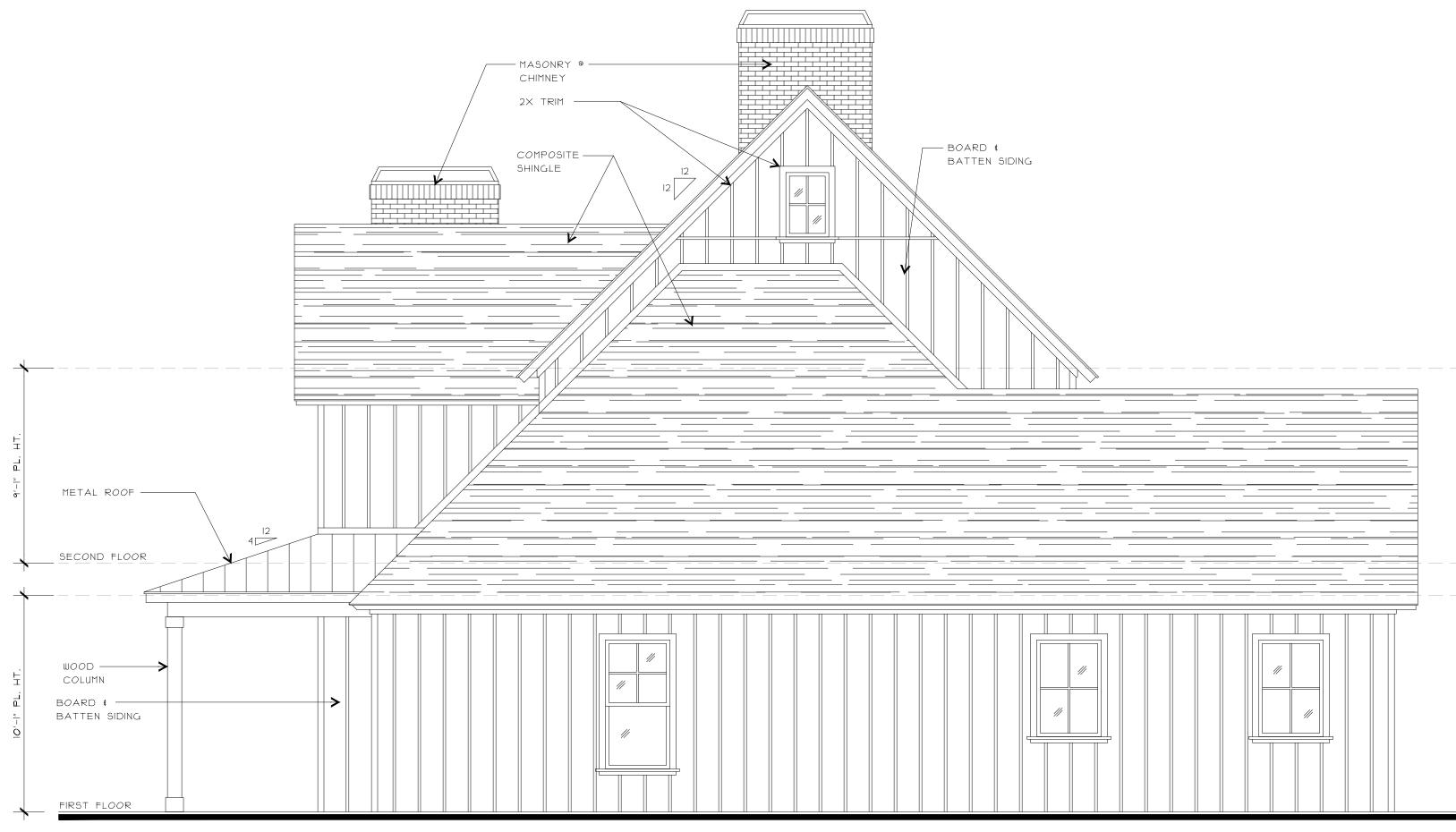






SCALE: 1/4"=1'-0"



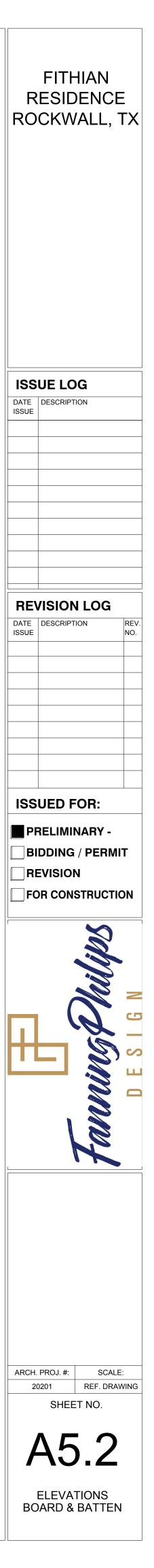


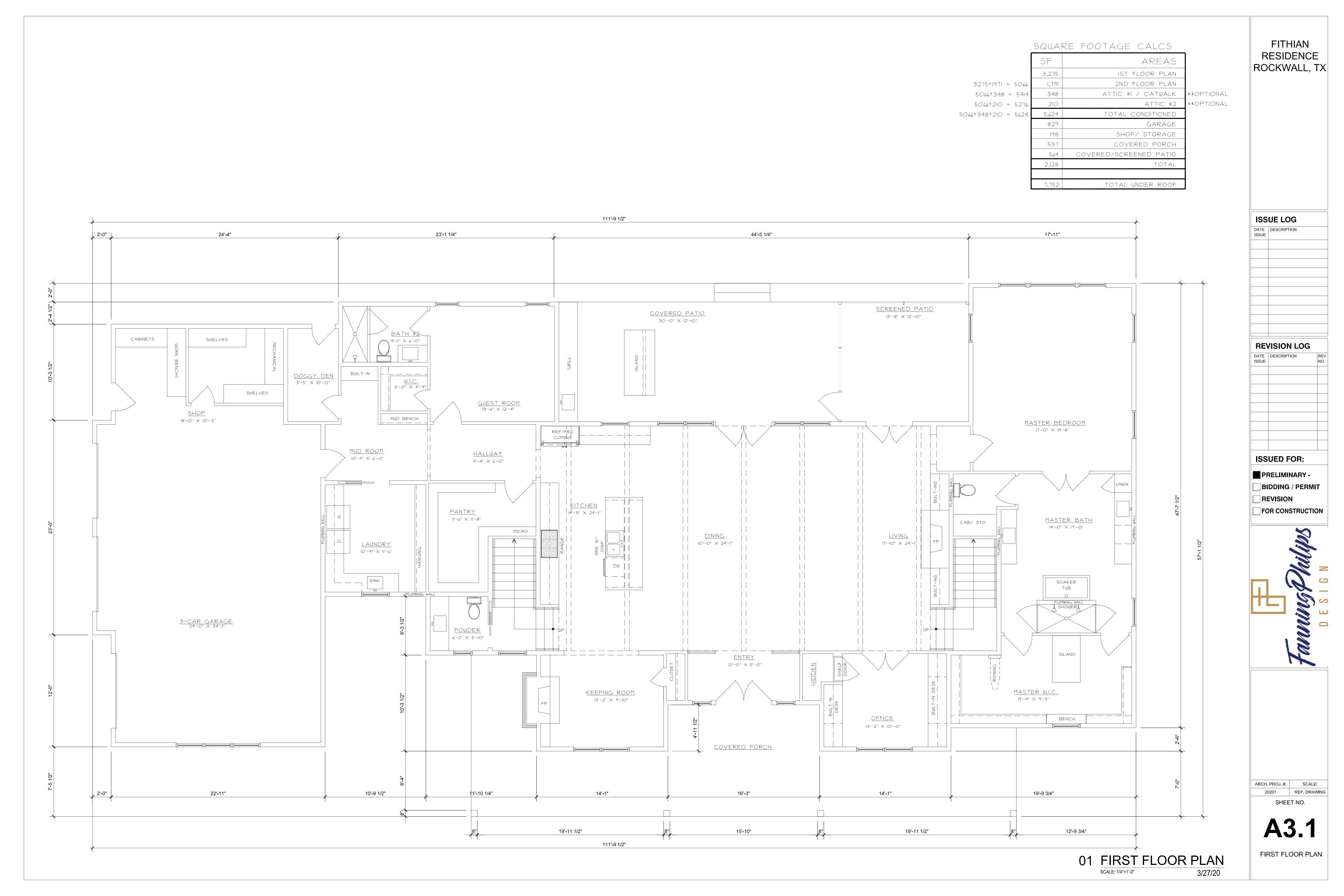
02 WEST ELEVATION SCALE: 1/4"=1'-0"

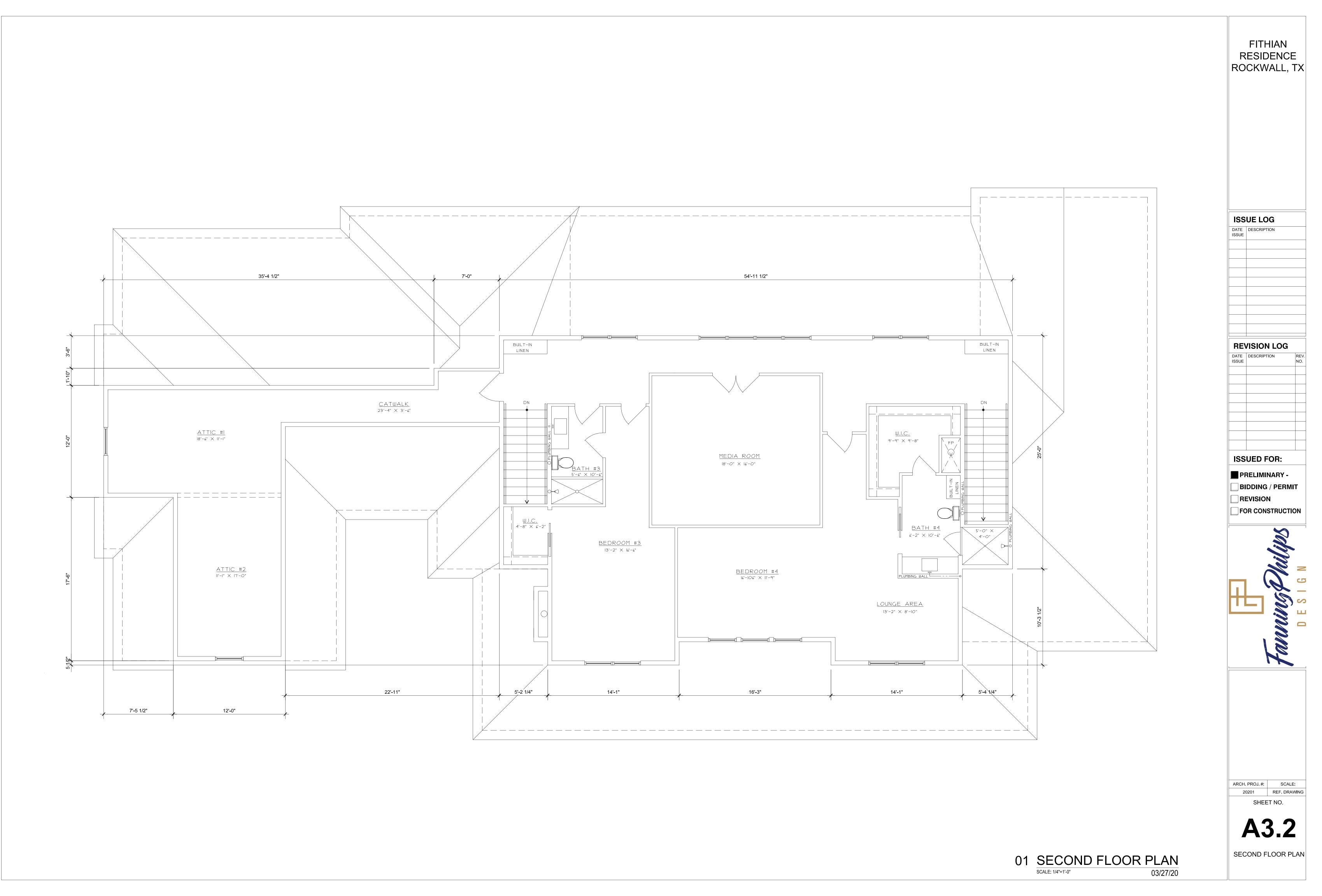
12

01 SOUTH ELEVATION

SCALE: 1/4"=1'-0"







CITY OF ROCKWALL

ORDINANCE NO. 20-XX

SPECIFIC USE PERMIT NO. S-2XX

AN ORDINANCE OF THE CITY COUNCIL OF THE CITY OF ROCKWALL, TEXAS, AMENDING THE UNIFIED DEVELOPMENT CODE (UDC) [ORDINANCE NO. 20-02] OF THE CITY OF ROCKWALL, ROCKWALL COUNTY, TEXAS, AS PREVIOUSLY AMENDED, SO AS TO GRANT A SPECIFIC USE PERMIT (SUP) FOR RESIDENTIAL INFILL IN AN ESTABLISHED SUBDIVISION TO ALLOW THE CONSTRUCTION OF A SINGLE-FAMILY HOME ON A 3.03-ACRE PARCEL OF LAND, **IDENTIFIED AS LOT 1, BLOCK A, HODGDON ADDITION, CITY** OF ROCKWALL, ROCKWALL COUNTY, TEXAS; AND MORE SPECIFICALLY DESCRIBED AND DEPICTED IN EXHIBIT 'A' OF THIS ORDINANCE; PROVIDING FOR SPECIAL CONDITIONS; PROVIDING FOR A PENALTY OF FINE NOT TO EXCEED THE SUM OF TWO THOUSAND DOLLARS (\$2.000.00) FOR EACH OFFENSE; PROVIDING FOR A SEVERABILITY CLAUSE: PROVIDING FOR A REPEALER CLAUSE: PROVIDING FOR AN EFFECTIVE DATE.

WHEREAS, the City has received a request from Rex and Beverly Fithian for the approval of a Specific Use Permit (SUP) for *Residential Infill in an Established Subdivision* to allow the construction of a single-family home on a 3.03-acre parcel of land being described as Lot 1, Block A, Hodgdon Addition, City of Rockwall, Rockwall County, Texas, zoned Single-Family Estate 1.5 (SFE-1.5) District, addressed as 1055 Dalton Road, and being more specifically described and depicted in Exhibit 'A' of this ordinance, which herein after shall be referred to as the Subject Property and incorporated by reference herein; and

WHEREAS, the Planning and Zoning Commission of the City of Rockwall and the governing body of the City of Rockwall, in compliance with the laws of the State of Texas and the ordinances of the City of Rockwall, have given the requisite notices by publication and otherwise, and have held public hearings and afforded a full and fair hearing to all property owners generally, and to all persons interested in and situated in the affected area and in the vicinity thereof, the governing body in the exercise of its legislative discretion has concluded that the Unified Development Code (UDC) [Ordinance No. 20-02] of the City of Rockwall should be amended as follows:

NOW, THEREFORE, BE IT ORDAINED by the City Council of the City of Rockwall, Texas;

SECTION 1. That the Unified Development Code (UDC) [Ordinance No. 20-02] of the City of Rockwall, as heretofore amended, be and the same is hereby amended so as to grant a Specific Use Permit (SUP) for *Residential Infill in an Established Subdivision* to allow the construction of a single-family home in an established subdivision in accordance with Article 04, *Permissible Uses*, the Unified Development Code (UDC) [Ordinance No. 20-02] on the Subject Property; and,

SECTION 2. That the Specific Use Permit (SUP) shall be subject to the requirements set forth in Subsection 03.01, *General Residential District Standards*, and Subsection 03.02, *Single-Family Estate 1.5 (SFE-1.5) District*, of Article 05, *District Development Standards*, of the Unified Development Code (UDC) [Ordinance No. 20-02] -- as heretofore amended and may be amended

Z2020-018: SUP for 1055 Dalton Road Ordinance No. 20-XX; SUP # S-2XX *in the futu*re -- and the following conditions:

2.1 OPERATIONAL CONDITIONS

The following conditions pertain to the construction of a single-family home on the *Subject Property* and conformance to these operational conditions are required:

- 1) The development of the *Subject Property* shall generally conform to the <u>Residential Plot Plan</u> as depicted in *Exhibit 'B'* of this ordinance.
- 2) The construction of a single-family home on the *Subject Property* shall generally conform to the *Building Elevations* depicted in *Exhibit 'C'* of this ordinance; and,
- Once construction of the single-family home has been completed, inspected, and accepted by the City, this Specific Use Permit (SUP) shall expire, and no further action by the property owner shall be required.

2.2 COMPLIANCE

Approval of this ordinance in accordance with Subsection 02.02, *Specific Use Permits (SUP)* of Article 11, *Development Applications and Review Procedures*, of the Unified Development Code (UDC) will require the *Subject Property* to comply with the following:

 Upon obtaining a Building Permit, should the contractor operating under the guidelines of this ordinance fail to meet the minimum operational requirements set forth herein and outlined in the Unified Development Code (UDC), the City may (*after proper notice*) initiate proceedings to revoke the Specific Use Permit (SUP) in accordance with Subsection 02.02(F), *Revocation*, of Article 11, *Development Applications and Revision Procedures*, of the Unified Development Code (UDC) [Ordinance No. 20-02].

SECTION 3. That the official zoning map of the City be corrected to reflect the changes in zoning described herein.

SECTION 4. That all ordinances of the City of Rockwall in conflict with the provisions of this ordinance be, and the same are hereby repealed to the extent of that conflict.

SECTION 5. Any person, firm, or corporation violating any of the provisions of this ordinance shall be deemed guilty of a misdemeanor and upon conviction shall be punished by a penalty of fine not to exceed the sum of *TWO THOUSAND DOLLARS (\$2,000.00)* for each offence and each and every day such offense shall continue shall be deemed to constitute a separate offense.

SECTION 6. If any section or provision of this ordinance or the application of that section or provision to any person, firm, corporation, situation or circumstance is for any reason judged invalid, the adjudication shall not affect any other section or provision of this ordinance or the application of any other section or provision to any other person, firm, corporation, situation or circumstance, and the City Council declares that it would have adopted the valid portions and applications of the ordinance without the invalid parts and to this end the provisions of this ordinance shall remain in full force and effect.

SECTION 7. That this ordinance shall take effect immediately from and after its passage.

PASSED AND APPROVED BY THE CITY COUNCIL OF THE CITY OF ROCKWALL, TEXAS, THIS THE 6^{TH} DAY OF JULY, 2020.

	Jim Pruit	tt, <i>Mayor</i>
ATTEST:		
Kristy Cole, City Secretary		
APPROVED AS TO FORM:		
Frank J. Garza, City Attorney		
1 st Reading: <u>June 15, 2020</u>		
2 nd Reading: <u>July 6, 2020</u>		
Z2020-018: SUP for 1055 Dalton Road Ordinance No. 20- <mark>XX</mark> ; SUP # S-2 <mark>XX</mark>	Page 3	City of Rockwall, Texas

Exhibit 'A' Location Map

<u>Address:</u> 1055 Dalton Road <u>Legal Description:</u> Lot 1, Block A, Hodgdon Addition



Z2020-018: SUP for 1055 Dalton Road Ordinance No. 20-XX; SUP # S-2XX Exhibit 'B': Residential Plot Plan


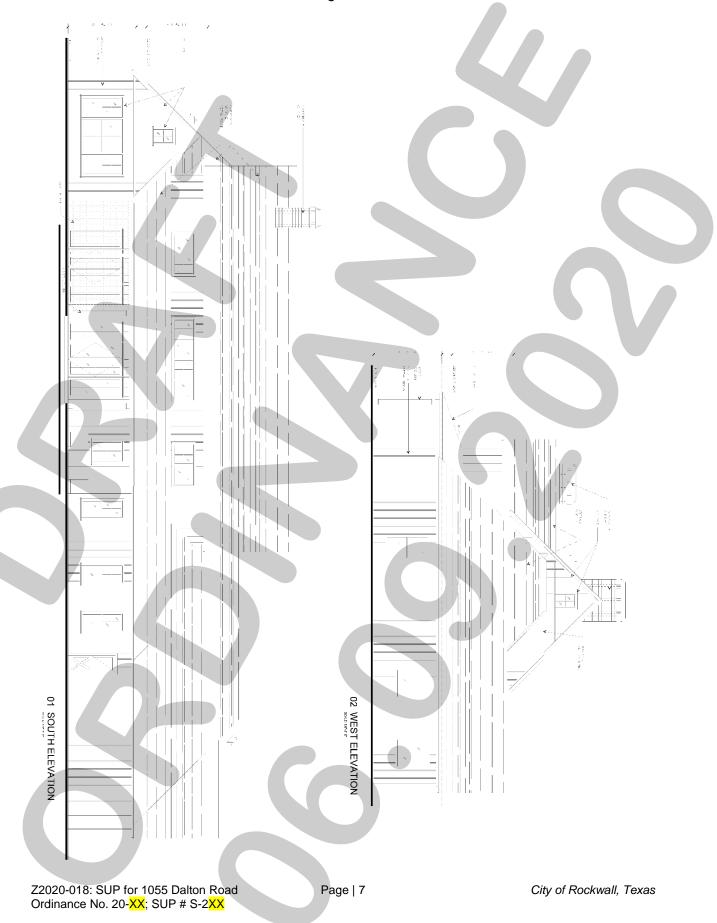


Exhibit 'C': Building Elevations 4 UP 101 AU HTA HS 55.5.2.1 11 11 RASONO: CHURNEY CHINE 2 NA85780 DX TRIB 01 NORTH ELEVATION 02 EAST ELEVATION Z2020-018: SUP for 1055 Dalton Road Ordinance No. 20-XX; SUP # S-2XX Page | 6 City of Rockwall, Texas Exhibit 'C': Building Elevations





CITY OF ROCKWALL PLANNING AND ZONING COMMISSION CASE MEMO

PLANNING AND ZONING DEPARTMENT 385 S. GOLIAD STREET • ROCKWALL, TX 75087 PHONE: (972) 771-7745 • EMAIL: PLANNING@ROCKWALL.COM

TO:	Planning and Zoning Commission
DATE:	June 9, 2020
APPLICANT:	J. W. Jones
CASE NUMBER:	Z2020-019; Specific Use Permit (SUP) for a Residential Infill for 247 Chris Drive

<u>SUMMARY</u>

Hold a public hearing to discuss and consider a request by J. W. Jones for the approval of a <u>Specific Use Permit (SUP)</u> for *Residential Infill in an Established Subdivision* for the purpose of constructing a single-family home on a 0.33-acre parcel of land identified as a portion of Lot 1050 and all of Lot 1051, Rockwall Lake Estates #2 Addition, City of Rockwall, Rockwall County, Texas, zoned Planned Development District 75 (PD-75) for Single-Family 7 (SF-7) District land uses, addressed as 247 Chris Drive, and take any action necessary.

BACKGROUND

The subject property was originally platted as Lots 1050 & 1051 of the Rockwall Lake Properties Development No. 2 Addition, which was filed with Rockwall County on April 23, 1968. At some point prior to 2006, Lot 1050 was subdivided by metes and bounds into two (2) equal tracts of land, and one-half was combined with Lot 1051 and one-half was combined with a portion of Lot 1049 by common ownership. The subject property was annexed into the City of Rockwall on February 17, 2009 by *Ordinance No. 09-07.* On September 21, 2009, the City Council rezoned the subject property from an Agricultural (AG) District to Planned Development District 75 (PD-75) [*Ordinance No. 09-37*] for Single-Family 7 (SF-7) District land uses. On January 4, 2016, the City Council amended Planned Development District 75 (PD-75) with *Ordinance No. 16-01*, which made minor changes to the *Consideration of a Special Request* section of the ordinance. According to the Rockwall Central Appraisal District (RCAD), the mobile home currently situated on the subject property was installed in 1984 and is 1,280 SF. In 1998, a 130 SF accessory building was constructed on the property, and in 2000 a 192 SF covered porch was constructed onto the mobile home.

<u>PURPOSE</u>

The applicant, is requesting the approval of a Specific Use Permit (SUP) for the purpose of constructing a single-family home on the subject property in accordance with Subsection 02.03(B)(11), *Residential Infill in or Adjacent to an Established Subdivision*, of Article 04, *Permissible Uses*, of the Unified Development Code (UDC).

ADJACENT LAND USES AND ACCESS

The subject property is located at 247 Chris Drive. The land uses adjacent to the subject property are as follows:

- <u>North</u>: Directly north of the subject property are multiple lots zoned Planned Development District 75 (PD-75) for Single-Family 7 (SF-7) District land uses. These properties are mostly developed with mobile homes, with some of the lots being developed with single-family homes. Beyond this is Evans Road, which is classified as a *R2* (*residential, two [2] lane, undivided roadway*) on the Master Thoroughfare Plan contained in the OURHometown Vision 2040 Comprehensive Plan.
- <u>South</u>: Directly south of the subject property are multiple lots zoned Planned Development District 75 (PD-75) for Single-Family 7 (SF-7) District land uses. These properties are mostly developed with mobile homes, with some of the lots being developed with single-family homes. Beyond this is County Line Road, which is classified as a *Minor Collector* on the Master Thoroughfare Plan contained in the OURHometown Vision 2040 Comprehensive Plan.

- *East*: Directly east of the subject property are multiple lots zoned Planned Development District 75 (PD-75) for Single-Family 7 (SF-7) District land uses. These properties are mostly developed with mobile homes, with some of the lots being developed with single-family homes. Beyond this is Yvonne Drive, which is classified as a *R2* (*residential, two [2] lane, undivided roadway*) on the Master Thoroughfare Plan contained in the OURHometown Vision 2040 Comprehensive Plan.
- <u>West</u>: Directly west of the subject property is Chris Drive, which is identified as a *R2* (*residential, two* [2] lane, undivided roadway) on the Master Thoroughfare Plan. Beyond this are multiple lots zoned Planned Development District 75 (PD-75) for Single-Family 7 (SF-7) District land uses. These properties are mostly developed with mobile homes, with some of the lots being developed with single-family homes.

CHARACTERISTICS OF THE REQUEST AND CONFORMANCE TO THE CITY'S CODES

Article 13, *Definitions*, of the Unified Development Code (UDC) defines *Residential Infill in or Adjacent to an Established Subdivision* as "(t)he new development of a single-family home or duplex on an existing vacant or undeveloped parcel of land or the redevelopment of a developed parcel of land for a new single-family home or duplex within an established subdivision that is mostly or entirely built-out." An *established subdivision* is further defined in Subsection 02.03(B)(11) of Article 04, *Permissible Uses*, of the UDC as "...a subdivision that consists of five (5) or more lots, that is 90% developed, and that has been in existence for more than ten (10) years." The subject property is part of the Lake Rockwall Estates Subdivision, which has been in existence since before 1968 and is considered to be more than 90% developed. The *Permissible Uses*, of the UDC, requires a Specific Use Permit (SUP) for *Residential Infill in or Adjacent to an Established Subdivision* in all single-family zoning districts, the Two-Family (2F) District, the Downtown (DT) District, and the Residential-Office (RO) District. This property, being in a Planned Development District for Single-Family 7 (SF-7) District land uses, requires a Specific Use Permit (SUP).

In addition, Subsection 02.03(B)(11) of Article 04, *Permissible Uses*, of the UDC states that, "...the Planning and Zoning Commission and City Council shall consider the proposed size, location, and architecture of the home compared to the existing housing ... [and] (a)II housing proposed under this section [*i.e. Residential Infill in or Adjacent to an Established Subdivision*] shall be constructed to be architecturally and visually similar or complimentary to the existing housing ..." The following is a summary of observations concerning the housing on Chris Drive compared to the house proposed by the applicant:

Housing Design and Characteristics	Existing Housing on Chris Drive Between County Line Road and the Subject Property	Proposed Housing
Building Height	One (1) & Two (2) Story	One (1) Story
Building Orientation	All of the homes located along Chris Drive are oriented toward Chris Drive.	The front elevation of the home will face onto Chris Drive.
Year Built	1973-2017	N/A
Building SF on Property	672-3,650 SF	2,624 SF
Building Architecture	Various (Majority Mobile/Modular Home)	Comparable Architecture to Existing Homes
Building Setbacks:		
Front	Estimated Between zero (0) and 20-Feet	20-Feet
Side	The side yard setbacks appear to be between zero (0) and six (6) feet.	5-Feet
Rear	The rear yard setbacks appear to range from zero (0) and greater than ten (10) feet.	15-Feet
Building Materials	Modular Homes, HardiBoard, Aluminum & Wood Siding, Modular Paneling, Masonite Siding, and Brick.	Combination of HardiBoard Siding and Brick
Paint and Color	Blue, Yellow, Tan, Brown, White, Green, Pink Red, and Grey	Undefined by the Applicant
Roofs	Composite Shingles and Metal	Composite Shingle
Driveways	Driveways are all in the front and visible from Chris Drive. Some homes have garages and/or carports; however, the majority are just driveways.	The applicant has stated that the existing driveway being used by the mobile home will continued to be used and that they are not proposing to construct a garage.

Staff should note that the proposed single-family home meets all of the density and dimensional requirements stipulated by Planned Development District 75 [*Ordinance No. 09-37*] and for the Single Family 7 (SF-7) District as stipulated by the Unified Development Code (UDC). For the purpose of comparing the proposed home to the existing single-family housing located adjacent to or in the vicinity of the *subject property*, staff has provided photos of the properties along Chris Drive and the proposed building elevations in the attached packet. The approval of this request is a discretionary decision for the City Council pending a recommendation from the Planning and Zoning Commission and a finding that the proposed house will not have a negative impact on the existing subdivision.

NOTIFICATIONS

On May 27, 2020, staff mailed 161 notices to property owners and occupants within 500-feet of the subject property. There were no Homeowner's Associations (HOAs) or Neighborhood Organizations within 1,500-feet of the subject property participating in the Neighborhood Notification Program to notify. Additionally, staff posted a sign on the subject property, and advertised the public hearings in the Rockwall Herald Banner as required by the Unified Development Code (UDC). At the time this report was drafted, staff had received one (1) notice in favor of the applicant's request.

CONDITIONS OF APPROVAL

If the Planning and Zoning Commission chooses to recommend approval of the applicant's request for a Specific Use Permit (SUP) to construct a single-family home as a *Residential Infill within an Established Subdivision*, then staff would propose the following conditions of approval:

- (1) The applicant shall be responsible for maintaining compliance with the operational conditions contained in the Specific Use Permit (SUP) ordinance and which are detailed as follows:
 - (a) Development of the *Subject Property* shall generally conform to the *<u>Residential Plot Plan</u>* as depicted in *Exhibit 'B'* of the draft ordinance.
 - (b) Construction of a single-family home on the *Subject Property* shall generally conform to the *Building Elevations* depicted in *Exhibit 'C'* of the draft ordinance; and,
 - (c) Once construction of the single-family home has been completed, inspected, and accepted by the City, the Specific Use Permit (SUP) shall expire, and no further action by the property owner shall be required.
- (2) Prior to the issuance of a building permit for a single-family home the subject property needs to be replatted into one (1) residential lot.
- (3) The proposed single-family home will be required to demonstrate that a minimum of two (2) off-street parking spaces will be provided prior to the issuance of a building permit.
- (4) Prior to the acceptance and issuance of a Certificate of Occupancy (CO) for the proposed home, the existing mobile home and covered porch shall be removed from the property.
- (5) Any construction resulting from the approval of this zoning change shall conform to the requirements set forth by the Unified Development Code (UDC), the International Building Code (IBC), the Rockwall Municipal Code of Ordinances, city adopted engineering and fire codes and with all other applicable regulatory requirements administered and/or enforced by the state and federal government.

	DEVELOPMENT AP		SE ONLY
	City of Rockwall	NOTE: T	HE APPLICATION IS NOT CONSIDERED ACCEPTED BY THE TIL THE PLANNING DIRECTOR AND CITY ENGINEER HAVE
	Planning and Zoning Dep		R OF PLANNING:
	385 S. Goliad Street Rockwall, Texas 75087	OTTY ENG	10007 - 10000 - 1000 - 1000 - 1000 - 1000 - 1000
lease check the app	propriate box below to indicate the ty	e of development request (SEL	ECT ONLY ONE BOX):
[] Preliminary Plat [] Final Plat (\$300 [] Replat (\$300.00 [] Amending or M	00.00 + \$15.00 Acre) ¹ t (\$200.00 + \$15.00 Acre) ¹ .00 + \$20.00 Acre) ¹) + \$20.00 Acre) ¹ (inor Plat (\$150.00)	[] Specific Use F	e (\$200.00 + \$15.00 Acre) ¹ ermit (\$200.00 + \$15.00 Acre) ¹ ent Plans (\$200.00 + \$15.00 Acre) ¹ a Fees:
[] Plat Reinstatem	ient Request (\$100.00)	[] Variance Req	
Site Plan Application [] Site Plan (\$250. [] Amended Site F			fee, please use the exact acreage when multiplying by the requests on less than one acre, round up to one (1) acre.
	RMATION (PLEASE PRINT)		
Address	247 ChRIS DR.	-De	velopment No.2
1001000		P	and an
Cubdivision	PRAKINALI LAKE DE	DEPTIES	lot 105/ Block
Subdivision	ROCKWALL LAKE PK	OPERTIES	Lot 105/ Block and 1/2 nr 1 st 1050
			Lot 105/ Block and 1/2 of Lot 1050
ZONING, SITE PL Current Zoning Proposed Zoning Acreage	AN AND PLATTING INFORMAT Residential Residential - Specific Permi Less Than one pure	ON (PLEASE PRINT) Current Use (Use Proposed Use (Current) 1 1/2	Residential Residential Lots (Proposed) 11/2
CONING, SITE PL Current Zoning Proposed Zoning Acreage	AN AND PLATTING INFORMAT Residential Residential - Specific Permi Less Than one pure	ON (PLEASE PRINT) Current Use Proposed Use (Current) 1 1/2 that due to the passage of HB3167 to	Residential Residential Lots [Proposed] 11/2 the City no longer has fieribility with regard to its approval
CONING, SITE PL Current Zoning Proposed Zoning Acreage M <u>SITE PLANS AND</u> process, and foilu	AN AND PLATTING INFORMAT Residential Residential - Specific Permi Less Than one Acre PLATS: By checking this box you octnowledge	ON (PLEASE PRINT) Current Use Proposed Use (Current) 1/2 that due to the passage of <u>HB3167</u> to e provided on the Development Calence ASE PRINT/CHECK THE PRIMARY COM	Residential Residential Lots [Proposed] 1/2 The City no longer has flexibility with regard to its approval for will result in the denial of your case. FACT/ORIGINAL SIGNATURES ARE REQUIRED]
ZONING, SITE PL Current Zoning Proposed Zoning Acreage IN <u>SITE PLANS AND</u> process, and foilu	AN AND PLATTING INFORMAT Residental Residental - Specific Less Than one Acre PLATS: By checking this bax you acknowledge re to address ony of staff's comments by the da	ON (PLEASE PRINT) Current Use Current Use Proposed Use (Current) that due to the passage of <u>HB3167</u> to provided on the Development Calend ASE PRINT/CHECK THE PRIMARY COM	Residential Residential Lots [Proposed] 1/2 be City no longer has flexibility with regard to its approval ar will result in the denial of your case. TACT/ORIGINAL SIGNATURES ARE REQUIRED] To W. TORIS.
CUrrent Zoning Proposed Zoning Acreage IN <u>SITE PLANS AND</u> process, and Joilu OWNER/APPLIC	AN AND PLATTING INFORMAT Residental Residental - Specific Less Than one Acre PLATS: By checking this bax you acknowledge re to address ony of staff's comments by the da	ON (PLEASE PRINT) Current Use Current Use Proposed Use (Current) that due to the passage of <u>HB3167</u> to provided on the Development Calend ASE PRINT/CHECK THE PRIMARY COM (Contact Person	Residential Residential Lots [Proposed] 1/2 be City no longer has flexibility with regard to its approval ar will result in the denial of your case. TACT/ORIGINAL SIGNATURES ARE REQUIRED] To W. JORES, J. W. JORES,
ZONING, SITE PL Current Zoning Proposed Zoning Acreage IN <u>SITE PLANS AND</u> process, and failu OWNER/APPLIC []] Owner	AN AND PLATTING INFORMAT Residental Residental - Specific Less Than one Acre PLATS: By checking this bax you acknowledge re to address ony of staff's comments by the da	ON (PLEASE PRINT) Current Use Proposed Use (Current) that due to the passage of <u>HB3167</u> Li provided on the Development Calence Asse PRINT/CHECK THE PRIMARY CONV Applicant Contact Person Address	Residential Residential Lots [Proposed] 1/2 We City no longer has flexibility with regard to its approval ar will result in the denial of your case. TACT/ORIGINAL SIGNATURES ARE REQUIRED) To W. JONES J. W. JONES J. W. JONES J. S. N. 5th St.
CUrrent Zoning Proposed Zoning Acreage STTE PLANS AND process, and foilu OWNER/APPLIC [] Owner Contact Person	AN AND PLATTING INFORMAT Residental Residental - Specific Less Than one Acre PLATS: By checking this bax you acknowledge re to address ony of staff's comments by the da	ON (PLEASE PRINT) Current Use Proposed Use (Current) that due to the passage of <u>HB3167</u> Li provided on the Development Calence Asse PRINT/CHECK THE PRIMARY CONV Applicant Contact Person Address	Residential Residential Lots [Proposed] 1/2 We City no longer has flexibility with regard to its approval ar will result in the denial of your case. TACT/ORIGINAL SIGNATURES ARE REQUIRED) To W. JONES J. W. JONES J. W. JONES J. S. N. 5th St.
Current Zoning Proposed Zoning Acreage STE PLANS AND process, and foilu OWNER/APPLIC [] Owner Contact Person	AN AND PLATTING INFORMAT Residental Residental - Specific Less Than one Acre PLATS: By checking this bax you acknowledge re to address ony of staff's comments by the da	ON (PLEASE PRINT) Current Use Proposed Use (Current) that due to the passage of <u>HB3167</u> Li provided on the Development Calence Asse PRINT/CHECK THE PRIMARY CONV Applicant Contact Person Address	Residential Residential Lots [Proposed] 1/2 We City no longer has flexibility with regard to its approval ar will result in the denial of your case. TACT/ORIGINAL SIGNATURES ARE REQUIRED) To W. JONES J. W. JONES J. W. JONES J. S. N. 5th St.
ZONING, SITE PL Current Zoning Proposed Zoning Acreage IN <u>SITE PLANS AND</u> process, and failu OWNER/APPLIC [] Owner Contact Person Address	AN AND PLATTING INFORMAT Residental Residental - Specific Less Than one Acre PLATS: By checking this bax you acknowledge re to address ony of staff's comments by the da	ON (PLEASE PRINT) Current Use Current Use Proposed Use (Current) that due to the passage of <u>H83167</u> to e provided on the Development Calence ASE PRINT/CHECK THE PRIMARY CON (A) Applicant Contact Person Address City, State & Zip Phone	Residential Residential Lots [Proposed] 1/2 the City no longer has flexibility with regard to its approval for will result in the denial of your case. TACT/ORIGINAL SIGNATURES ARE REQUIRED) To W. JONES J. W. JONES J. W. JONES J. W. JONES SSN - 5th St. SUITE 113 SARLAND TX 75040 14-535-2850
Current Zoning Proposed Zoning Acreage IN <u>SITE PLANS AND</u> process, and follo OWNER/APPLIC [] Owner Contact Person Address City, State & Zip	AN AND PLATTING INFORMAT Residental Residental - Specific Less Than one Acre PLATS: By checking this bax you acknowledge re to address ony of staff's comments by the da	ON (PLEASE PRINT) Current Use Current Use Proposed Use (Current) that due to the passage of <u>H83167</u> to e provided on the Development Calence ASE PRINT/CHECK THE PRIMARY CON (A) Applicant Contact Person Address City, State & Zip Phone	Residential Residential Lots [Proposed] 1/2 the City no longer has flexibility with regard to its approval for will result in the denial of your case. TACT/ORIGINAL SIGNATURES ARE REQUIRED) To W. JONES J. W. JONES J. W. JONES J. W. JONES SSN - 5th St. SUITE 113 SARLAND TX 75040 14-535-2850
ZONING, SITE PL Current Zoning Proposed Zoning Acreage M SITE PLANS AND process, and Joilu OWNER/APPLIC []] Owner Contact Person Address City, State & Zip Phone E-Mail NOTARY VERIFIC Before me, the undersign	AN AND PLATTING INFORMAT Residential Residential Residential PLATS: By checking this box you ochnowledge re to address ony of statt's comments by the da ANT/AGENT INFORMATION [PLA CATION [REQUIRED] med authority, on this day personally appeared	ON (PLEASE PRINT) Current Use Current Use Proposed Use (Current) that due to the passage of <u>H83167</u> to e provided on the Development Calence ASE PRINT/CHECK THE PRIMARY CON (A) Applicant Contact Person Address City, State & Zip Phone	Residential Residential Lots (Proposed) 1/2 The City no longer has flexibility with regard to its approval for will result in the denial of your case. TACT/ORIGINAL SIGNATURES ARE REQUIRED) To W. JONES J. W. JONES J. W. JONES J. W. JONES SS N. 5th St. SUITE 113 SARLAND TX 75040
ZONING, SITE PL Current Zoning Proposed Zoning Acreage IN <u>SITE PLANS AND</u> process, and failu OWNER/APPLIC [] Owner Contact Person Address City, State & Zip Phone E-Mail NOTARY VERIFIC Bettore me, the undersign this application to be true	AN AND PLATTING INFORMAT Residential Residential Residential PLATS: By checking this box you acknowledge re to address ony of staff's comments by the do ANT/AGENT INFORMATION [PLI CATION DEQUIRED] med authority, on this day personally appeared is and certified the following:	ON (PLEASE PRINT) Current Use Current Use Proposed Use (Current) that due to the passage of <u>HB3167</u> to e provided on the Development Calence Asse PRINT/CHECK THE PRIMARY CON D Applicant Contact Person Address City, State & Zip Phone E-Mail <i>JewisTorkes</i> (contact) Phone E-Mail	Residential Residential Lots [Proposed] 1/2 the Chy no longer has flexibility with regard to its approval for will result in the denial of your case. TACT/ORIGINAL SUGNATURES ARE REQUIRED) To W. JONES J. W. J.
ZONING, SITE PL Current Zoning Proposed Zoning Acreage Marceage Marceage Marceage Marceage Marceage Moreage Contact Person Address City, State & Zip Phone E-Mail NOTARY VERIFIC Before me, the undersign this application to be tru 7 hereby certify that I an cover the cast of this opp that the City of Reckwall	AN AND PLATTING INFORMAT Residential Residential Residential PLATS: By checking this box you acknowledge re to address ony of staff's comments by the da ANT/AGENT INFORMATION [PLA CATION DEQUIRED] med authority, on this day personally appeared is and certified the following: In the owner for the purpose of this application; successon, has been poid to the City of Rackwoll of the "Cont" is authorited and armitted to application; Successon and to the City of Rackwoll of the second is authorited and armitted to application; Successon and to the City of Rackwoll of the "Cont" is authorited and armitted to application; Successon and the city of Rackwoll of Rackwoll of Successon and the city of Rackwoll of Rackwoll of Successon and the City of Rackwoll of Successon and the city of Rackwoll of Successon and the city of Rackwoll of Rackwoll of Successon and the city of Rackwoll of Successon and the successon and the city of Rackwoll of Successon and the City of Rackwoll of Successon and the city of Rackwoll of Successon and the successon and the s	ON (PLEASE PRINT) Current Use Current Use Proposed Use (Current) that due to the passage of <u>HB3167</u> to provided on the Development Calend Ase PRINT/CHECK THE PRIMARY CON Address City, State & Zip Phone E-Mail <i>J</i> = <i>W</i> : <i>JOM</i> . <i>S</i> Hinformation submitted herein is true n this the <u>B</u> day of <u>MAY</u>	Residential Residential Lots [Proposed] 1/2 the Chy no longer has flexibility with regard to its approval for will result in the denial of your case. TACT/ORIGINAL SUGNATURES ARE REQUIRED) To W. JONES J. W. J.
ZONING, SITE PL Current Zoning Proposed Zoning Acreage Marceage Marceage Marceage Marceage Marceage Marceage Moreage Contact Person Address City, State & Zip Phone E-Mail NOTARY VERIFIC Before me, the Undersign this application to be tru 7 hereby certify that I am cover the cast of this opp that the City of Rockwalp permitted to reproduce of Information."	AN AND PLATTING INFORMAT Residential Residential Residential PLATS: By checking this box you acknowledge re to address ony of staff's comments by the da ANT/AGENT INFORMATION (PLA CATION DEQUIRED) med authority, on this day personally appeared te and certified the following: In the owner for the purpose of this application; sheation, has been poid to the City of Rackwoll of (i.e. "City") is outhorized and permitted to por my copyrighted information submitted in conju	ON (PLEASE PRINT) Current Use Current Use Proposed Use (Current) that due to the passage of <u>HB3167</u> to provided on the Development Calend Ase PRINT/CHECK THE PRIMARY CON Address City, State & Zip Phone E-Mail <i>J</i> = <i>W</i> : <i>JOM</i> . <i>S</i> Hinformation submitted herein is true n this the <u>B</u> day of <u>MAY</u>	Residential Residential Lots (Proposed) 1/2 The City no longer has flexibility with regard to its approval for will result in the denial of your case. TACT/ORIGINAL SIGNATURES ARE REQUIRED) To W. JUNES J. W. JUNES J. W. JUNES J. W. JONES J. W. J. JONES J. W. J. JONES J. W. J. JONES J. W. J.
CONING, SITE PL Current Zoning Proposed Zoning Acreage STE PLANS AND process, and failu OWNER/APPLIC []]Owner Contact Person Address City, State & Zip Phone E-Mail NOTARY VERIFIC Before me, the Undersig this application to be tru 7 hereby certify that I am cover the cast of this opp that the City of Rockwal bermitted to reproduce of information."	AN AND PLATTING INFORMAT Residential Residential Residential PLATS: By checking this box you acknowledge re to address ony of staff's comments by the da ANT/AGENT INFORMATION [PLA CATION DEQUIRED] med authority, on this day personally appeared is and certified the following: In the owner for the purpose of this application; successon, has been poid to the City of Rackwoll of the "Cont" is authorited and armitted to application; Successon and to the City of Rackwoll of the second is authorited and armitted to application; Successon and to the City of Rackwoll of the "Cont" is authorited and armitted to application; Successon and the city of Rackwoll of Rackwoll of Successon and the city of Rackwoll of Rackwoll of Successon and the City of Rackwoll of Successon and the city of Rackwoll of Successon and the city of Rackwoll of Rackwoll of Successon and the city of Rackwoll of Successon and the successon and the city of Rackwoll of Successon and the City of Rackwoll of Successon and the city of Rackwoll of Successon and the successon and the s	ON (PLEASE PRINT) Current Use Current Use Proposed Use (Current) that due to the passage of <u>HB3167</u> to provided on the Development Calend Ase PRINT/CHECK THE PRIMARY CON Address City, State & Zip Phone E-Mail <i>J</i> = <i>W</i> : <i>JOM</i> . <i>S</i> Hinformation submitted herein is true n this the <u>B</u> day of <u>MAY</u>	Residential Residential Lots (Proposed) 1/2 The City no longer has flexibility with regard to its approval ar will result in the denial of your case. TACT/ORIGINAL SIGNATURES ARE REQUIRED) To W, JONES J.W, J.
ZONING, SITE PL Current Zoning Proposed Zoning Acreage Marceage Marceage Marceage Marceage Marceage Marceage Moreage Contact Person Address City, State & Zip Phone E-Mail NOTARY VERIFIC Before me, the Undersign this application to be tru 7 hereby certify that I am cover the cast of this opp that the City of Rockwalp permitted to reproduce of Information."	AN AND PLATTING INFORMAT Residential Residential Residential PLATS: By checking this box you acknowledge re to address ony of staff's comments by the da ANT/AGENT INFORMATION (PLA CATION DEQUIRED) med authority, on this day personally appeared te and certified the following: In the owner for the purpose of this application; sheation, has been poid to the City of Rackwoll of (i.e. "City") is outhorized and permitted to por my copyrighted information submitted in conju	ON (PLEASE PRINT) Current Use Current Use Proposed Use (Current) that due to the passage of <u>HB3167</u> to provided on the Development Calend Ase PRINT/CHECK THE PRIMARY CON Address City, State & Zip Phone E-Mail <i>J</i> = <i>W</i> : <i>JOM</i> . <i>S</i> Hinformation submitted herein is true n this the <u>B</u> day of <u>MAY</u>	Residential Residential Lots (Proposed) 1/2 The City no longer has flexibility with regard to its approval for will result in the denial of your case. TACT/ORIGINAL SIGNATURES ARE REQUIRED) To W, JONES J. W, J.
ZONING, SITE PL Current Zoning Proposed Zoning Acreage Marceage Marceage Contact Person Address City, State & Zip Phone E-Mail NOTARY VERIFIC Before me, the UnderSig this application to be tru 7 hereby certify that I an cover the cast of this opp that the City of Rackwal permitted to reproduce of Information."	AN AND PLATTING INFORMAT Residential Residential Residential PLATS: By checking this box you acknowledge re to address ony of staff's comments by the da ANT/AGENT INFORMATION (PLA CATION DEQUIRED) med authority, on this day personally appeared te and certified the following: In the owner for the purpose of this application; sheation, has been poid to the City of Rackwoll of (i.e. "City") is outhorized and permitted to por my copyrighted information submitted in conju	ON (PLEASE PRINT) Current Use Current Use Proposed Use (Current) that due to the passage of <u>HB3167</u> to provided on the Development Calend Ase PRINT/CHECK THE PRIMARY CON Address City, State & Zip Phone E-Mail <i>J</i> = <i>W</i> : <i>JOM</i> . <i>S</i> Hinformation submitted herein is true n this the <u>B</u> day of <u>M</u> A	Residential Residential Lots (Proposed) 1/2 The City no longer has flexibility with regard to its approval ar will result in the denial of your case. TACT/ORIGINAL SIGNATURES ARE REQUIRED) To W, JONES J.W, J.





City of Rockwall Planning & Zoning Department 385 S. Goliad Street

Planning & Zoning Departme 385 S. Goliad Street Rockwall, Texas 75032 (P): (972) 771-7745 (W): www.rockwall.com The City of Rockwall GIS maps are continually under development and therefore subject to change without notice. While we endeavor to provide timely and accurate information, we make no guarantees. The City of Rockwall makes no warranty, express or implied, including warranties of merchantability and fitness for a particular purpose. Use of the information is the sole responsibility of the user.

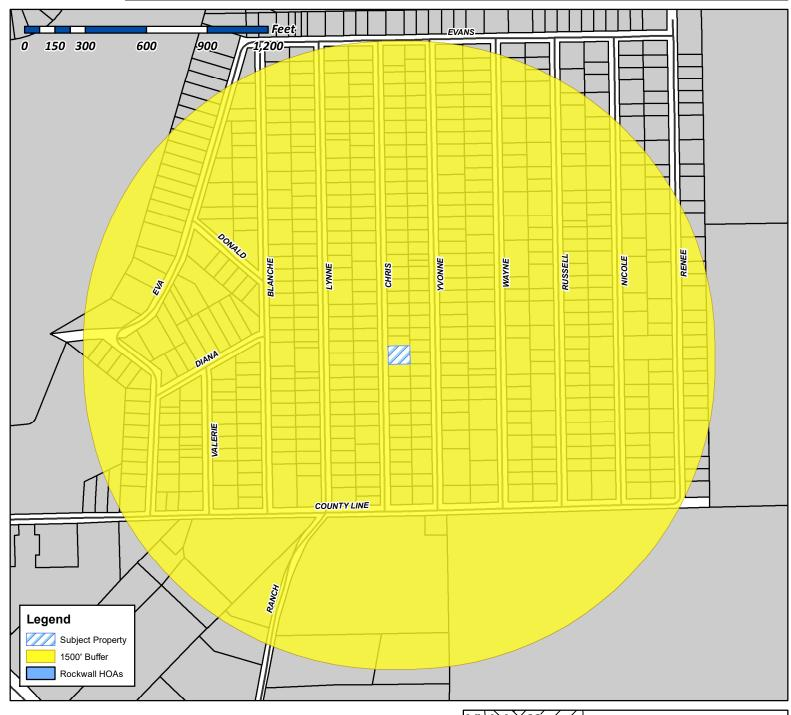


City of Rockwall

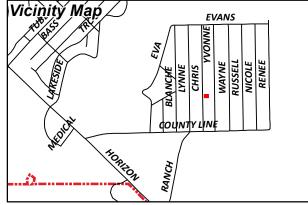


Planning & Zoning Department 385 S. Goliad Street Rockwall, Texas 75087 (P): (972) 771-7745 (W): www.rockwall.com The City of Rockwall GIS maps are continually under development and therefore subject to change without notice. While we endeavor to provide timely and accurate information, we make no guarantees. The City of Rockwall makes no warranty, express or implied, including warranties of merchantability and fitness for a particular purpose. Use of the information is the sole responsibility of the user.





Case Number:Z2020-019Case Name:SUP for 247 Chris DriveCase Type:Specific Use PermitZoning:Planned Development 75 (PD-75)DistrictDistrictCase Address:247 Chris Drive



Date Created: 5/18/2020 For Questions on this Case Call (972) 771-7745



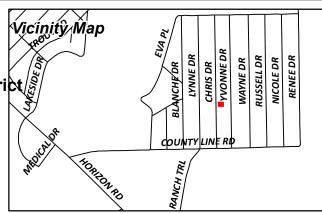
City of Rockwall

Planning & Zoning Department 385 S. Goliad Street Rockwall, Texas 75087 (P): (972) 771-7745 (W): www.rockwall.com The City of Rockwall GIS maps are continually under development and therefore subject to change without notice. While we endeavor to provide timely and accurate information, we make no guarantees. The City of Rockwall makes no warranty, express or implied, including warranties of merchantability and fitness for a particular purpose. Use of the information is the sole responsibility of the user.



					_										_
463 _ 065 130	373 260)390	³⁸⁵ 520	372		375	380		373	378		385	382	38	
126	3/3	378	377	362		365	364		361		ΙĽ		370	37	71
162	353	362	365	348		353	354		349	366			358	35	59
			347	340		337	346	ŝ	343	352	Ш	345	346	34	47
163 DONA 110	341			328			671		331	338	11			3:	35
173	329	330	333			327	334				lŀ		322	3	21
304	317	316	315	312		309	318		321	326		321			
401 304	305	310	313	304		299	308		307	314		313	310	3	11
	281	302	301			287	298		293			303	296	29	99
214	281	288	283	274	ł	275	286		281	298		303	230	2	85
			273	262		267	274		271	274		275		2	269
194 DIANA	265	276				259			259	264			262	2	257
199	247	200	263	260		247	260					(75)			247
		254 INNA T	249	242	CHRIS	241/	250		249	248	WAYNE	251	248	ISSE	
229 238	229	238	235	230	ច	231	236		237	236	2		238		235
226	219	230	225	216		213	224		227	226		227		2	223
209 214	209	212	215	204		203	210		215	216		211	198	2	209
199 202 H		204	203	196		193	204		201			195		1	193
199 202 199 202 199 202 199 202 199 202 199 199 199 199 199 199 199 199 199 19	195					181	190			204	Ζ	195		115	181
	185	192	187	186			190		183			169	182		167
175 178	175	178	179	166		173			165			109		41 F	
159 168	163	164	167			159	160		105	158		157	168	414	155
149 156	149	154	157	150		147		н					154		143
144		144	143	140		135	140	Π	141			143	142		133
137		<u> </u>	131	130		125	134			132		125	128		115
Legend		124	131	124										111	
19	t Property	y 124	121	124		115	124		121	124		115	116]	
500' B			, L	COUNTY LINE				1							
Notifie	d Properti	ies	/												
	505	/*/						407							

Case Number:Z2020-019Case Name:SUP for 247 Chris DriveCase Type:Specific Use PermitZoning:Planned Development-75 (PD-75) District/Case Address:247 Chris Drive



Date Created: 5/18/2020 For Questions on this Case Call (972) 771-7745 GONZALES JOSE & INES 1059 LOCAL VISTA DR DALLAS, TX 75217

NAVA ANA L 1167 SMITH ACRES DR ROYSE CITY, TX 75189

SANCHEZ ROSA & ISMAEL PALACIOS 140 CHRIS DR ROCKWALL, TX 75032

JONES CHARLES WILLARD 141 YVONNE DR ROCKWALL, TX 75032

ALMARAZ JUAN V DIAZ 147 CHRIS LANE ROCKWALL, TX 75032

RODRIGUEZ YUNIOR ARROYO 158 WAYNE DR ROCKWALL, TX 75032

> OSORNIO EDUARDO 163 EASTRIDGE DR ROYSE CITY, TX 75189

LOREDO SUSANA 166 CHRIS DR ROCKWALL, TX 75032

PALACIOS ARIEL 178 LYNNE DR ROCKWALL, TX 75032

YANEZ FERNANDO AND JUAN A YANEZ 183 YVONNE ROCKWALL, TX 75032 PEREZ GILBERTO AND JUANITA PEREZ 112 LYNNE DR ROCKWALL, TX 75032

FERNANDEZ URBANO 1235 VZ CR3425 WILLS POINT, TX 75169

GUEVARA JOSE 140 OVERBROOK DR ROCKWALL, TX 75032

TONG VINCENT HIEU AND TIFFANY PHU 1414 BUFFALO WOODS CT KATY, TX 77494

> CURRENT RESIDENT 150 CHRIS ROCKWALL, TX 75032

CURRENT RESIDENT 159 CHRIS ROCKWALL, TX 75032

HERNANDEZ JOSE O AND MIRIAM G SALAZAR AND JESUS HERNANDEZ SALAZAR 164 LYNNE DR ROCKWALL, TX 75032

> CHEPETLA ANTHONY 167 LYNNE DRIVE ROCKWALL, TX 75032

CURRENT RESIDENT 179 LYNNE ROCKWALL, TX 75032

CURRENT RESIDENT 186 CHRIS ROCKWALL, TX 75032 GAMBOA SOCORRO 114 W RIDGEWOOD DR GARLAND, TX 75041

CURRENT RESIDENT 135 CHRIS ROCKWALL, TX 75032

HOLGUIN CECILIA 140 YVONNE DRIVE ROCKWALL, TX 75032

BETETA RUTH E 1452 GREENBROOK DR ROCKWALL, TX 75032

CURRENT RESIDENT 157 LYNNE ROCKWALL, TX 75032

ZAVALA HUMBERTO & IMELDA 160 YVONNE DR ROCKWALL, TX 75032

> MARTINEZ JOSE G 165 YVONNE DR ROCKWALL, TX 75032

> CARRILLO JORGE 173 CHRIS DR ROCKWALL, TX 75032

JIMENEZ ALMA RODRIGUEZ 181 CHRIS DR ROCKWALL, TX 75032

> RETANA JOSE L 187 LYNNE DR ROCKWALL, TX 75032

SANCHEZ ALEJANDRO & KARLA CAMACHO 190 YVONNE DR ROCKWALL, TX 75032

GARCIA JOSE 195 BLANCHE DR ROCKWALL, TX 75032

YANEZ JUAN 201 YVONNE DR ROCKWALL, TX 75032

WILSON JAMES F & ROBERTA B J 203 LYNNE DR ROCKWALL, TX 75032

> CURRENT RESIDENT 204 WAYNE ROCKWALL, TX 75032

> CURRENT RESIDENT 210 YVONNE ROCKWALL, TX 75032

> PEREZ GILBERTO 212 LYNNE DR ROCKWALL, TX 75032

> CURRENT RESIDENT 215 YVONNE ROCKWALL, TX 75032

> OSORNIO KEVIN 220 CRAWFORD LANE ROYSE CITY, TX 75189

> CURRENT RESIDENT 225 LYNNE ROCKWALL, TX 75032

CURRENT RESIDENT 192 LYNNE ROCKWALL, TX 75032

CURRENT RESIDENT 196 CHRIS ROCKWALL, TX 75032

BALDERAS JOSE G 2027 MIDLAKE LN ROCKWALL, TX 75032

CURRENT RESIDENT 204 CHRIS ROCKWALL, TX 75032

MEDINA MARIA V AND MARITZA ALONSO 204 YVONNE ROCKWALL, TX 75032

CURRENT RESIDENT 211 WAYNE ROCKWALL, TX 75032

BALDERAS LEANDRO & LAURA 213 CHRIS DR ROCKWALL, TX 75032

> CURRENT RESIDENT 216 CHRIS ROCKWALL, TX 75032

> CARMONA JOEL 221 NICOLE DR ROCKWALL, TX 75032

CURRENT RESIDENT 226 WAYNE ROCKWALL, TX 75032 CURRENT RESIDENT 193 CHRIS ROCKWALL, TX 75032

RAMIREZ RUBEN & MARTHA 200 CHAMBERLAIN DR FATE, TX 75189

> CURRENT RESIDENT 203 CHRIS ROCKWALL, TX 75032

> CURRENT RESIDENT 204 LYNNE ROCKWALL, TX 75032

URBINA ARACELI C 209 BLANCHE DR ROCKWALL, TX 75032

CRUZ MARIA D AND IGNACIO D 212 LYNNE DR ROCKWALL, TX 75032

> CURRENT RESIDENT 215 LYNNE ROCKWALL, TX 75032

> CURRENT RESIDENT 216 WAYNE ROCKWALL, TX 75032

MAZARIEGOS ROMULO AND ESTELA 224 YVONNE DR ROCKWALL, TX 75032

> CURRENT RESIDENT 227 WAYNE ROCKWALL, TX 75032

KENDALL LEAH T 227 YVONNE DR ROCKWALL, TX 75032

CURRENT RESIDENT 230 LYNNE ROCKWALL, TX 75032

CARMONA MARTIN SALVADOR 235 LYNNE DR ROCKWALL, TX 75032

> **RAMIREZ MELESIO** 236 YVONNE DR ROCKWALL, TX 75032

MARTINEZ RUTH A 2418 HILLGLENN RD DALLAS, TX 75228

GUARDIOLA GUADALUPE J 247 CHRIS DR ROCKWALL, TX 75032

CARMONA EVELIA 249 LYNNE DR ROCKWALL, TX 75032

CERVANTES LUIS & ELSA 251 WAYNE DR ROCKWALL, TX 75032

CURRENT RESIDENT 259 CHRIS ROCKWALL, TX 75032

DODSON CHARLES & GLENDA 260 YVONNE DR ROCKWALL, TX 75032

GUTIERREZ JOSE G & ANGELA A 229 BLANCHE DR ROCKWALL, TX 75032

> PEREZ FERMIN & YOLANDA GUEVARA 230 LYNNE DR ROCKWALL, TX 75032

> RAMIREZ MARTHA E 235 LYNNE DRIVE ROCKWALL, TX 75032

CURRENT RESIDENT 237 YVONNE ROCKWALL, TX 75032

CURRENT RESIDENT 242 CHRIS

248 WAYNE DR

GARCIA ERIK URBINA AND ISABEL GONZALEZ 249 YVONNE ROCKWALL, TX 75032

> MARTINEZ CARLOS ALONZO 252 CHRIS DR ROCKWALL, TX 75032

> > CURRENT RESIDENT 259 YVONNE ROCKWALL, TX 75032

CURRENT RESIDENT 262 CHRIS ROCKWALL, TX 75032 YANEZ MARIA TERESA AND MARIA DEL ROSARIO YANEZ 230 CHRIS DRIVE ROCKWALL, TX 75032

HERNANDEZ GUILLERMINA 231 CHRIS DRIVE ROCKWALL, TX 75032

> CURRENT RESIDENT 236 WAYNE ROCKWALL, TX 75032

> CURRENT RESIDENT 238 LYNNE ROCKWALL, TX 75032

> CURRENT RESIDENT 247 BLANCHE ROCKWALL, TX 75032

LINDOP N A JR 248 WAYNE DR ROCKWALL, TX 75032

CURRENT RESIDENT 250 YVONNE ROCKWALL, TX 75032

CURRENT RESIDENT 254 LYNNE ROCKWALL, TX 75032

CURRENT RESIDENT 260 CHRIS ROCKWALL, TX 75032

SALAZAR-CARMONA MIRIAM GUADALUPE 263 LYNNE DR ROCKWALL, TX 75032

SMITH ROY

ROCKWALL, TX 75032

ROCKWALL, TX 75032

CURRENT RESIDENT 264 WAYNE ROCKWALL, TX 75032

CURRENT RESIDENT 267 CHRIS ROCKWALL, TX 75032

CURRENT RESIDENT 274 CHRIS ROCKWALL, TX 75032

CURRENT RESIDENT 274 YVONNE ROCKWALL, TX 75032

CURRENT RESIDENT 276 LYNNE ROCKWALL, TX 75032

CURRENT RESIDENT 283 LYNNE ROCKWALL, TX 75032

CURRENT RESIDENT 288 LYNNE ROCKWALL, TX 75032

CARMONA BLANCA CECILIA & JESUS SANCHEZ 293 YVONNE DR ROCKWALL, TX 75032

GREER RICHARD & MARLENE 299 CHRIS DR ROCKWALL, TX 75032

RANGEL JORGE MIGUEL 302 S GOLIAD ROCKWALL, TX 75087 CURRENT RESIDENT 265 BLANCHE ROCKWALL, TX 75032

CURRENT RESIDENT 271 YVONNE ROCKWALL, TX 75032

GUEVARA ELIAS 274 EASTRIDGE DR ROYSE CITY, TX 75189

MORENO LUCINA ALONSO DE AND RICARDO MORENO OSORNIA 275 CHRIS DR ROCKWALL, TX 75032

> CROWDER DAVID 281 BLANCHE DR ROCKWALL, TX 75032

> RICO ANTONIO 286 YVONNE DR ROCKWALL, TX 75032

CHAPELA AARON JAIME 292 CHRIS ROCKWALL, TX 75032

GARCIA RICARDO 298 WAYNE DR ROCKWALL, TX 75032

RODRIGUEZ ANTONIO & LAURA 301 LYNNE DR ROCKWALL, TX 75032

> MACIEL JENNIFER E 303 WAYNE DR ROCKWALL, TX 75032

CURRENT RESIDENT 266 LYNNE ROCKWALL, TX 75032

CURRENT RESIDENT 273 LYNNE ROCKWALL, TX 75032

LINDOP JOYCE ANN 274 WAYNE DR ROCKWALL, TX 75032

ESPARZA MARCO & ANGELICA 275 WAYNE DR ROCKWALL, TX 75032

> CURRENT RESIDENT 281 YVONNE ROCKWALL, TX 75032

SLEDGE PATTI RENE 287 CHRIS DR ROCKWALL, TX 75032

QUEVEDO OSCAR F 293 YVONNE ROCKWALL, TX 75032

CURRENT RESIDENT 298 YVONNE ROCKWALL, TX 75032

CURRENT RESIDENT 302 LYNNE ROCKWALL, TX 75032

CONTRERAS JOSE AND CANDELARIA 304 CHRIS DR ROCKWALL, TX 75032

CURRENT RESIDENT **307 YVONNE** ROCKWALL, TX 75032

CURRENT RESIDENT 310 LYNNE ROCKWALL, TX 75032

CURRENT RESIDENT 315 LYNNE ROCKWALL, TX 75032

CASTANEDA LUCERO ADILENE AND ALFREDO TORRES 321 YVONNE DR ROCKWALL, TX 75032

> PADRON CELSA 328 CHRIS DR ROCKWALL, TX 75032

> CHAVEZ IGNACIO 333 LYNNE DR ROCKWALL, TX 75032

RUBIO LORENA & ALEJANDRO 3371 STATE HIGHWAY 276 ROCKWALL, TX 75032

> SAAVEDRA SILVIA 343 YVONNE DR ROCKWALL, TX 75032

> CURRENT RESIDENT 348 CHRIS ROCKWALL, TX 75032

DIAZ FRANCISCO & MANUELA 352 WAYNE DR ROCKWALL, TX 75032

CURRENT RESIDENT **308 YVONNE** ROCKWALL, TX 75032

CURRENT RESIDENT 312 CHRIS ROCKWALL, TX 75032

CURRENT RESIDENT 316 LYNNE ROCKWALL, TX 75032

HERNANDEZ YERICA V CARRIZALES 326 WAYNE ROCKWALL, TX 75032

> CURRENT RESIDENT 330 LYNNE ROCKWALL, TX 75032

CORDELIA ESPERANZA MONROY TUMIN 334 YVONNE DR ROCKWALL, TX 75032

> SOSA LORENA 338 WAYNE DR ROCKWALL, TX 75032

MARIA M NAJERA 346 YVONNE DR ROCKWALL, TX 75032

CURRENT RESIDENT 349 YVONNE ROCKWALL, TX 75032

CONTRERAS JOSE LUIS 353 CHRIS DR ROCKWALL, TX 75032

CURRENT RESIDENT 309 CHRIS ROCKWALL, TX 75032

CURRENT RESIDENT **314 WAYNE** ROCKWALL, TX 75032

CURRENT RESIDENT **318 YVONNE** ROCKWALL, TX 75032

ROSAS ALEXANDRA 327 CHRIS DR ROCKWALL, TX 75032

CURRENT RESIDENT 331 YVONNE ROCKWALL, TX 75032

JIMENEZ JOSE LUIS GARCIA AND BERNARDA AGUILAR LEDEZMA 337 CHRIS DRIVE ROCKWALL, TX 75032

MOLINA MARLIN J & JAIME 340 YVONNE DR ROCKWALL, TX 75032

> DIAZ JUAN 347 LYNNE ROCKWALL, TX 75032

MORENO SALVADOR & ANA MARGARITA RODRIGUEZ 352 LYNNE DR ROCKWALL, TX 75032

> CONTRERAS JUANA 353 CHRIS DR ROCKWALL, TX 75032

GUADARRAMA TARCICIO &

GODINEZ INOCENTE AND

CONTRERAS JOSE L 353 CHRIS DR ROCKWALL, TX 75032 FORTUNA FRANCISCO & LUISA 354 YVONNE DR ROCKWALL, TX 75032 PALACIOS PEDRO 365 LYNNE DR ROCKWALL, TX 75032

PALACIOS PEDRO & MARIA E 365 LYNNE DR ROCKWALL, TX 75032

RANGEL JUAN 554 WILLOW RIDGE CIR ROCKWALL, TX 75032 MEZA FRANCISCO J AND YOLANDA S 3778 PR 3843 QUINLAN, TX 75474

ROCKWALL LAKE PROPERTIES 5713 SECREST CT GOLDEN, CO 80403 VELASQUEZ JORGE 543 BASS RD ROCKWALL, TX 75032

REYES MARIA ISABEL AND RAMIRO M 603 S CREEK DR ROYSE CITY, TX 75189

GUTIERREZ DONATILO & BLANCA 6514 BUNKER HILL CT ROWLETT, TX 75089 HERNANDEZ FIDEL ESPINO 9233 WHISKERS RD QUINLAN, TX 75474



To Whom It May Concern:

You are hereby notified that the City of Rockwall Planning and Zoning Commission and City Council will consider the following application:

Case No. Z2020-019: SUP for Residential Infill for 247 Chris Drive

EMAIL: PLANNING@ROCKWALL.COM

Hold a public hearing to discuss and consider a request by J. W. Jones for the approval of a Specific Use Permit (SUP) for Residential Infill in an Established Subdivision for the purpose of constructing a single-family home on a 0.33-acre parcel of land identified as a portion of Lot 1050 and all of Lot 1051, Rockwall Lake Estates #2 Addition, City of Rockwall, Rockwall County, Texas, zoned Planned Development District 75 (PD-75) for Single-Family 7 (SF-7) District land uses, addressed as 247 Chris Drive, and take any action necessary.

For the purpose of considering the effects of such a request, the Planning and Zoning Commission will hold a public hearing on **Tuesday**, 6/9/2020 at 6:00 p.m., and the City Council will hold a public hearing on **Monday**, 6/15/2020 at 6:00 p.m. These hearings will be held in the City Council Chambers at City Hall, 385 S. Goliad Street.

As an interested property owner, you are encouraged to submit public comments via email to <u>Planning@rockwall.com</u> at least 30 minutes in advance of the meeting. Please include your name, address, and the case number your comments are referring to. Alternatively, you may fill out and return this form to:

Ryan Miller Rockwall Planning and Zoning Dept. 385 S. Goliad Street Rockwall, TX 75087

Your comments must be received by 6/15/2020 to ensure they are included in the information provided to the City Council.

Sincerely,

Ryan Miller, AICP Director of Planning & Zoning



MORE INFORMATION ON THIS CASE CAN BE FOUND ON THE CITY'S WEBSITE:

HTTPS://SITES.GOOGLE.COM/SITE/ROCKWALLPLANNING/DEVELOPMENT/DEVELOPMENT-CASES

Case No. Z2020-019: SUP for Residential Infill 247 Chris Drive

Please place a check mark on the appropriate line below:

PLEASE RETURN THE BELOW FORM

I am in favor of the request for the reasons listed below.

I am opposed to the request for the reasons listed below.

Name:		
Address:		

Tex. Loc. Gov. Code, Sec. 211.006 (d) If a proposed change to a regulation or boundary is protested in accordance with this subsection, the proposed change must receive, in order to take effect, the affirmative vote of at least three-fourths of all members of the governing body. The protest must be written and signed by the owners of at least 20 percent of either: (1) the area of the lots or land covered by the proposed change; or (2) the area of the lots or land immediately adjoining the area covered by the proposed change and extending 200 feet from that area.

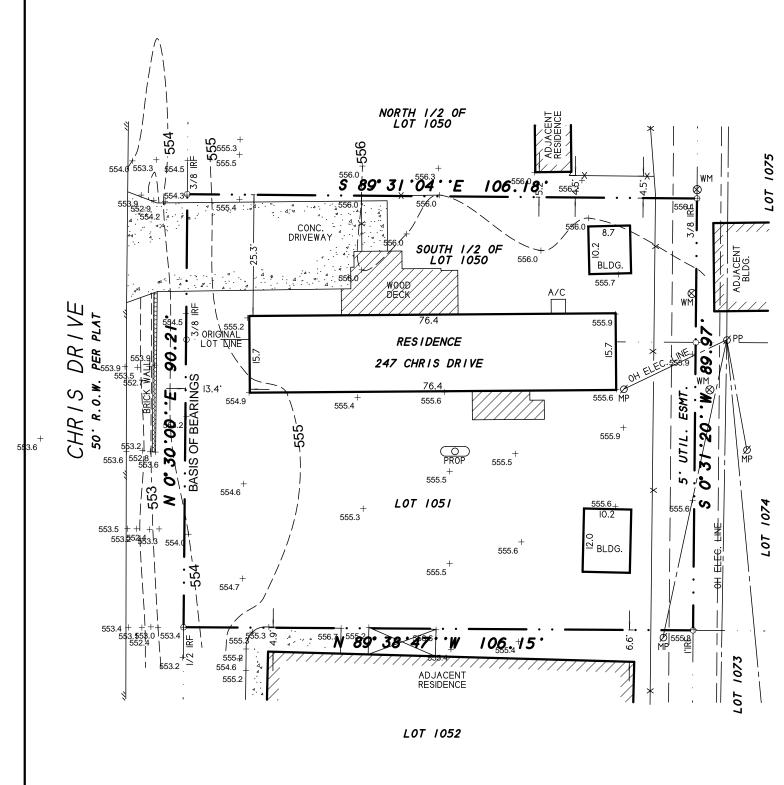
Case No. Z2020-019: SUP for Residential Infill 247 Chris Drive Please place a check mark on the appropriate line below: I am in favor of the request for the reasons listed below. I am opposed to the request for the reasons listed below.

Name: jennifer maciel Address: 303 Wayne Drive Rockwall TX 75032

Tex. Loc. Gov. Code, Sec. 211.006 (d) If a proposed change to a regulation or boundary is protested in accordance with this subsection, the proposed change must receive, in order to take effect, the affirmative vote of at least three-fourths of all members of the governing body. The protest must be written and signed by the owners of at least 20 percent of either: (1) the area of the lots or land covered by the proposed change; or (2) the area of the lots or land immediately adjoining the area covered by the proposed change and extending 200 feet from that area.

PLEASE SEE LOCATION MAP OF SUBJECT PROPERTY ON THE BACK OF THIS NOTICE

Notice of Public Hearing • City of Rockwall • 385 South Goliad Street • Rockwall, TX 75087 • [P] (972) 771-7745 • [F] (972) 771-7745





DESCRIPTION

BEING the south 1/2 of Lot 1050 and all of Lot 1051, of ROCKWALL LAKE PROPERTIES DEVELOPMENT NO. 2, an Addition to the City of ROCKWALL, ROCKWALL County, Texas, according to the Plat thereof recorded in Cabinet A, Slide 79, of the Plat Records of ROCKWALL County, Texas.

NOTES

1) According to F.E.M.A. Flood Insurance Rate Map. Community Panel No. 48397C0040 L dated September 26, 2008, this property lies in Zone X. This property does not appear to lie within a 100-year flood plain.

2) BEARING SOURCE: RECORDED PLAT.

3) ALL 1/2" IRS ARE CAPPED WITH YELLOW PLASTIC CAPS "RPLS 5034."

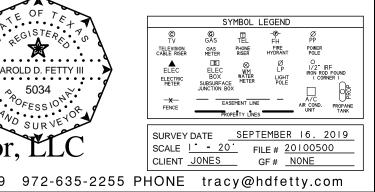
SURVEYOR'S CERTIFICATE

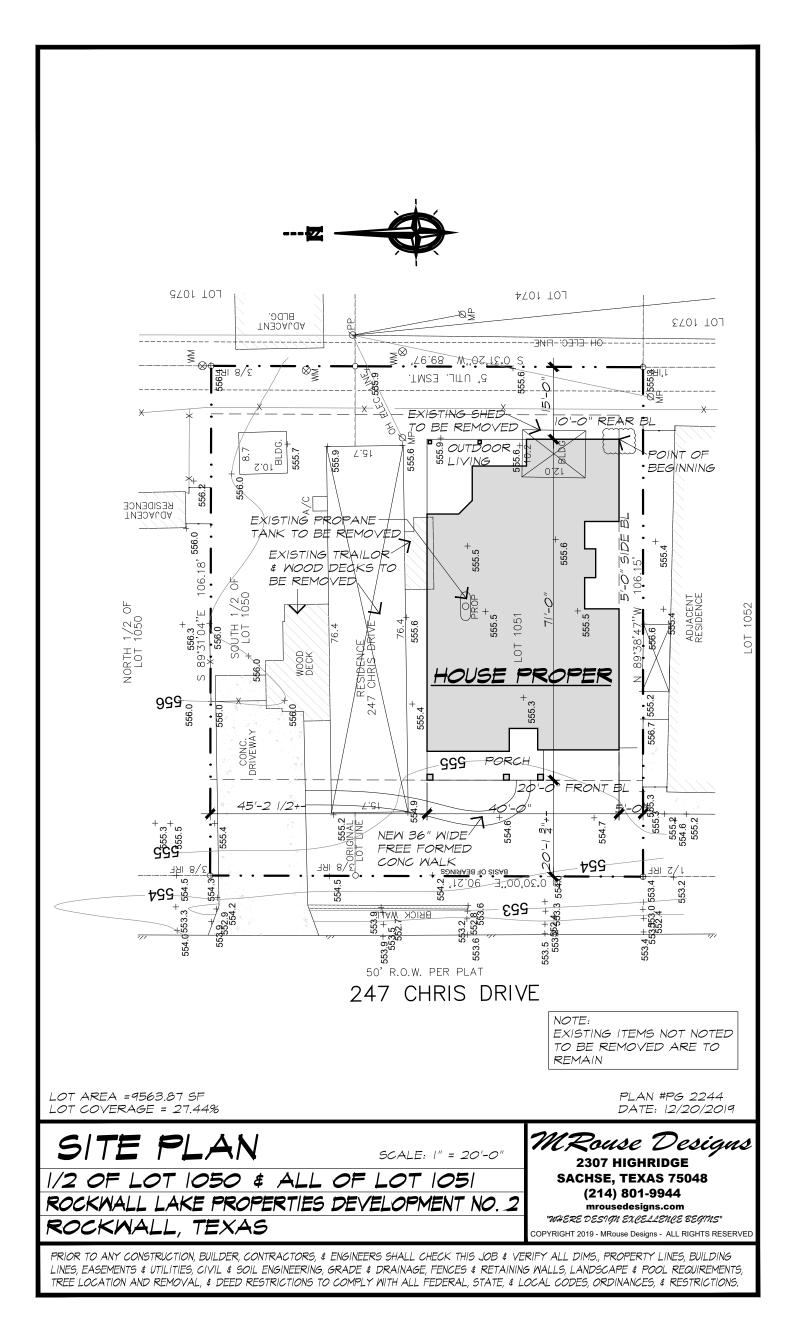
I, Harold D. Fetty, III, Registered Professional Land Surveyor No. 5034, do hereby certify that the above plat of the property surveyed for Jay Jones at 247 Chris Drive, Rockwall, Rockwall County, Texas, is the result of a careful collection of the best evidence available to me and my opinion is based on the facts as found at the time of survey. This survey meets the requirements of the Minimum Standards of Practice as approved and published by the Texas Board of Professional Land Surveying, effective September 1, 1992 and subsequent revisions, and the same was surveyed under my supervision on the ground this the 16th day of September 2019 day of September, 2019.

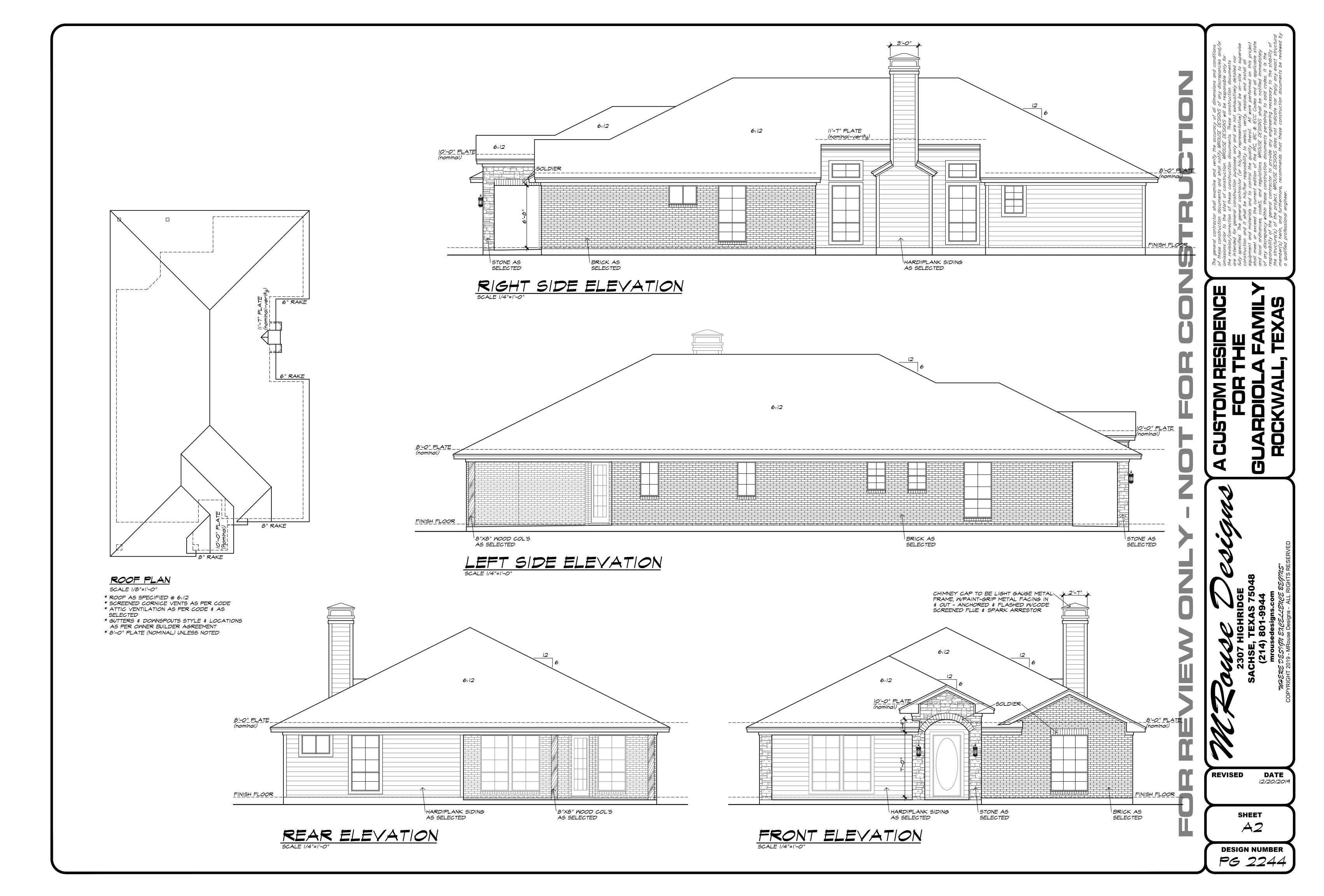
HAROLD D. FETTY III 5034 Harold D. Fetty III, R.P.L.S. No. 5034 H.D. Fetty Land Surveyor, LLC

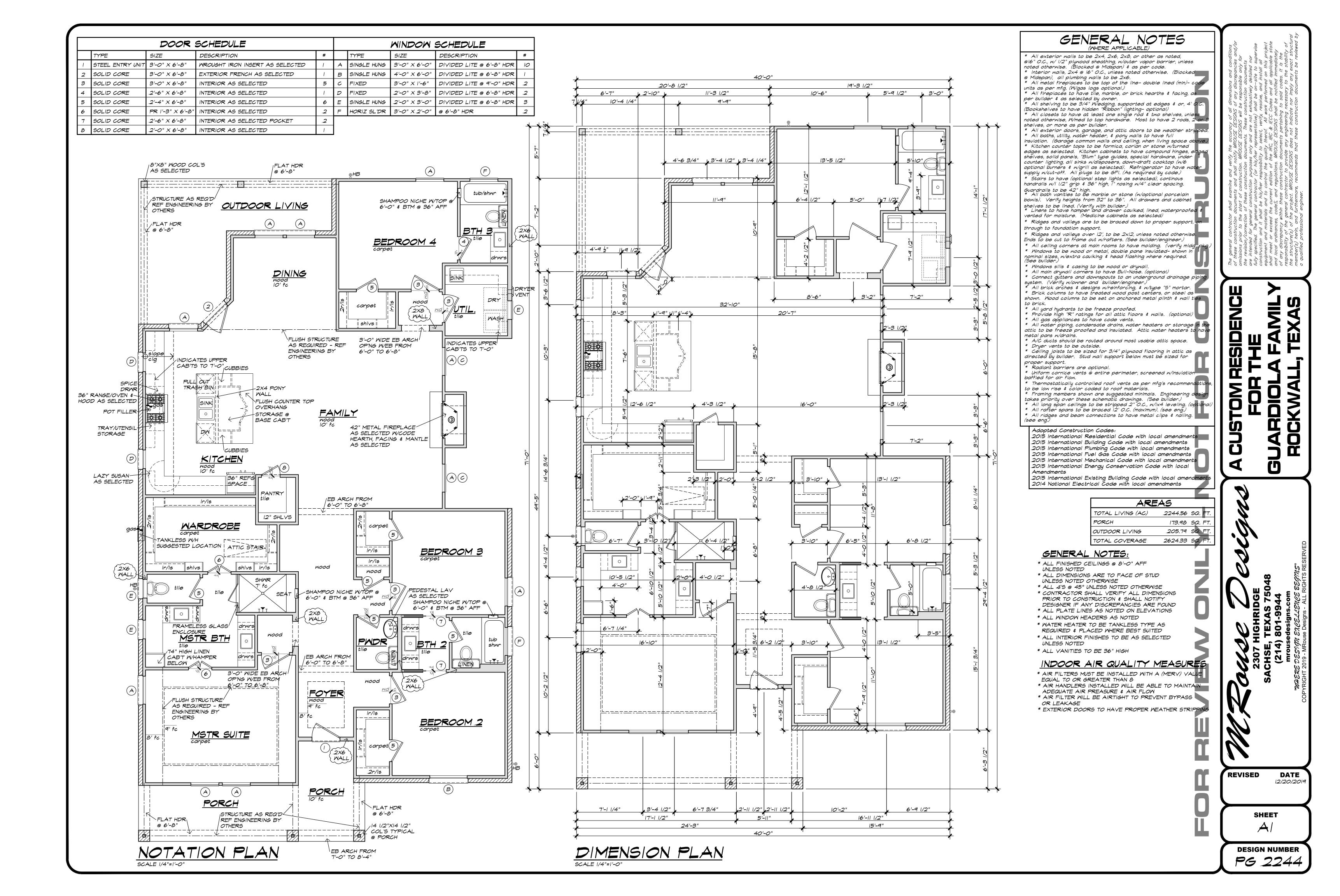
6770 FM 1565 ROYSE CITY, TX 75189 972-635-2255 PHONE tracy@hdfetty.com




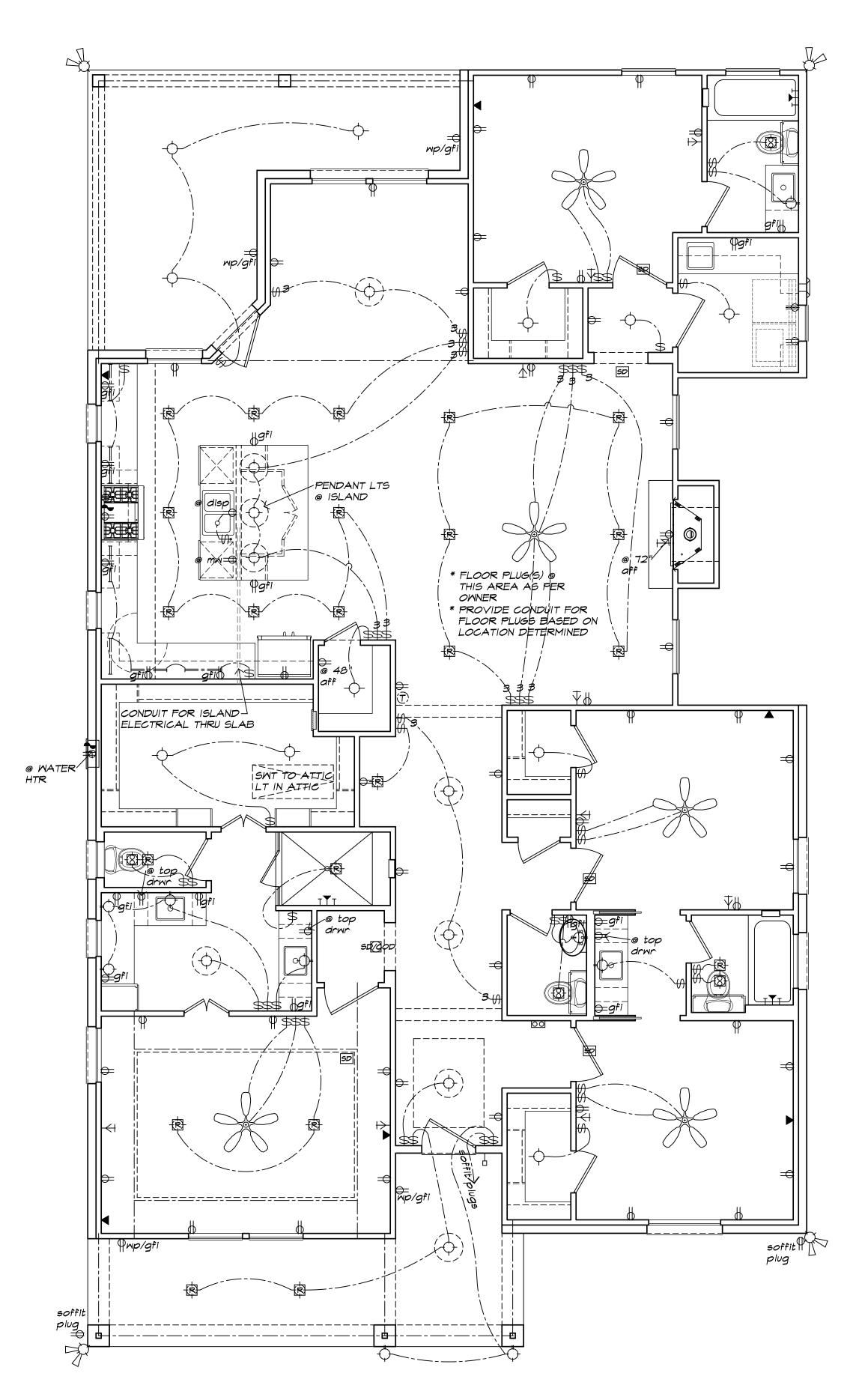


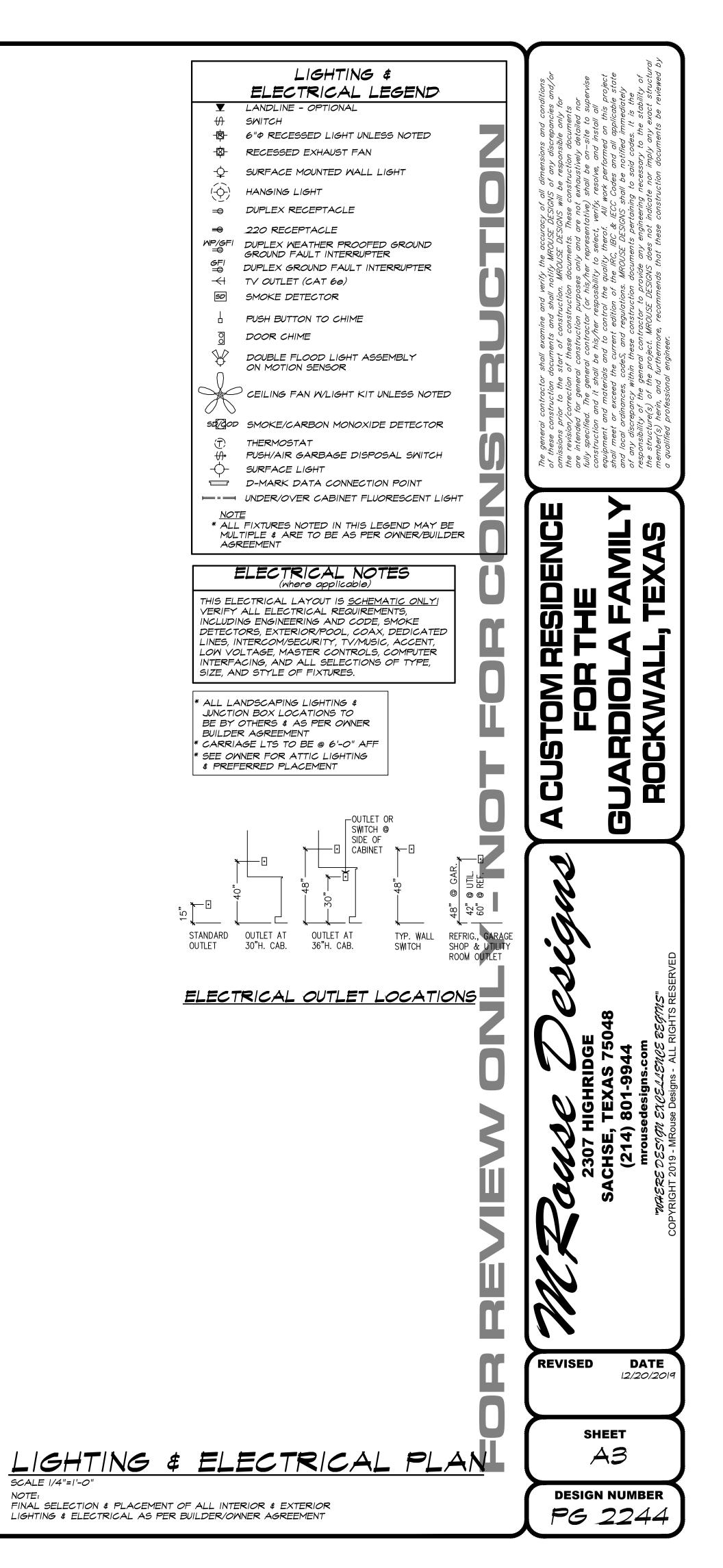












CITY OF ROCKWALL

ORDINANCE NO. 20-XX

SPECIFIC USE PERMIT NO. <u>S-2XX</u>

AN ORDINANCE OF THE CITY COUNCIL OF THE CITY OF ROCKWALL, TEXAS, AMENDING THE UNIFIED DEVELOPMENT CODE (UDC) [ORDINANCE NO. 20-02] OF THE CITY OF ROCKWALL AND PLANNED DEVELOPMENT DISTRICT 75 (PD-75) [ORDINANCE NO. 16-01], ROCKWALL COUNTY, TEXAS, AS PREVIOUSLY AMENDED, SO AS TO GRANT A SPECIFIC USE PERMIT (SUP) FOR RESIDENTIAL INFILL IN AN ESTABLISHED SUBDIVISION TO ALLOW THE CONSTRUCTION OF A SINGLE-FAMILY HOME ON A 0.33-ACRE PARCEL OF LAND, IDENTIFIED AS A PORTION OF LOT 1051 AND ALL OF LOT 1050, ROCKWALL LAKE ESTATES #2 ADDITION, CITY OF ROCKWALL, ROCKWALL COUNTY. TEXAS: AND MORE SPECIFICALLY DESCRIBED AND DEPICTED IN EXHIBIT 'A' OF THIS ORDINANCE; PROVIDING FOR SPECIAL CONDITIONS; PROVIDING FOR A PENALTY OF FINE NOT TO EXCEED THE SUM OF TWO THOUSAND DOLLARS (\$2,000.00) FOR EACH OFFENSE; **PROVIDING FOR A SEVERABILITY CLAUSE; PROVIDING FOR** A REPEALER CLAUSE: PROVIDING FOR AN EFFECTIVE DATE.

WHEREAS, the City has received a request from J. W. Jones for the approval of a Specific Use Permit (SUP) for *Residential Infill in an Established Subdivision* to allow the construction of a single-family home on a 0.33-acre parcel of land being described as a portion of Lot 1051 and all of Lot 1050, Rockwall Lake Estates #2 Addition, City of Rockwall, Rockwall County, Texas, zoned Planned Development District 75 (PD-75) for Single-Family 7 (SF-7) District land uses, addressed as 247 Chris Drive, and being more specifically described and depicted in *Exhibit* 'A' of this ordinance, which herein after shall be referred to as the *Subject Property* and incorporated by reference herein; and

WHEREAS, the Planning and Zoning Commission of the City of Rockwall and the governing body of the City of Rockwall, in compliance with the laws of the State of Texas and the ordinances of the City of Rockwall, have given the requisite notices by publication and otherwise, and have held public hearings and afforded a full and fair hearing to all property owners generally, and to all persons interested in and situated in the affected area and in the vicinity thereof, the governing body in the exercise of its legislative discretion has concluded that the Unified Development Code (UDC) [*Ordinance No. 20-02*] and Planned Development District 75 (PD-75) [*Ordinance No. 16-01*] of the City of Rockwall should be amended as follows:

NOW, THEREFORE, **BE IT ORDAINED** by the City Council of the City of Rockwall, Texas;

SECTION 1. That the Unified Development Code (UDC) [Ordinance No. 20-02] and Planned Development District 75 (PD-75) [Ordinance No. 16-01] of the City of Rockwall, as heretofore amended, be and the same is hereby amended so as to grant a Specific Use Permit (SUP) for Residential Infill in an Established Subdivision to allow the construction of a single-family home in an established subdivision in accordance with Article 04, Permissible Uses, the Unified Development Code (UDC) [Ordinance No. 20-02] on the Subject Property; and,

Z2020-019: SUP for 247 Chris Drive Ordinance No. 20-XX; SUP # S-2XX

SECTION 2. That the Specific Use Permit (SUP) shall be subject to the requirements set forth in Subsection 03.01, *General Residential District Standards*, and Subsection 03.02, *Single-Family Estate 1.5 (SFE-1.5) District*, of Article 05, *District Development Standards*, of the Unified Development Code (UDC) [Ordinance No. 20-02] and to the requirements set forth in Planned Development District 75 (PD-75) [Ordinance No. 16-01] -- as heretofore amended and may be amended in the future -- and the following conditions:

2.1 OPERATIONAL CONDITIONS

The following conditions pertain to the construction of a single-family home on the *Subject Property* and conformance to these operational conditions are required:

- 1) The development of the *Subject Property* shall generally conform to the <u>Residential Plot Plan</u> as depicted in *Exhibit 'B'* of this ordinance.
- The construction of a single-family home on the Subject Property shall generally conform to the <u>Building Elevations</u> depicted in Exhibit 'C' of this ordinance; and,
- 3) Once construction of the single-family home has been completed, inspected, and accepted by the City, this Specific Use Permit (SUP) shall expire, and no further action by the property owner shall be required.

2.2 COMPLIANCE

Approval of this ordinance in accordance with Subsection 02.02, *Specific Use Permits (SUP)* of Article 11, *Development Applications and Review Procedures*, of the Unified Development Code (UDC) will require the *Subject Property* to comply with the following:

 Upon obtaining a Building Permit, should the contractor operating under the guidelines of this ordinance fail to meet the minimum operational requirements set forth herein and outlined in the Unified Development Code (UDC), the City may (*after proper notice*) initiate proceedings to revoke the Specific Use Permit (SUP) in accordance with Subsection 02.02(F), *Revocation*, of Article 11, *Development Applications and Revision Procedures*, of the Unified Development Code (UDC) [Ordinance No. 20-02].

SECTION 3. That the official zoning map of the City be corrected to reflect the changes in zoning described herein.

SECTION 4. That all ordinances of the City of Rockwall in conflict with the provisions of this ordinance be, and the same are hereby repealed to the extent of that conflict.

SECTION 5. Any person, firm, or corporation violating any of the provisions of this ordinance shall be deemed guilty of a misdemeanor and upon conviction shall be punished by a penalty of fine not to exceed the sum of *TWO THOUSAND DOLLARS (\$2,000.00)* for each offence and each and every day such offense shall continue shall be deemed to constitute a separate offense.

SECTION 6. If any section or provision of this ordinance or the application of that section or provision to any person, firm, corporation, situation or circumstance is for any reason judged invalid, the adjudication shall not affect any other section or provision of this ordinance or the application of any other section or provision to any other person, firm, corporation, situation or circumstance, and the City Council declares that it would have adopted the valid portions and applications of the

ordinance without the invalid parts and to this end the provisions of this ordinance shall remain in full force and effect.

SECTION 7. That this ordinance shall take effect immediately from and after its passage.

PASSED AND APPROVED BY THE CITY COUNCIL OF THE CITY OF ROCKWALL, TEXAS, THIS THE 6^{TH} DAY OF JULY, 2020.

	Jim Pruitt, <i>Mayor</i>
ATTEST:	
Kristy Cole, City Secretary	
APPROVED AS TO FORM:	
Frank J. Garza, City Attorney	
1 st Reading: <u>June 15, 2020</u>	
2 nd Reading: July 6, 2020	

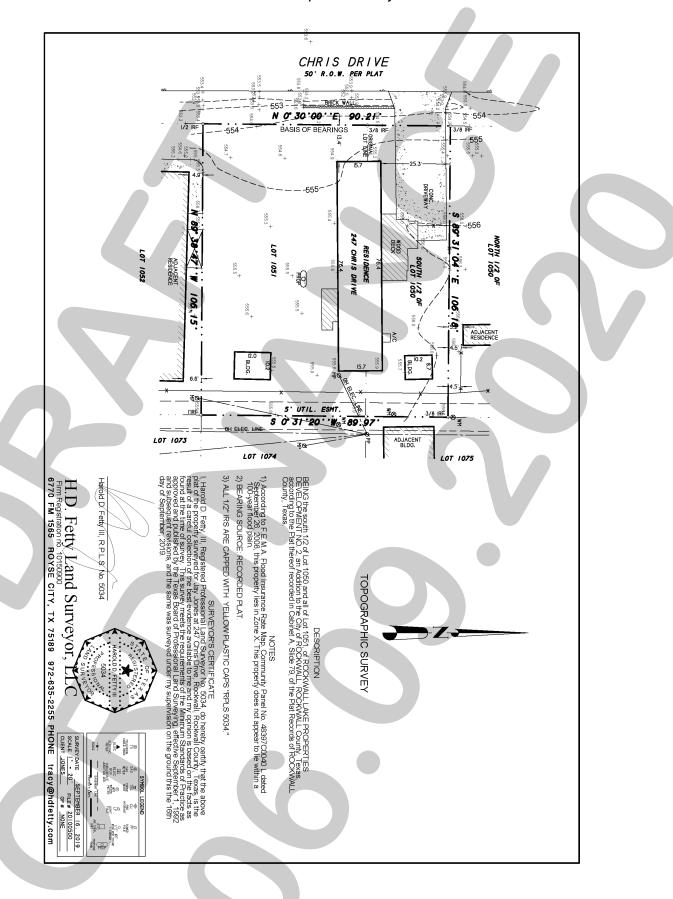
Z2020-019: SUP for 247 Chris Drive Ordinance No. 20-XX; SUP # S-2XX

Exhibit 'A' Location Map and Survey

<u>Address:</u> 247 Chris Drive <u>Legal Description:</u> A Portion of Lot 1051 and all of Lot 1050, Rockwall Lake Estates #2

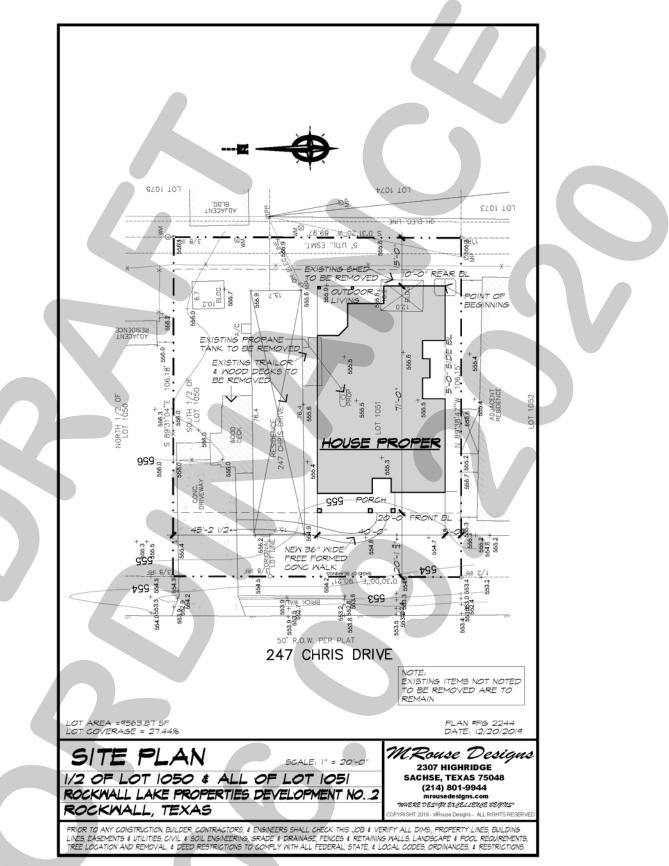


Exhibit 'A' Location Map and Survey



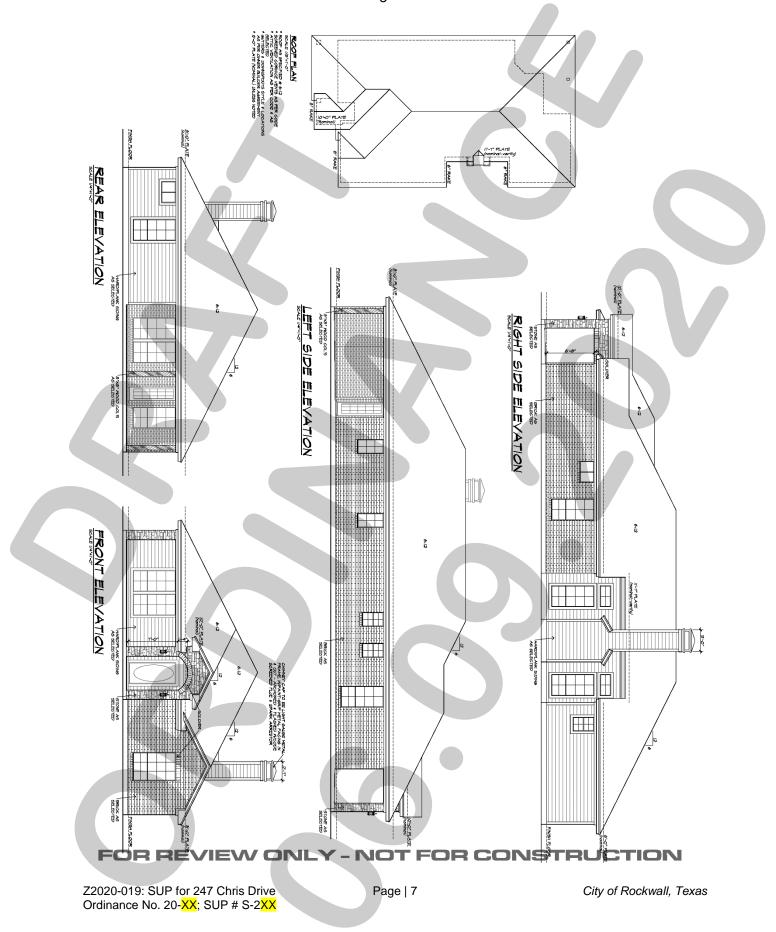
Z2020-019: SUP for 247 Chris Drive Ordinance No. 20-XX; SUP # S-2XX Exhibit 'B':

Residential Plot Plan



Z2020-019: SUP for 247 Chris Drive Ordinance No. 20-XX; SUP # S-2XX

Exhibit 'C': Building Elevations





CITY OF ROCKWALL PLANNING AND ZONING COMMISSION CASE MEMO

PLANNING AND ZONING DEPARTMENT 385 S. GOLIAD STREET • ROCKWALL, TX 75087 PHONE: (972) 771-7745 • EMAIL: PLANNING@ROCKWALL.COM

TO:	Planning and Zoning Commission
DATE:	June 9, 2020
APPLICANT:	Brian Bader
CASE NUMBER:	Z2020-020; Specific Use Permit for a Secondary Living Unit/Guest Quarters/Accessory Dwelling Unit and Carport at 1308 Ridge Road

<u>SUMMARY</u>

Hold a public hearing to discuss and consider a request by Brian Bader on behalf of Victoria Kaprantzas for the approval of a <u>Specific Use Permit (SUP)</u> for Secondary Living Unit/Guest Quarters/Accessory Dwelling Unit and Carport on a 0.81-acre tract of land identified as Tract 27 of the D. Atkins Survey, Abstract No. 1, City of Rockwall, Rockwall County, Texas, zoned Single-Family 10 (SF-10) District, situated within the Scenic Overlay (SOV) District, addressed as 1308 Ridge Road, and take any action necessary.

BACKGROUND

The subject property was annexed by the City Council on June 20, 1959 by *Ordinance No. 59-02*. According to the City's historic zoning maps, the subject property was zoned Single-Family 2 (SF-2) District as of January 3, 1972. As of May 16, 1983, this designation had been changed to Single-Family 10 (SF-10) District. According to the Rockwall Central Appraisal District (RCAD), the single-family home on the subject property was constructed in 1975 and has a building footprint of ~3,276 SF (*2,760 SF of Living Area*). In 1978, a 1,848 SF detached garage was constructed. According to the applicant a portion of this garage was converted into a *Secondary Living Unit/Guest Quarters/Accessory Dwelling Unit*.

Staff should note that prior to submitting this request the applicant began demolition of the existing detached garage without securing a demolition permit; however, upon staff pointing this out before the Planning and Zoning Commission Work Session Meeting, the applicant applied for and was issued a demolition permit (*BLD2020-1303*).

<u>PURPOSE</u>

The applicant -- *Brian Bader* -- is requesting the approval of a Specific Use Permit (SUP) for: [1] a Secondary Living Unit/Guest Quarters/Accessory Dwelling Unit that exceeds more than 30% of the primary structure in conformance with Subsection 02.02(B)(6), Guest Quarters/Secondary Living Unit, of Article 04, Permissible Uses, of the Unified Development Code (UDC), [2] and for a carport attached to a secondary structure that exceeds the maximum square footage permitted for carports as stipulated by Subsection 07.04, Accessory Structure Development Standards, of Article 05, District Development Standards, of the Unified Development Code (UDC).

ADJACENT LAND USES AND ACCESS

The subject property is addressed as 1308 Ridge Road. The land uses adjacent to the subject property are as follows:

- <u>North</u>: Directly north of the subject property are eight (8) tracts of land (*i.e. two* [2] vacant tracts of land and six [6] singlefamily homes) zoned Single-Family 10 (SF-10) District. Beyond this are ten (10) tracts of land with eight (8) single-family homes that have been converted to office buildings. These properties are zoned Planned Development District 53 (PD-53) for Residential-Office (RO) District land uses.
- <u>South</u>: Directly south of the subject property are two (2) vacant parcels of land (*i.e. Lots 1 & 2, Block B, Eagle Point Estates Addition*) zoned Single-Family 10 (SF-10) District. Beyond this are nine (9) single-family homes zoned

Single-Family 10 (SF-10) District. South of this is Becky Lane, which is identified as an *R2* (*residential, two* [2] *lane, undivided roadway*) on the Master Thoroughfare Plan contained in the OURHometown Vision 2040 Comprehensive Plan.

- *East*: Directly east of the subject property is Ridge Road, which is designated as a M4D (*major collector, four [4] lane, divided roadway*) on the City's Master Thoroughfare Plan contained in the OURHometown Vision 2040 Comprehensive Plan. Beyond this is a 3.802-acre parcel of land (*i.e. Lot 6, Block A, Rockwall Commons Addition*) that is currently developed with a 140-unit apartment complex (*i.e. Lakeridge Apartments*). This property is zoned Planned Development District 1 (PD-1) for multifamily land uses.
- <u>West</u>: Directly west of the subject property is the Eagle Point Estates Subdivision, which is zoned Single-Family 10 (SF-10) District and contains 13 single-family residential lots. Also, west of the subject property is the Ridge Road Village Subdivision, which is zoned Single-Family 10 (SF-10) District and contains 185 single-family residential lots. Beyond this is the takeline for Lake Ray Hubbard, followed by the corporate limits for the City of Rockwall.

CHARACTERISTICS OF THE REQUEST

The applicant has submitted an application, site plan, and drawings showing the interior layout of the proposed *Secondary Living Unit/Guest Quarters/Accessory Dwelling Unit*. Based on the site plan, a 28-foot by 21-foot (*i.e. 588 SF*) carport will be constructed on the eastern building façade of the existing 1,848 SF accessory building. Images provided by the applicant show that the carport will be architecturally integrated into the existing accessory building (*i.e. the pitched roof of the carport will be integrated into the pitched roof of the accessory building*), and will be accessible via a 12-foot wide concrete driveway that will be extended from the existing circular concrete drive in front of the primary structure. In addition, a 12-foot by 40-foot (*i.e. 480 SF*) concrete patio will be constructed adjacent to the southern building façade. The floor plan submitted by the applicant shows that the *Secondary Living Unit/Guest Quarters/Accessory Dwelling Unit* will be contained within the existing accessory building, and that the building will not be expanded to accommodate the proposed use. In addition, according to the applicant's letter the metal R-Panel on the exterior of the existing building will be removed and replaced with HardiBoard siding.

CONFORMANCE WITH THE CITY'S CODES

According to the *Permissible Use Charts* contained in Article 04, *Permissible Uses*, of the Unified Development Code (UDC), a *Guest Quarters/Secondary Living Unit* is permitted as an accessory use in the Single-Family 10 (SF-10) District. In addition, Subsection 02.03(B)(6), *Guest Quarters/Secondary Living Unit*, of this Article goes on to state that *Guest Quarters/Secondary Living Units* must be: [1] ancillary to a single-family home, [2] no more than 30% of the area of the primary structure, and [3] not sold or conveyed separately. *Guest Quarters/Secondary Living Units* not meeting these requirements can request a Specific Use Permit (SUP). In this case, the primary structure has a building footprint of ~3,276 SF, which would allow a maximum *Guest Quarters/Secondary Living Unit* of 982.80 SF. The proposed expansion of the existing *Guest Quarters/Secondary Living Unit* would increase the total area of this use to 1,848 SF or 865.20 SF larger than what is permitted by the UDC. Based on this the applicant is requesting a Specific Use Permit (SUP) for the size of the *Guest Quarters/Secondary Living Unit*.

According to Subsection 07.04, *Accessory Structure Development Standards*, of Article 05, *District Development Standards*, of the Unified Development Code (UDC), carports are permitted to be a maximum of 500 SF and should be architecturally integrated into the primary structure. This section goes on to state that, "(a)ccessory buildings or structures not meeting the size requirements stipulated by this section shall require a Specific Use Permit (SUP)." In this case, the applicant is proposing a 588 SF carport, which is 88 SF over what is permitted by the UDC. In addition, the carport will be attached to the existing accessory building and not to the primary structure. Based on these issues, the applicant is requesting a Specific Use Permit (SUP) for the size and location of the carport.

STAFF ANALYSIS

The accessory building at the rear of the subject property was constructed in 1978 and was constructed as a detached garage and *Guest Quarters/Secondary Living Unit*. Staff does not have any information on the square footage breakdown between the *Guest Quarters/Secondary Living Unit* and the detached garage, but -- based on the applicant -- approximately 30% or

~554.40 SF of the existing floor area was dedicated to the *Guest Quarters/Secondary Living Unit* land use. Based on this the applicant's request represents an increase of 70% of the existing *Guest Quarters/Secondary Living Unit* area. Staff should point out that based on the estimate provided by the applicant, the structure is currently in compliance with the floor area requirement (*i.e. 30% of the primary structure*) permitted by-right within the Single-Family 10 (SF-10) District.

Article 13, *Definitions*, of the Unified Development Code (UDC), defines *Guest Quarters/Secondary Living Unit* as "(a)n accessory building designed for the temporary occupancy of guests of the primary dwelling for which there is no remuneration *[money paid for work or a service]* and is not rented or otherwise used as a separate domicile." According to the property owner's letter the purpose of converting this structure is to provide a place for their daughter to live. Based on the floor plan provided by the applicant, the *Guest Quarters/Secondary Living Unit* will consist of two (2) bedrooms, two (2) full bathrooms, a full kitchen, living room, and laundry room. In addition, the proposed carport (*which will be accessible via driveway extension off of the existing circular drive in the front of the primary structure*) will provide two (2) parking spaces for the *Guest Quarters/Secondary Living Unit*.

Staff should point out that the existing structure is located behind the front façade of the primary structure, and only has slight visibility -- *through two (2) vacant lots* -- from Ridge Road. At the rear of the subject property there is a thick tree line impairing visibility of the structure from the alleyway and the adjacent houses to the west of the subject property. In addition, the proposed carport should only add slight visibility of the roofline from Ridge Road. Staff should point out that there are two (2) other detached garages of a similar size to the existing accessory building (*i.e. at 1400 & 1404 Ridge Road*); however, there does not appear to be any other detached *Guest Quarters/Secondary Living Unit* in the area. With all this being said, the approval of a Specific Use Permit (SUP) for a *Guest Quarters/Secondary Living Unit* and carport is a discretionary decision for the City Council, upon a recommendation from the Planning and Zoning Commission.

NOTIFICATIONS

On May 27, 2020, staff mailed 48 notices to property owners and occupants within 500-feet of the subject property. Staff also sent a notice to the Waterstone Homeowner's Association (HOA), which is the only HOA's or Neighborhood Organizations within 1,500-feet of the subject property participating in the Neighborhood Notification Program. Additionally, staff posted a sign on the subject property, and advertised the public hearings in the Rockwall Herald Banner as required by the Unified Development Code (UDC). At the time this report was drafted, staff had not received any notices returned concerning the applicant's request.

CONDITIONS OF APPROVAL

If the Planning and Zoning Commission chooses to recommend approval of the applicant's request to for a Specific Use Permit (SUP) for a *Guest Quarters/Secondary Living Unit/ Accessory Dwelling Unit* and *Carport* that exceed the maximum permissible size, then staff would propose the following conditions of approval:

- (1) The applicant shall be responsible for maintaining compliance with the operational conditions contained in the SUP ordinance and which are detailed as follows:
 - (a) The *Guest Quarters/Secondary Living Unit/Accessory Dwelling Unit* and *Carport* shall generally conform to the concept plan, conceptual building elevations, and conceptual floor plan depicted in *Exhibits 'B'*, 'C' & 'D' of the Specific Use Permit (SUP) ordinance.
 - (b) The Guest Quarters/Secondary Living Unit/Accessory Dwelling Unit shall not exceed a maximum size of 1,848 SF.
 - (c) The Carport shall not exceed a maximum size of 588 SF.
 - (d) The subject property shall not have more than the two (2) accessory structures (*i.e.* [1] guest quarters/secondary *living unit/accessory dwelling unit, and* [2] carport) without amending this Specific Use Permit (SUP).
 - (e) The existing accessory building along the northern property shall be removed from the property prior to the issuance of a building permit for the *Guest Quarters/Secondary Living Unit/Accessory Dwelling* and *Carport*.

- (f) Prior to the acceptance of the *Carport* the existing driveway shall be extended to the accessory structure as depicted in *Exhibit 'B'* of the Specific Use Permit (SUP) ordinance.
- (2) Any construction resulting from the approval of this zoning change shall conform to the requirements set forth by the Unified Development Code (UDC), the International Building Code (IBC), the Rockwall Municipal Code of Ordinances, city adopted engineering and fire codes and with all other applicable regulatory requirements administered and/or enforced by the state and federal government.

	DEVELOPMENT APPI City of Rockwall Planning and Zoning Depar 385 S. Goliad Street Rockwall, Texas 75087	rtment	NOTE: THE APPLICATION IS CITY UNTIL THE PLANNING L SIGNED BELOW. DIRECTOR OF PLANNING: CITY ENGINEER:	NO. Z2020-020 NOT CONSIDERED ACCEPTED BY THE DIRECTOR AND CITY ENGINEER HAVE
Please check the appropriate box below to indicate the type of develop Platting Application Fees: [] Master Plat (\$100.00 + \$15.00 Acre) 1 [] Preliminary Plat (\$200.00 + \$15.00 Acre) 1 [] Final Plat (\$300.00 + \$20.00 Acre) 1 [] Replat (\$300.00 + \$20.00 Acre) 1 [] Amending or Minor Plat (\$150.00) [] Plat Reinstatement Request (\$100.00) Site Plan Application Fees: [] Site Plan (\$250.00 + \$20.00 Acre) 1 [] Amended Site Plan/Elevations/Landscaping Plan (\$100.00)		Zoning [] Zon [] Spe [] PD Other A [] Tre [] Var Notes: 1: In dete	Zoning Application Fees: [] Zoning Change (\$200.00 + \$15.00 Acre) 1 [] Specific Use Permit (\$200.00 + \$15.00 Acre) 1 [] PD Development Plans (\$200.00 + \$15.00 Acre) 1 Other Application Fees: [] Tree Removal (\$75.00) [] Variance Request (\$100.00)	
PROPERTY INFO Address Subdivision General Location	RMATION [PLEASE PRINT] 1308 RidgEROM	rl	Lot	Block
Current Zoning Proposed Zoning Acreage	AN AND PLATTING INFORMATION	Currer Propose urrent]	d Use Lots [P	roposed]
process, and failu OWNER/APPLIC [] Owner Contact Person	PLATS: By checking this box you acknowledge that re to address any of staff's comments by the date p ANT/AGENT INFORMATION [PLEASE Uictoria Kaprantgas Uictoria Kaprantgas 2748 Mira Vista Ln.	provided on the Developr E PRINT/CHECK THE PRIN [] Appl Contact Pe	ment Calendar will result in the MARY CONTACT/ORIGINAL SI licant erson	denial of your case.
City, State & Zip	Rockwall Tx 75032 214:228-7055 eviagric Obotmail.com	City, State P	& Zip Quinto	WTX 68-0943 OctyoFmesquite
NOTARY VERIFIC Before me, the undersig this application to be tru "I hereby certify that I an cover the cost of this app that the City of Rockwan permitted to reproduce of information."	· · · · · · · · · · · · · · · · · · ·	information submitted h his the <u>15</u> day of de information contained ion with this application,	erein is true and correct; and the under 	signed, who stated the information on the application fee of $\$ 2 5 0$, to 20. By signing this application, I agree the public. The City is also authorized and
Notary Public in c	Owner's Signature Uictoria 1 ind for the State of Texas Uicky (NT APPLICATION • CITY OF ROCKWALL • 385 SOUT	Kapintos		My Notary ID # 126778218 Expires March 8, 2023





City of Rockwall

Planning & Zoning Department 385 S. Goliad Street Rockwall, Texas 75032 (P): (972) 771-7745 (W): www.rockwall.com The City of Rockwall GIS maps are continually under development and therefore subject to change without notice. While we endeavor to provide timely and accurate information, we make no guarantees. The City of Rockwall makes no warranty, express or implied, including warranties of merchantability and fitness for a particular purpose. Use of the information is the sole responsibility of the user.

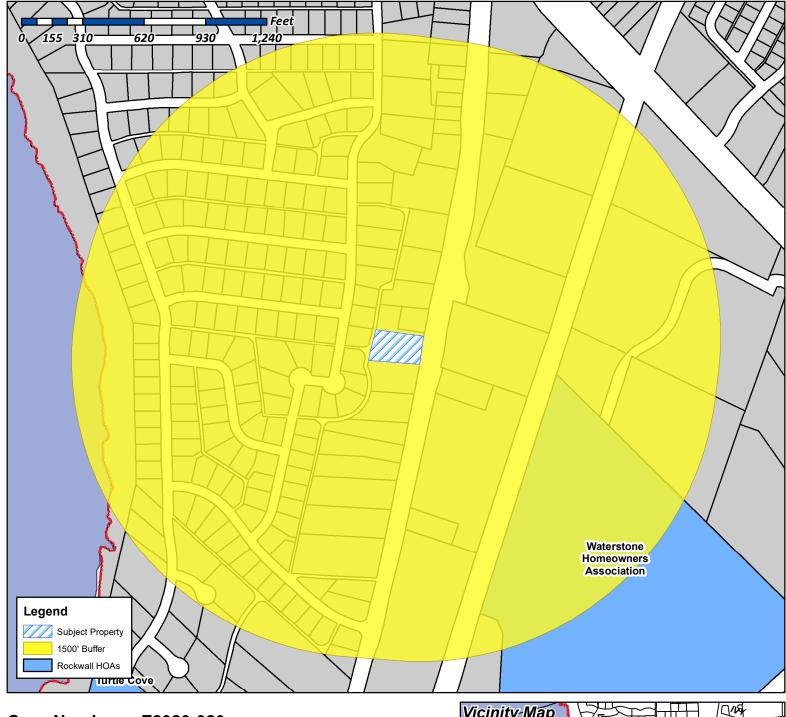


City of Rockwall



The City of Rockwall GIS maps are continually under development and therefore subject to change without notice. While we endeavor to provide timely and accurate information, we make no guarantees. The City of Rockwall makes no warranty, express or implied, including warranties of merchantability and fitness for a particular purpose. Use of the information is the sole responsibility of the user.





Case Number:Z2020-020Case Name:SUP for 1308 Ridge RoadCase Type:Specific Use PermitZoning:Single-Family 10 (SF-10) DistrictCase Address:1308 Ridge Road



Date Created: 5/18/2020 For Questions on this Case Call (972) 771-7745

From:	Gamez, Angelica	
Cc:	Miller, Ryan; Gonzales, David	
Subject:	Neighborhood Notification Program	
Date:	Wednesday, May 20, 2020 11:44:54 AM	
Attachments:	HOA Map (05.18.2020).pdf PUBLIC NOTICE.PDF	

HOA/Neighborhood Association Representative:

Per your participation in the <u>Neighborhood Notification Program</u>, you are receiving this notice to inform your organization that a zoning case has been filed with the City of Rockwall that is located within 1,500-feet of the boundaries of your neighborhood. As the contact listed for your organization, you are encouraged to share this information with the residents of your subdivision. Please find the attached map detailing the property requesting to be rezoned in relation to your subdivision boundaries. Additionally, below is the summary of the zoning case that will be published in the Rockwall Herald Banner on <u>May 29, 2020</u>. The Planning and Zoning Commission will hold a public hearing on <u>Tuesday</u>, June 9, 2020 at 6:00 PM, and the City Council will hold a public hearing on <u>Monday</u>, June 15, 2020 at 6:00 PM. Both hearings will take place at 6:00 PM at City Hall, 385 S. Goliad, Rockwall, TX 75087.

All interested parties are encouraged to submit public comments via email to <u>Planning@rockwall.com</u> at least 30 minutes in advance of the meeting. Please include your name, address, and the case number your comments are referring to. These comments will be read into the record during each of the public hearings. Additional information on all current development cases can be found on the City's website:

https://sites.google.com/site/rockwallplanning/development/development-cases.

Z2020-020 SUP for Secondary Living Unit/Guest Quarters/Accessory Dwelling Unit and Carport for 1308 Ridge Road

Hold a public hearing to discuss and consider a request by Brian Bader on behalf of Victoria Kaprantzas for the approval of a <u>Specific Use Permit (SUP)</u> for Secondary Living Unit/Guest Quarters/Accessory Dwelling Unit and Carport on a 0.81-acre tract of land identified as Tract 27 of the D. Atkins Survey, Abstract No. 1, City of Rockwall, Rockwall County, Texas, zoned Single-Family 10 (SF-10) District, situated within the Scenic Overlay (SOV) District, addressed as 1308 Ridge Road, and take any action necessary.

Thank you,

Angelíca Gamez

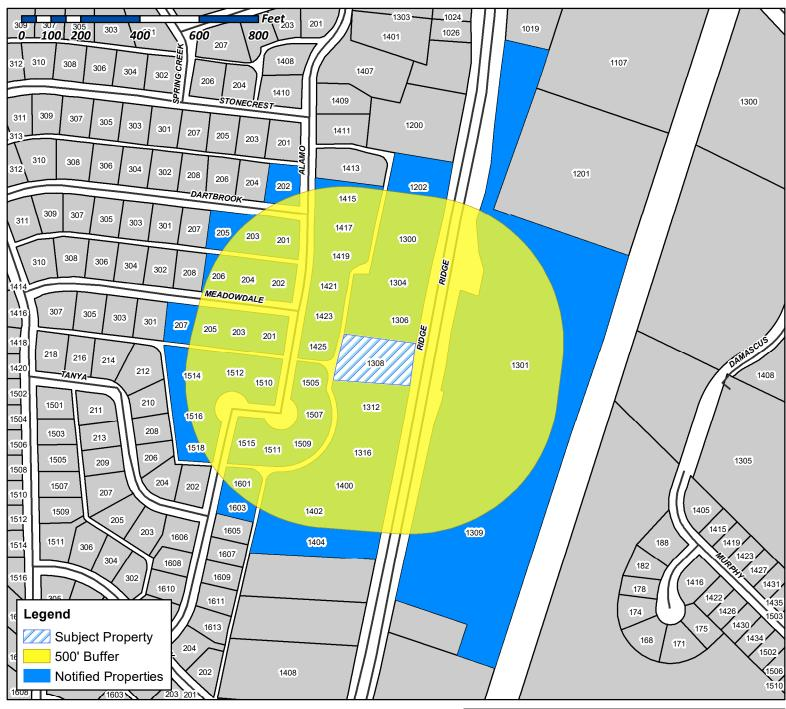
Planning & Zoning Coordinator City of Rockwall 972.771.7745 Office 972.772.6438 Direct http://www.rockwall.com/planning/ This email was scanned by Bitdefender

City of Rockwall

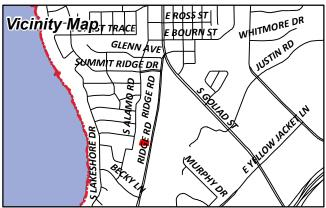


The City of Rockwall GIS maps are continually under development and therefore subject to change without notice. While we endeavor to provide timely and accurate information, we make no guarantees. The City of Rockwall makes no warranty, express or implied, including warranties of merchantability and fitness for a particular purpose. Use of the information is the sole responsibility of the user.





Case Number:Z2020-020Case Name:SUP for 1308 Ridge RoadCase Type:Specific Use PermitZoning:Single-Family 10 (SF-10) DistrictCase Address:1308 Ridge Road



Date Created: 5/18/2020 For Questions on this Case Call (972) 771-7745

VICMAR I LTD & E LOFLAND **105 KAUFMAN ST** ROCKWALL, TX 75087

CURRENT RESIDENT 1300 RIDGE ROCKWALL, TX 75087

CURRENT RESIDENT **1306 RIDGE** ROCKWALL, TX 75087

CURRENT RESIDENT 1312 RIDGE ROCKWALL, TX 75087

MASON RONALD E & GLORIA M 1402 RIDGE RD ROCKWALL, TX 75087

UNDERWOOD MARK ALLAN 1417 S ALAMO ROCKWALL, TX 75087

> ROSS JOSHUA A 1423 S ALAMO RD ROCKWALL, TX 75087

> CURRENT RESIDENT 1507 S ALAMO ROCKWALL, TX 75087

BARRETT HOWARD & MARVALEE 1511 S ALAMO RD ROCKWALL, TX 75087

> CURRENT RESIDENT 1515 S ALAMO ROCKWALL, TX 75087

CURRENT RESIDENT 1202 RIDGE ROCKWALL, TX 75087

CURRENT RESIDENT 1301 RIDGE ROCKWALL, TX 75087

CURRENT RESIDENT 1308 RIDGE ROCKWALL, TX 75087

CURRENT RESIDENT 1316 RIDGE ROCKWALL, TX 75087

ROGERS FAMILY LIVING TRUST MICHAEL WAYNE ROGERS AND RELLA VILLASANA ROGERS TRUSTEES 1404 RIDGE RD ROCKWALL, TX 75087

> 1419 S ALAMO RD ROCKWALL, TX 75087

PINNELL CHARLES C & GENEVA 1425 S ALAMO RD ROCKWALL, TX 75087

> 1509 S ALAMO ROCKWALL, TX 75087

1512 S ALAMO RD ROCKWALL, TX 75087

CURRENT RESIDENT 1516 S ALAMO ROCKWALL, TX 75087

STEGMAN WILLIAM JR 12640 EAST NORTHWEST HWY SUITE 409 DALLAS, TX 75228

> JACOBS DAVID R & BEVERLY 1304 RIDGE RD ROCKWALL, TX 75087

> > CURRENT RESIDENT 1309 RIDGE ROCKWALL, TX 75087

> > CURRENT RESIDENT 1400 RIDGE ROCKWALL, TX 75087

GILLOCK MICHAEL J AND JEANETTE L 1415 S ALAMO RD ROCKWALL, TX 75087

> DEEN JASON AND JENNIFER 1421 S ALAMO RD ROCKWALL, TX 75087

> > CURRENT RESIDENT 1505 S ALAMO ROCKWALL, TX 75087

PARRISH GERALD L JR AND JENNIFER F 1510 S ALAMO RD ROCKWALL, TX 75087

> CURRENT RESIDENT 1514 S ALAMO ROCKWALL, TX 75087

CARLSEN SCOTT & JAMIE 1518 S ALAMO ROCKWALL, TX 75087

CURRENT RESIDENT

SCROGGS JUSTIN D

BROOKS RICHARD L

BALLI DAVID OMAR AND EMILY FARRIS 1592 EDMONDSON TRL ROCKWALL, TX 75087

T ROCKWALL APARTMENTS TX LLC 16600 DALLAS PARKWAY SUITE 300 DALLAS, TX 75248

> VIZZINI SABARINA L 201 MEADOWDALE DR ROCKWALL, TX 75087

MURPHREE MICHAEL G AND AMANDA L 203 DARTBROOK ROCKWALL, TX 75087

> NOLAN DANIEL & DENISE 205 DARTBROOK ROCKWALL, TX 75087

CURRENT RESIDENT 207 MEADOWDALE ROCKWALL, TX 75087

101 HUBBARD DR LLC 2701 SUNSET RIDGE DR SUITE 610 ROCKWALL, TX 75032

WON HOME CORPORATION 4321 BUCKNELL DRIVE GARLAND, TX 75042

SLAUGHTER RICHARD E JR PO BOX 1717 ROCKWALL, TX 75087 WEDDLE TRUST JOHN C WEDDLE AND PAULETTE S WEDDLE TRUSTEES 1601 S ALAMO RD ROCKWALL, TX 75087

> T ROCKWALL PHASE 2 LLC 16600 DALLAS PKWY SUITE 300 DALLAS, TX 75248

> > BARNHILL BARNEY 202 DARTBROOK ROCKWALL, TX 75087

HERRIN MARVIN ET UX 203 MEADOWDALE DR ROCKWALL, TX 75087

DICKSON JUDITH TAYLOR & KENNETH D 205 MEADOWDALE DR ROCKWALL, TX 75087

> CAMERON LAND HOLDINGS LLC 2081 WHITNEY BAY DR ROCKWALL, TX 75087

ROCKWALL COMMONS LLC 341 VERACLIFF CT OVIEDO, FL 32765

GREEN KRIS 5626 CAMBRIA DRIVE ROCKWALL, TX 75032

PEOPLES BILLY W PO BOX 35 ROCKWALL, TX 75087 LYLE WILLIAM M JR & ERICA 1603 S ALAMO RD ROCKWALL, TX 75087

> HOTT SARI D 201 DARTBROOK ROCKWALL, TX 75087

HIRIGOYEN IGNACIO A & LISA RAE 202 MEADOWDALE DRIVE ROCKWALL, TX 75087

> TSARDOULIAS HRISTOS 204 MEADOWDALE DRIVE ROCKWALL, TX 75087

HAIGNEY PETER F 206 MEADOWDALE DR ROCKWALL, TX 75087

BOBST DANIEL W AND JENNIFER L 2701 SUNSET RIDGE SUITE 610 ROCKWALL, TX 75032

REID STEPHEN M II AND JAN K 3437 W 7TH ST #123 FORT WORTH, TX 76107

KEEGAN MARTHA SUE LIBERTY HEIGHTS GRACIOUS RETIREMENT LIVING 936 W. YELLOW JACKET LANE ROCKWALL, TX 75087

CRUSE ROBERT B AND MARGARET A PO BOX 5468 ROCKWALL, TX 75087



To Whom It May Concern:

EMAIL: PLANNING@ROCKWALL.COM

You are hereby notified that the City of Rockwall Planning and Zoning Commission and City Council will consider the following application:

Case No. Z2020-020: SUP for Secondary Living Unit/Guest Quarters/Accessory Dwelling Unit and Carport for 1308 Ridge Road

Hold a public hearing to discuss and consider a request by Brian Bader on behalf of Victoria Kaprantzas for the approval of a Specific Use Permit (SUP) for Secondary Living Unit/Guest Quarters/Accessory Dwelling Unit and Carport on a 0.81-acre tract of land identified as Tract 27 of the D. Atkins Survey, Abstract No. 1, City of Rockwall, Rockwall County, Texas, zoned Single-Family 10 (SF-10) District, situated within the Scenic Overlay (SOV) District, addressed as 1308 Ridge Road, and take any action necessary.

For the purpose of considering the effects of such a request, the Planning and Zoning Commission will hold a public hearing on **Tuesday**, 6/9/2020 at 6:00 p.m., and the City Council will hold a public hearing on **Monday**, 6/15/2020 at 6:00 p.m. These hearings will be held in the City Council Chambers at City Hall, 385 S. Goliad Street.

As an interested property owner, you are encouraged to submit public comments via email to <u>Planning@rockwall.com</u> at least 30 minutes in advance of the meeting. Please include your name, address, and the case number your comments are referring to. Alternatively, you may fill out and return this form to:

Ryan Miller Rockwall Planning and Zoning Dept. 385 S. Goliad Street Rockwall, TX 75087

Your comments must be received by 6/15/2020 to ensure they are included in the information provided to the City Council.

Sincerely,

Ryan Miller, AICP Director of Planning & Zoning



MORE INFORMATION ON THIS CASE CAN BE FOUND ON THE CITY'S WEBSITE:

HTTPS://SITES.GOOGLE.COM/SITE/ROCKWALLPLANNING/DEVELOPMENT/DEVELOPMENT-CASES

Case No. Z2020-020: SUP for Secondary Living Unit/Guest Quarters/Accessory Dwelling Unit and Carport for 1308 Ridge Road

Please place a check mark on the appropriate line below:

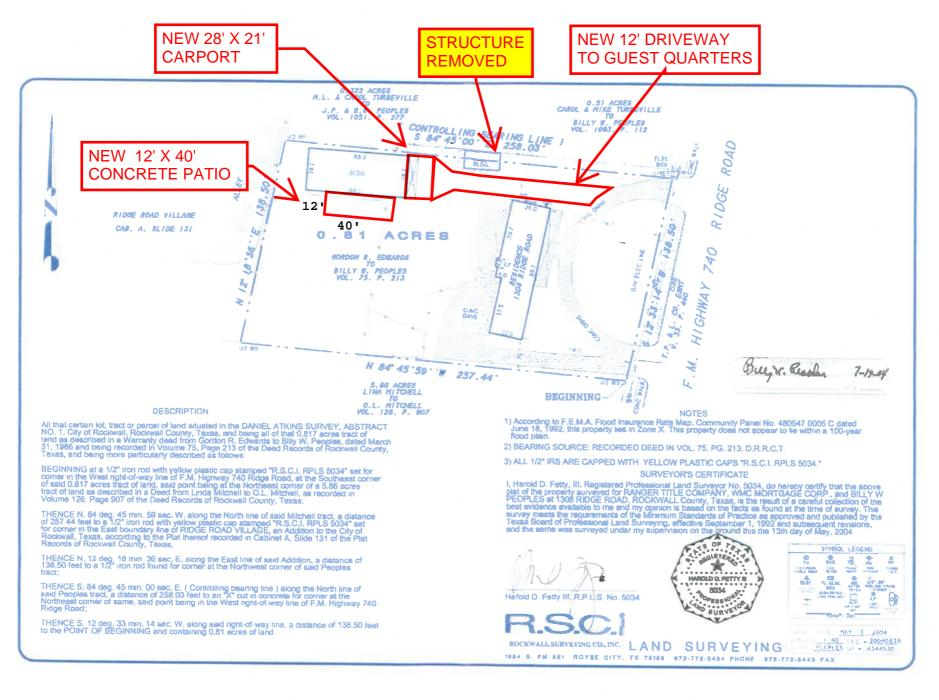
I am in favor of the request for the reasons listed below.

I am opposed to the request for the reasons listed below.

Name:		
Address:		

Tex. Loc. Gov. Code, Sec. 211.006 (d) If a proposed change to a regulation or boundary is protested in accordance with this subsection, the proposed change must receive, in order to take effect, the affirmative vote of at least three-fourths of all members of the governing body. The protest must be written and signed by the owners of at least 20 percent of either: (1) the area of the lots or land covered by the proposed change; or (2) the area of the lots or land immediately adjoining the area covered by the proposed change and extending 200 feet from that area.

PLEASE SEE LOCATION MAP OF SUBJECT PROPERTY ON THE BACK OF THIS NOTICE



















CITY OF ROCKWALL

ORDINANCE NO. 20-XX

SPECIFIC USE PERMIT NO. <u>S-XXX</u>

AN ORDINANCE OF THE CITY COUNCIL OF THE CITY OF ROCKWALL, TEXAS, AMENDING THE UNIFIED DEVELOPMENT CODE (UDC) [ORDINANCE NO. 20-02] OF THE CITY OF ROCKWALL, ROCKWALL COUNTY, TEXAS, AS PREVIOUSLY AMENDED, SO AS TO GRANT A SPECIFIC USE PERMIT (SUP) ТО ALLOW Α **GUEST** QUARTERS/SECONDARY LIVING UNIT/ACCESSORY DWELLING UNIT AND CARPORT THAT EXCEED THE MAXIMUM ALLOWABLE SIZE ON A 0.81-ACRE TRACT OF LAND IDENTIFIED AS TRACT 27 OF THE D. ATKINS SURVEY, ABSTRACT NO. 1, CITY OF ROCKWALL, ROCKWALL COUNTY, TEXAS; AND MORE SPECIFICALLY DEPICTED AND DESCRIBED IN EXHIBIT 'A' OF THIS ORDINANCE; PROVIDING FOR SPECIAL CONDITIONS; PROVIDING FOR A PENALTY OF FINE NOT TO EXCEED THE SUM OF TWO THOUSAND DOLLARS (\$2,000.00) FOR EACH OFFENSE; PROVIDING FOR A SEVERABILITY CLAUSE; PROVIDING FOR A REPEALER CLAUSE; PROVIDING FOR AN EFFECTIVE DATE.

WHEREAS, the City has received a request from Brian Bader on behalf of Victoria Kaprantzas for the approval of a Specific Use Permit (SUP) to allow a *Guest Quarters/Secondary Living Unit/Accessory Dwelling Unit* and *Carport* that exceed the maximum allowable size on a 0.81-acre tract of land identified as Tract 27 of the D. Atkins Survey, Abstract No. 1, City of Rockwall, Rockwall County, Texas, zoned Single-Family 10 (SF-10) District, situated within the Scenic Overlay (SOV) District, addressed as 1308 Ridge Road, and being more specifically depicted and described in *Exhibit 'A'* of this ordinance, which herein after shall be referred to as the *Subject Property* and incorporated by reference herein; and

WHEREAS, the Planning and Zoning Commission of the City of Rockwall and the governing body of the City of Rockwall, in compliance with the laws of the State of Texas and the ordinances of the City of Rockwall, have given the requisite notices by publication and otherwise, and have held public hearings and afforded a full and fair hearing to all property owners generally, and to all persons interested in and situated in the affected area and in the vicinity thereof, the governing body in the exercise of its legislative discretion has concluded that the Unified Development Code (UDC) [Ordinance No. 20-02] of the City of Rockwall should be amended as follows:

NOW, THEREFORE, BE IT ORDAINED by the City Council of the City of Rockwall, Texas;

SECTION 1. That the Unified Development Code (UDC) [Ordinance No. 20-02] of the City of Rockwall, as heretofore amended, be and the same is hereby amended so as to grant a Specific Use Permit (SUP) allowing a *Guest Quarters/Secondary Living Unit/Accessory Dwelling Unit* and *Carport* as stipulated by Subsection 02.03, *Conditional Land Use Standards*, of Article 04, *Permissible Uses*, and Subsection 07.04, *Accessory Structure Development Standards*, of Article 05, *District Development Standards*, of the Unified Development Code (UDC) [Ordinance No. 20-02] on the Subject Property; and,

Z2020-020: SUP for a Guest Quarter and Carport Page | 1 Ordinance No. 20-XX; SUP # S-2XX City of Rockwall, Texas

SECTION 2. That the Specific Use Permit (SUP) shall be subject to the requirements set forth in Subsection 02.03, *Conditional Land Use Standards*, of Article 04, *Permissible Uses*, and Subsection 07.04, *Accessory Structure Development Standards*, of Article 05, *District Development Standards*, of the Unified Development Code (UDC) [*Ordinance No. 20-20*] -- as heretofore amended and as may be amended in the future --, and to the following conditions:

2.1. OPERATIONAL CONDITIONS

The following conditions pertain to the operation of a *Guest Quarters/Secondary Living Unit/Accessory Dwelling* and *Carport* on the *Subject Property* and conformance to these conditions are required for continued operations:

- (1) The Guest Quarters/Secondary Living Unit/Accessory Dwelling Unit and Carport shall generally conform to the concept plan, conceptual building elevations, and conceptual floor plan depicted in Exhibits 'B', 'C' & 'D' of this ordinance.
- (2) The Guest Quarters/Secondary Living Unit/Accessory Dwelling Unit shall not exceed a maximum size of 1,848 SF.
- (3) The Carport shall not exceed a maximum size of 588 SF.
- (4) The subject property shall not have more than the two (2) accessory structures (*i.e.* [1] guest quarters/secondary living unit/accessory dwelling unit, and [2] carport) without amending this Specific Use Permit (SUP).
- (5) The existing accessory building along the northern property shall be removed from the property prior to the issuance of a building permit for the *Guest Quarters/Secondary Living Unit/Accessory Dwelling* and *Carport*.
- (6) Prior to the acceptance of the *Carport* the existing driveway shall be extended to the accessory structure as depicted in *Exhibit 'B'* of this ordinance.

2.2. COMPLIANCE

Approval of this ordinance in accordance with Subsection 02.02, *Specific Use Permits (SUP)*, of Article 11, *Development Applications and Review Procedures*, of the Unified Development Code (UDC) will require compliance to the following:

(1) Upon obtaining a building permit, should the homeowner fail to meet the minimum operational requirements set forth herein and outline in the Unified Development Code (UDC), the City Council may (after proper notice) initiate proceedings to revoke the Specific Use Permit (SUP) in accordance with Section 2.02(F), Revocation, of Article 11, Development Applications and Review Procedures, of the Unified Development Code (UDC).

SECTION 3. That the official zoning map of the City be corrected to reflect the changes in zoning described herein.

SECTION 4. That all ordinances of the City of Rockwall in conflict with the provisions of this ordinance be, and the same are hereby repealed to the extent of that conflict.

SECTION 5. Any person, firm, or corporation violating any of the provisions of this ordinance shall be deemed guilty of a misdemeanor and upon conviction shall be punished by a penalty of fine not to exceed the sum of *TWO THOUSAND DOLLARS (\$2,000.00)* for each offence and each and every day such offense shall continue shall be deemed to constitute a separate offense.

SECTION 6. If any section or provision of this ordinance or the application of that section or provision to any person, firm, corporation, situation or circumstance is for any reason judged invalid, the adjudication shall not affect any other section or provision of this ordinance or the application of any other section or provision to any other person, firm, corporation, situation or circumstance, and the City Council declares that it would have adopted the valid portions and applications of the ordinance without the invalid parts and to this end the provisions of this ordinance shall remain in full force and effect.

SECTION 7. That this ordinance shall take effect immediately from and after its passage.

PASSED AND APPROVED BY THE CITY COUNCIL OF THE CITY OF ROCKWALL, TEXAS, THIS THE 6TH DAY OF JULY, 2020.

Jim Pruitt, Mayor
ATTEST:
Kristy Cole, City Secretary
APPROVED AS TO FORM:
Frank J. Garza, <i>City Attorney</i>
1 st Reading: <u>June 15, 2020</u>
2 nd Reading: <u>July 6, 2020</u>

Exhibit 'A'

Location Map

<u>Address:</u> 1308 Ridge Road <u>Legal Description:</u> Tract 27 of the D. Atkins Survey, Abstract No. 1



Z2020-020: SUP for a Guest Quarter and Carport Page | 4 Ordinance No. 20-XX; SUP # S-2XX

City of Rockwall, Texas

Exhibit 'B': Concept Plan

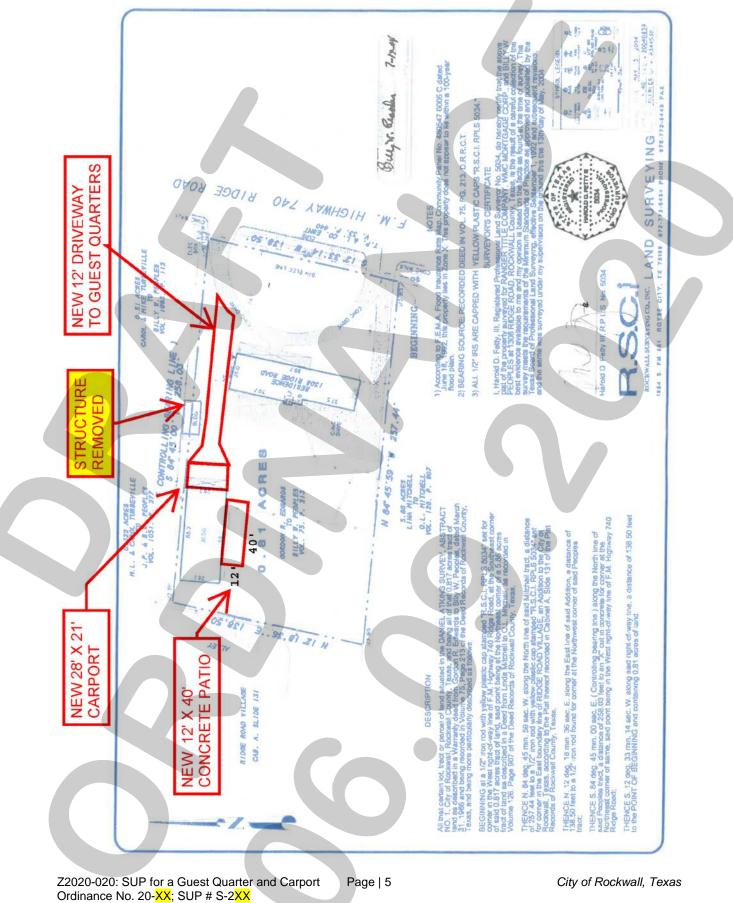


Exhibit 'C': Conceptual Building Elevations



Exhibit 'D': Conceptual Floor Plan





CITY OF ROCKWALL

PLANNING AND ZONING COMMISSION CASE MEMO

PLANNING AND ZONING DEPARTMENT 385 S. GOLIAD STREET • ROCKWALL, TX 75087 PHONE: (972) 771-7745 • EMAIL: PLANNING@ROCKWALL.COM

TO:	Planning and Zoning Commission
DATE:	June 9, 2020
APPLICANT:	Donald and Cathy Wallace
CASE NUMBER:	Z2020-021; Zoning Change from Agricultural (AG) District to Single-Family Estate 2.0 (SFE- 2.0) District at Wallace Lane and Horizon Road [FM-3097]

SUMMARY

Hold a public hearing to discuss and consider a request by Donald and Cathy Wallace for the approval of a <u>Zoning Change</u> from an Agricultural (AG) District to a Single-Family Estate 2.0 (SFE-2.0) District for a four (4) acre tract of land identified as a portion of Tract 44-01 of the W. W. Ford Survey, Abstract No. 80, City of Rockwall, Rockwall County, Texas, zoned Agricultural (AG) District, generally located northeast of the intersection of H. Wallace Lane and Horizon Road [*FM-3097*], and take any action necessary.

BACKGROUND

The subject property is a four (4) acre portion of a larger tract of land that is situated within the W.W. Ford Survey, Abstract No. 80 and is generally located at the northwest quadrant of the intersection of H. Wallace Lane and Horizon Road [*FM-3097*], and is commonly referred to as the *Wallace Tract*. The City Council approved *Ordinance No. 08-13*, annexing the subject property on February 18, 2008. At the time of annexation, the subject property was zoned as Agricultural (AG) District. No portion of the subject property has been rezoned since the property was annexed.

<u>PURPOSE</u>

On May 15, 2020, the applicants -- *Donald and Cathy Wallace* -- submitted an application requesting to change the zoning of the *subject property* from an Agricultural (AG) District to a Single-Family Estate 2.0 (SFE-2.0) District.

ADJACENT LAND USES AND ACCESS

The subject property is generally located at the northwest quadrant of the intersection of H. Wallace Lane and Horizon Road [*FM-3097*]. The land uses adjacent to the subject property are as follows:

- <u>North</u>: Directly north of the subject property is County Line Road, which is identified as a *Minor Collector* on the City's Master Thoroughfare Plan contained in the Comprehensive Plan. Beyond this thoroughfare is the eastside of the Lake Rockwall Estates subdivision, which is zoned Planned Development District 75 (PD-75) [*Ordinance No. 16-01*] for Single-Family 7 (SF-7) District land uses. Adjacent to this property on the eastside of Lake Rockwall Estates is an 84.0-acre vacant tract of land being a portion of a larger 144.0-acre tract of land identified as Tract 3 of the J. R. Johnson Survey, Abstract No. 128. This property is zoned Agricultural (AG) District.
- <u>South</u>: Directly south of the subject property is Horizon Road [*FM*-3097], which is designated as a M4D (*i.e. major collector, four [4] lane, divided roadway*) on the City's Master Thoroughfare Plan. Beyond this is the City's corporate boundaries followed by the City of Heath. On the eastside, south of the subject property is H. Wallace Lane, which is identified as a *Minor Collector* on the City's Master Thoroughfare Plan. Beyond this are several residential land uses zoned Agricultural (AG) and Single-Family Estate 1.5 & 2.0 (SFE-1.5 & SFE-2.0) Districts. In addition, there are several office buildings zoned Planned Development District 57 (PD-57) for Commercial (C) District land uses. These uses are a part of the Alliance Addition office park.

- *East.* Directly east of the subject property is H. Wallace Lane, which is identified as a *Minor Collector* on the City's Master Thoroughfare Plan. Beyond this are the Oaks of Buffalo Way and Willowcrest Estates Subdivisions, which consist of 91 single-family residential lots. These subdivisions are zoned Single-Family Estate 1.5 (SFE-1.5) District and Planned Development District 51 (PD-51) for single-family estate land uses.
- <u>West</u>: Directly west of the subject property are several non-residential properties zoned Commercial (C) District. Beyond this is Ranch Trail Road, which is identified as a *Minor Collector* on the City's Master Thoroughfare Plan.

CHARACTERISTICS OF THE REQUEST

The applicant is requesting to rezone the four (4) acre portion of subject property from an Agricultural (AG) District to a Single-Family Estate 2.0 (SFE-2.0) District for the purpose of constructing a single-family residential home on each of the two (2) acre lots. It should be noted that the applicant will be required to final plat the four (4) acre tract into two (2) buildable lots in order to construct the homes.

INFRASTRUCTURE

Based on the applicant's submittal the following infrastructure is required:

Water Improvements

The Water Distribution Master Plan indicates that a 12-inch waterline will be constructed in the front of these properties in the future. The applicant will be required to dedicate a 20-foot utility easement at the front property line at the time of platting in order to accommodate the installation of the water line.

Sewer Improvements

Since City sanity sewer lines are greater than 100-feet from the subject property and the proposed lots will both be greater than 1½-acre in size, the applicant will need to provide an On-Site Sewage Facility (OSSF) meeting the City of Rockwall and Rockwall County's standards.

<u>Roadways</u>

The Master Thoroughfare Plan contained in the Comprehensive Plan indicates <u>*H. Wallace Lane*</u> is identified as a *Minor Collector*, which requires a minimum of a 60-foot right-of-way with a 41-foot, *back-to-back* roadway. The applicant is responsible dedicating any additional right-of-way (*i.e. as measured 30-feet from the centerline of the roadway*) necessary for this roadway at the time final plat.

CONFORMANCE WITH THE CITY'S CODES

According to Subsection 03.03, *Single-Family Estate 2.0 (SFE-2.0) District*, of Article 05, *District Development Standards*, of the Unified Development Code (UDC), "(t)he Single-Family Estate 2.0 (SFE-2.0) District is the proper zoning classification for rural, estate lots that are a minimum of two (2) acres in size ... (t)hese developments are typically in the City's hinterland, away from higher density residential developments and non-residential developments; however, they may be used in areas closer to the periphery of the City's developed areas, where they will serve as a logical transition to an estate or rural area." In this case, this portion of the *Wallace Tract (i.e. 259.924-acres)* was annexed into the City in 2008 and is primarily agriculturally used land. Staff should note that the majority of the properties adjacent to H. Wallace Lane are zoned Agricultural (AG) District, with the exception of two (2) properties that were rezoned in the past creating four (4) Single-Family Estate Lots (*i.e. SFE-2.0 & SFE-1.5*). If the applicant's zoning request is approved, the subject property will be required to conform to all of the requirements stipulated for the Single-Family Estate 2.0 (SF-2.0) District, which are summarized as follows:

Development Standards	Single-Family Estate 2.0 (SF-2.0) District
Number of Dwelling Units/Lot	1.0
Number of Dwelling Units/Acre	1.0
Minimum Dwelling Unit	2,200 SF
Minimum Lot Area	87,120 SF
Minimum Lot Width	150-Feet
Minimum Lot Depth	250-Feet
Minimum Front Yard Setback	50-Feet
Minimum Lot Area Minimum Lot Width Minimum Lot Depth	87,120 SF 150-Feet 250-Feet

Minimum Rear Yard Setback	10-Feet
Minimum Side Yard Setback	25-Feet
Between Buildings	10-Feet
Building Height	36-Feet
Maximum Lot Coverage	35%
Required Parking Spaces	2

CONFORMANCE WITH OURHOMETOWN VISION 2040 COMPREHENSIVE PLAN

The OURHometown Vision 2040 Comprehensive Plan indicates that the subject property is located in the *Southwest Residential District* and is designated for *Low Density Residential (LDR)* land uses. The applicant's request, to change the zoning of the subject property from an Agricultural (AG) District to a Single-Family Estate 2.0 (SFE-2.0) District, is in conformance with the *Low Density Residential (LDR)* designation. In addition, the OURHometown Vision 2040 Comprehensive Plan seeks to "...(p)reserve the City's current residential to non-residential land use ratio (*i.e. 80% Residential; 20% Commercial*) in order to maintain a balance mix of land uses for fiscal sustainability ..." [*Section 02.01; CH. 1; Page 1-1*]. The *Land Use Plan* contained in the Comprehensive Plan was created to guide the City toward the desired 80% residential to 20% non-residential land use balance. Currently, the land use balance is at 75.90% residential land uses to 24.10% non-residential land uses. Since this request is in conformance with the *Land Use Plan*, the land use ratio will remain unchanged if approved.

NOTIFICATIONS

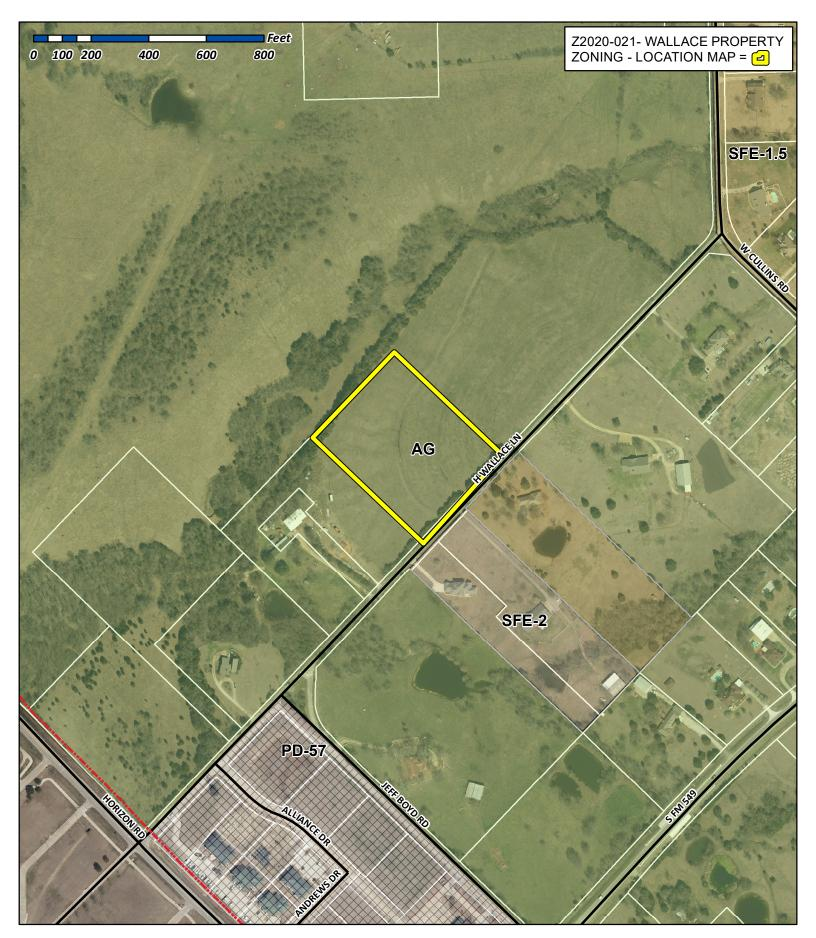
On May 29, 2020, staff notified eight (8) property owners and occupants within 500-feet of the subject property. There are no Homeowners Association's (HOA's)/Neighborhood Associations within 1,500-feet of the subject property participating in the HOA/Neighborhood Notification Program. At the time this report was written, staff had not received any notices regarding the applicant's request.

CONDITIONS OF APPROVAL

If the Planning and Zoning Commission chooses to recommend approval of the applicant's request to rezone the subject property from an *Agricultural (AG) District* to a *Single-Family Estate 2.0 (SFE 2.0) District*, then staff would propose the following conditions of approval:

(1) Any construction resulting from the approval of this zoning change shall conform to the requirements set forth by the Unified Development Code (UDC), the International Building Code (IBC), the Rockwall Municipal Code of Ordinances, city adopted engineering and fire codes and with all other applicable regulatory requirements administered and/or enforced by the state and federal government.

	DEVELOPMEN City of Rockwall Planning and Zonin 385 S. Goliad Street Rockwall, Texas 75087	g Department		<u>NOTE:</u> THI CITY UNTI SIGNED BL	& ZONING CASE APPLICATION IS THE PLANNING I LOW. OF PLANNING:		20–02(DACCEPTED BY THE TY ENGINEER HAVE
Please check the app	propriate box below to indicat	e the type of develo	pment req	uest (SELE	CT ONLY ONE	BOX]:	
 [] Preliminary Plat [] Final Plat (\$300) [] Replat (\$300.00) [] Amending or M [] Plat Reinstatem Site Plan Application [] Site Plan (\$250) 	00.00 + \$15.00 Acre) ¹ (\$200.00 + \$15.00 Acre) ¹ .00 + \$20.00 Acre) ¹ + \$20.00 Acre) ¹ inor Plat (\$150.00) ent Request (\$100.00) on Fees:	, (\$100.00)	[√] Zon [] Spe [] PD Other ↓ [] Tree [] Var Notes: ½ In dete	cific Use Pe Developme Application e Removal (iance Requi ermining the	(\$200.00 + \$15 rmit (\$200.00 + nt Plans (\$200.0 Fees: \$75.00) est (\$100.00) ee, please use the	\$15.00 Acre) ¹ 00 + \$15.00 Acre exact acreage wh	e) ¹ en multiplying by the d up to one (1) acre.
PROPERTY INFO	RMATION (PLEASE PRINT)						
Address	ADJACENT TO 330	H. WAUACE L	N. RO	CKWAU	TX 75	032	
Subdivision	WALLACE TRACT				Lot	E	Block
General Location	HORIZON / WALLAN	LE LN.					
ZONING, SITE PL	AN AND PLATTING INFO		PRINT)				
Current Zoning	AG/FARM		Currer	nt Use	AG/FAR	M	
Proposed Zoning	RESIDENTIAL		Propose	d Use	SINGLE	FAMILY	RES.
Acreage	4	Lots [Current]	1		Lots [P	roposed]	2
	PLATS: By checking this box you ack						
	e to address any of staff's comments ANT/AGENT INFORMATI		•			a and a second	
	DONALD & CATHY V		[] App			UNATURES ARE I	legoikebj
	CATHY WALLACE		Contact P	erson			
Address	330 H. WALLACE	LN	Ad	dress			
City, State & Zip	RUCKWALL, TX -	15032	City, State	& Zip			
Phone	214-668-7752		Ρ	hone			
E-Mail	catlyn 52@gma	ail.com	E	-Mail			
this application to be true	ed authority, on this day personally a e and certified the following:						ted the information on
cover the cost of this app that the City of Rockwall	the owner for the purpose of this ap lication, has been paid to the City of f (i.e. "City") is authorized and permi ny copyrighted information submitte	Rockwall on this the /> Itted to provide informat	day of tion contained	MAY	, 20, 20 application to th	20 . By signing the public. The Cit	this application, I agree y is also authorized and
Given under my hand and	d seal of office on this the	day of May Vallace	202	2	A A A	MISTLA. Notary Public, Comm Expire	State of Texas s 08-21-2022
Notary Public in a	nd for the State of Texas M.	t. A +			My Comm	ission Expires	
DEVELOPMENT APPLICATION + CITY OF ROCKWALL + 355 SOLITE SOLITE SOLITE SOLITE STATE + 12 1972) F2 773 + 11 1972 771 7727							





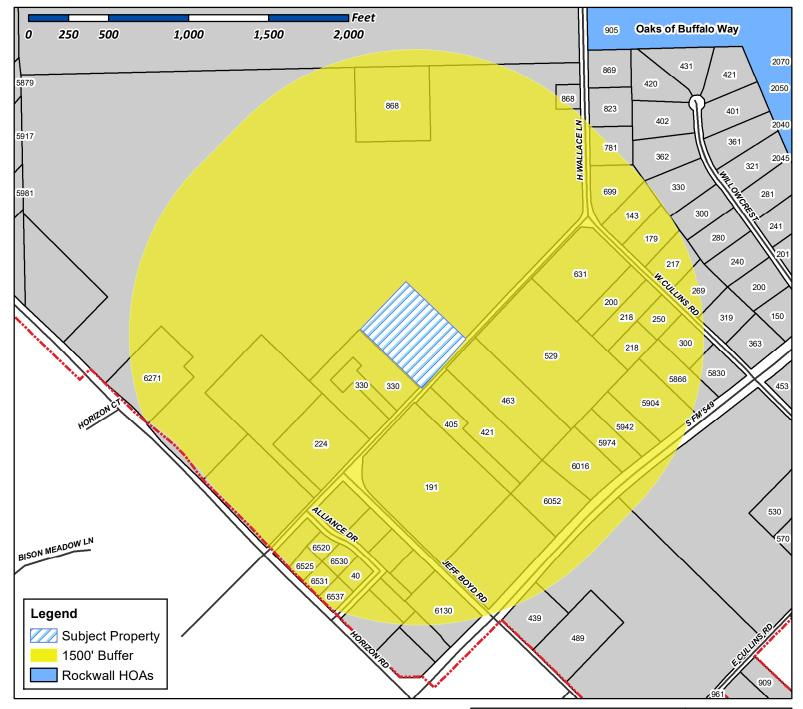
Planning & Zoning Department 385 S. Goliad Street Rockwall, Texas 75032 (P): (972) 771-7745 (W): www.rockwall.com The City of Rockwall GIS maps are continually under development and therefore subject to change without notice. While we endeavor to provide timely and accurate information, we make no guarantees. The City of Rockwall makes no warranty, express or implied, including warranties of merchantability and fitness for a particular purpose. Use of the information is the sole responsibility of the user.



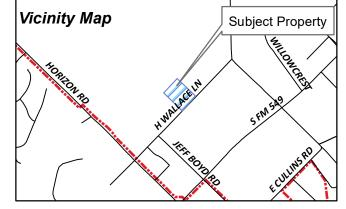


Planning & Zoning Department 385 S. Goliad Street Rockwall, Texas 75087 (P): (972) 771-7745 (W): www.rockwall.com The City of Rockwall GIS maps are continually under development and therefore subject to change without notice. While we endeavor to provide timely and accurate information, we make no guarantees. The City of Rockwall makes no warranty, express or implied, including warranties of merchantability and fitness for a particular purpose. Use of the information is the sole responsibility of the user.





Case Number:Z2020-021Case Name:Zoning Change AG to SFE-1.5Case Type:ZoningZoning:AGCase Address:Wallace Property

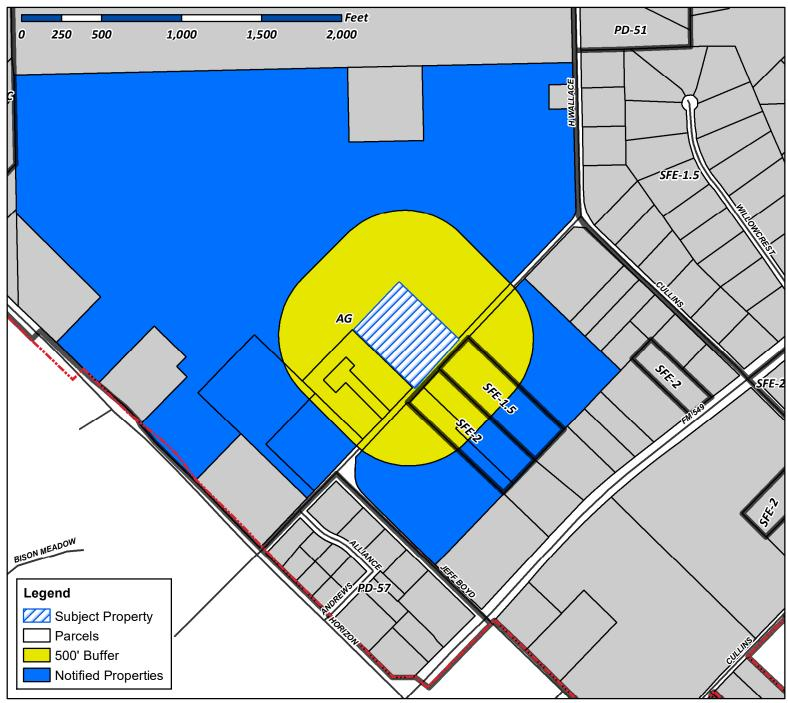


Date Created: 5/19/2020 For Questions on this Case Call (972) 771-7745

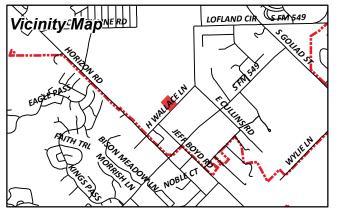


Planning & Zoning Department 385 S. Goliad Street Rockwall, Texas 75087 (P): (972) 771-7745 (W): www.rockwall.com The City of Rockwall GIS maps are continually under development and therefore subject to change without notice. While we endeavor to provide timely and accurate information, we make no guarantees. The City of Rockwall makes no warranty, express or implied, including warranties of merchantability and fitness for a particular purpose. Use of the information is the sole responsibility of the user.





Case Number:Z2020-021Case Name:Zoning Change (AG to SFE-1.5)Case Type:ZoningZoning:Agricultural (AG) DistrictCase Address:Property next to 330 Wallace Ln



Date Created: 5/19/2020 For Questions on this Case Call (972) 771-7745 HUNT JACKSON W JR 191 JEFF BOYD RD ROCKWALL, TX 75032 MORTON MARGARET ANNE WALLACE 224 H WALLACE LN ROCKWALL, TX 75032 WALLACE DONALD J & CATHERINE 330 H WALLACE LN ROCKWALL, TX 75032

KRECEK RICHARD L AND JANETTE C 405 H WALLACE LN ROCKWALL, TX 75032

PALOMBA LISA 421 H WALLACE LN ROCKWALL, TX 75032 WILCK PAUL J JR 463 H WALLACE LN ROCKWALL, TX 75032

MCCOSH GORDON ETUX 529 H WALLACE LN ROCKWALL, TX 75032 WALLACE LAND PARTNERS L P 6271 HORIZON RD ROCKWALL, TX 75032 5-15-20

City of Rockwall

Planning and Zoning Department 385 S. Goliad Street Rockwall, Tx. 75087

RE: Rezoning Request

To Whom it May Concern,

Please accept this letter as a request to rezone four (4) total acres of our property, directly adjacent to 330 H. Wallace Lane, Rockwall, Tx. 75032, from Agriculture/Farming, to Residential/Single-Family Housing. Once the property has been rezoned, it is our goal to sell/gift the property to our son and daughter so that they will be able to build a home on the property.

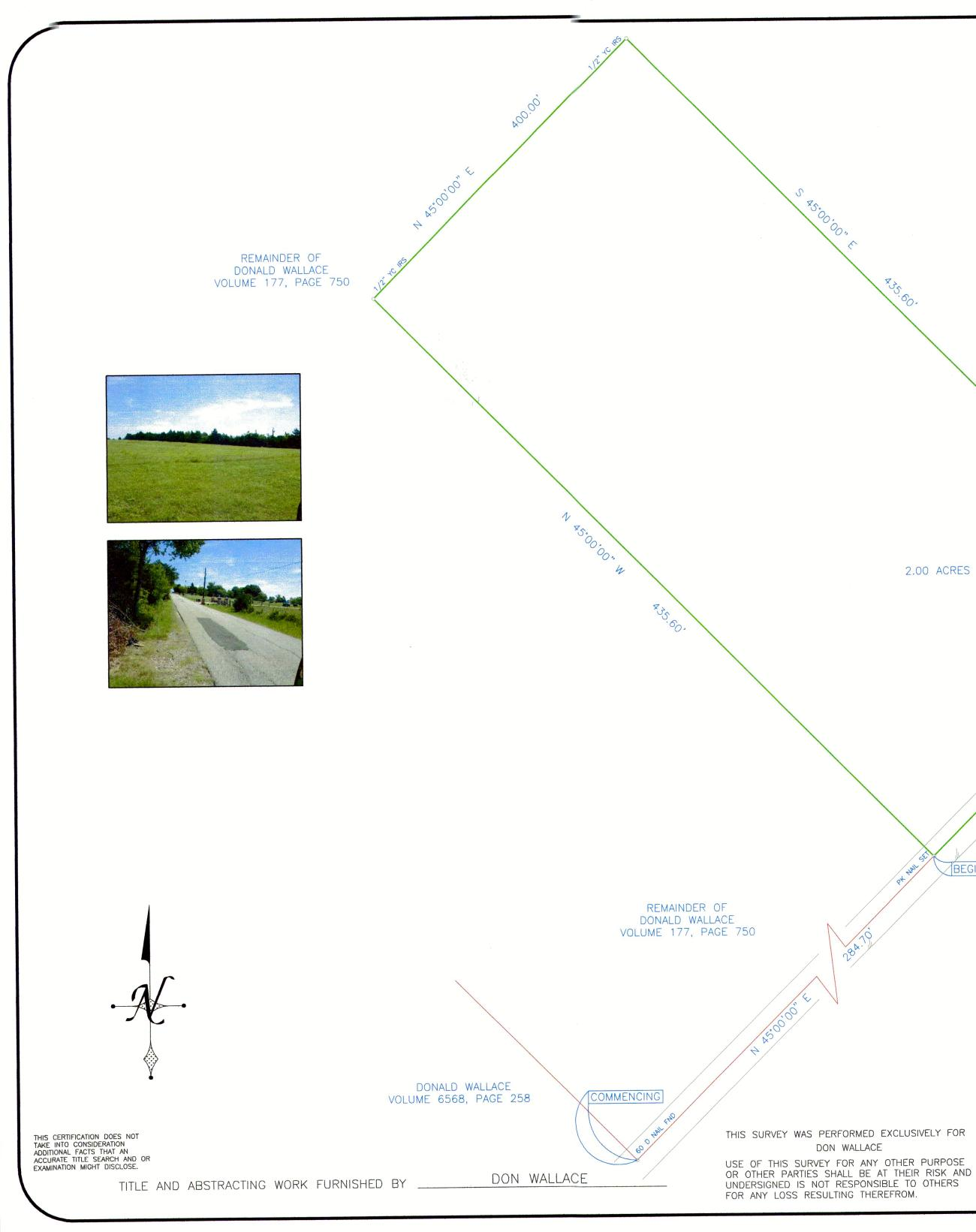
If you should have any questions or concerns, please do not hesitate to give me a call.

Thank you for your time and consideration ~

Regards,

On Wallace Cathy Walace

Donald & Cathy Wallace



STATE OF TEXAS: COUNTY OF ROCKWALL:

BEING a part of a tract of land situated in the Headright Survey of W.W. Ford conveyed to Donald Wallace as recorded in Volume 177, Page 150 of the Deed Records of Rockwall County, Texas and being more particularly described by metes and bounds as follows:

COMMENCING at a 60 D nail found for corner near the centerline of Wallace Lane, a being the Southeast corner of a tract conveyed to Donald Wallace as recorded in Volume 6568, Page 258 of the Deed Records of **Rockwall County, Texas;**

THENCE North 45 degrees 00 minutes 00 seconds East a distance of 284.70 feet to a PK nail set for corner and being the PLACE OF BEGINNING;

THENCE North 45 degrees 00 minutes 00 seconds West, a distance of 435.60 feet to a ¹/₂ inch yellow-capped iron rod set for corner;

THENCE North 45 degrees 00 minutes 00 seconds East, a distance of 400.00 feet to a ½ inch yellow-capped iron rod set for corner;

THENCE South 45 degrees 00 minutes 00 seconds East, a distance of 435.60 feet to a PK nail set for corner near the centerline of said Wallace Road;

THENCE South 45 degrees 00 minutes 00 seconds West, a distance of 400.00 feet to the PLACE OF **BEGINNING and containing 2.00 acre of land.**

2.00 ACRES

PAUL WILCK VOLUME 152, PAGE 922

WALLACE

ANE



WWW.RHODESSURVEYING.COM

SURVEY PLAT

RHODES

Surveying

BRIAN S. RHODES Registered Professional Land Surveyor (972) 475-8940 This is to certify that I have, this date, made a careful and accurate survey on the ground of property , in the city ROCKWALL, ROCKWALL COUNTYexas. located at No. WALLACE LANE The plat hereon is true, correct, and accurate representation of the property as determined by survey, the lines and dimensions of said property being as indicated by the plat: the size, location and type of building and improvements are as shown, all improvements being within the boundaries of the property, set back from property lines the distance indicated. THERE ARE NO ENCROACHMENTS, CONFLICTS, OR PROTRUSIONS, EXCEPT AS SHOWN. TE OF T

REGISTER

* BRIAN S. RHODES

5962

FESSIO


TWO SURVET

BOUNDARY LINE

RESIDENCE/FENCES

Scale: 1" = 40'Date: 07/25/2014 G. F. No.:____ Job no.: <u>83951-B</u> Drawn by: <u>CW</u>

P.O. BOX 175 FATE TEXAS 75132 PHONE 972-475-8940 FAX 972-475-9036







CITY OF ROCKWALL

ORDINANCE NO. 20-XX

AN ORDINANCE OF THE CITY COUNCIL OF THE CITY OF **ROCKWALL.** TEXAS, AMENDING THE UNIFIED DEVELOPMENT CODE [ORDINANCE NO. 20-02] OF THE CITY OF ROCKWALL, AS HERETOFORE AMENDED, SO AS TO APPROVE A CHANGE IN ZONING FROM AN AGRICULTURAL (AG) DISTRICT TO A SINGLE-FAMILY ESTATE 2.0 (SFE-2.0) DISTRICT FOR A FOUR (4) ACRE TRACT OF LAND IDENTIFIED AS A PORTION OF TRACT 44-01 OF THE W.W. FORD SURVEY, ABSTRACT NO. 80, CITY OF ROCKWALL, ROCKWALL COUNTY, TEXAS, AND BEING MORE SPECIFICALLY DEPICTED IN EXHIBIT 'A' OF THIS ORDINANCE; PROVIDING FOR SPECIAL CONDITIONS; PROVIDING FOR A PENALTY OF FINE NOT TO EXCEED THE SUM OF TWO THOUSAND DOLLARS (\$2,000.00) FOR EACH OFFENSE; PROVIDING FOR A SEVERABILITY CLAUSE; PROVIDING FOR A REPEALER CLAUSE: PROVIDING FOR AN EFFECTIVE DATE.

WHEREAS, the City has received a request from Donald and Cathy Wallace for a change in zoning from an Agricultural (AG) District to a Single-Family Estate 2.0 (SFE-2.0) District for a four (4) acre tract of land identified as a portion of Tract 44-01 of the W.W. Ford Survey, Abstract No. 80, City of Rockwall, Rockwall County, Texas, zoned Agricultural (AG) District, and more fully depicted in *Exhibit* 'A' of this ordinance, which hereinafter shall be referred to as the *Subject Property* and incorporated by reference herein; and

WHEREAS, the Planning and Zoning Commission of the City of Rockwall and the governing body of the City of Rockwall in compliance with the laws of the State of Texas and the ordinances of the City of Rockwall have given the requisite notices by publication and otherwise, and have held public hearings and afforded a full and fair hearing to all property owners generally and to all persons interested in and situated in the affected area, and in the vicinity thereof, and the governing body in the exercise of its legislative discretion, has concluded that the Unified Development Code [*Ordinance No. 20-02*] should be amended as follows:

NOW, THEREFORE, BE IT ORDAINED BY THE CITY COUNCIL OF THE CITY OF ROCKWALL, TEXAS:

SECTION 1. That the Unified Development Code [*Ordinance No. 20-02*] of the City of Rockwall, Texas, as heretofore amended, be and the same is hereby amended by amending the zoning map of the City of Rockwall so as to change the zoning of the *Subject Property* from an Agricultural (AG) District to a Single-Family Estate 2.0 (SF-2.0) District.

SECTION 2. That the *Subject Property* shall be used only in the manner and for the purposes provided for a *Single-Family Estate 2.0 (SFE-2.0) District* as stipulated in Subsection 01.01, *Use of Land and Buildings,* of Article 04, *Permissible Uses,* and Subsection 03.03, *Single-Family Estate 2.0 (SFE-2.0) District,* of Article 05, *District Development Standards,* of the Unified Development Code [*Ordinance No. 20-02*] of the City of Rockwall as heretofore amended, as amended herein by granting of this zoning change, and as maybe amended in the future.

SECTION 3. That the official zoning map of the City be corrected to reflect the changes in the zoning described herein.

SECTION 4. Any person, firm, or corporation violating any of the provisions of this ordinance shall be deemed guilty of a misdemeanor and upon conviction shall be punished by a penalty of fine not to exceed the sum of *Two Thousand Dollars (\$2,000.00)* for each offence and each and every day such offense shall continue shall be deemed to constitute a separate offense.

SECTION 5. If any section, paragraph, or provision of this ordinance or the application of that section, paragraph, or provision to any person, firm, corporation or situation is for any reason judged invalid, the adjudication shall not affect any other section, paragraph, or provision of this ordinance or the application of any other section, paragraph or provision to any other person, firm, corporation or situation, nor shall adjudication affect any other section, paragraph, or provision of the Unified Development Code of the City of Rockwall, Texas, and the City Council declares that it would have adopted the valid portions and applications of the ordinance without the invalid parts and to this end the provisions for this ordinance are declared to be severable.

SECTION 6. That all ordinances of the City of Rockwall in conflict with the provisions of this ordinance be and the same are hereby repealed, and all other ordinances of the City of Rockwall not in conflict with the provisions of this ordinance shall remain in full force and effect.

SECTION 7. That this ordinance shall take effect immediately from and after its passage.

PASSED AND APPROVED BY THE CITY COUNCIL OF THE CITY OF ROCKWALL, TEXAS, THIS THE 6TH DAY OF JULY, 2020.

ATTENT	Jim Pruitt, Mayor	
ATTEST:		
Kristy Cole, City Secretary		
APPROVED AS TO FORM:		
Frank J. Garza, <i>City Attorney</i>		
Trank J. Galza, City Allomey		
1 st Reading: <u>June 15, 2020</u>		
2 nd Reading: <u>July 6, 2020</u>		
Z2020-021: Zoning Change (AG to SFE-2.0) Ordinance No. 20- <mark>XX</mark> ;	Page 2	City of Rockwall, Texas

Exhibit 'A' Legal Description

Legal Description for Tract 1:

STATE OF TEXAS: COUNTY OF ROCKWALL:

BEING a part of a tract of land situated in the Headright Survey of W.W. Ford conveyed to Donald Wallace as recorded in Volume 177, Page 150 of the Deed Records of Rockwall County, Texas and being more particularly described by metes and bounds as follows:

COMMENCING at a 60 D nail found for corner near the centerline of Wallace Lane, a being the Southeast corner of a tract conveyed to Donald Wallace as recorded in Volume 6568, Page 258 of the Deed Records of Rockwall County, Texas;

THENCE North 45 degrees 00 minutes 00 seconds East a distance of 284.70 feet to a PK nail set for corner and being the PLACE OF BEGINNING;

THENCE North 45 degrees 00 minutes 00 seconds West, a distance of 435.60 feet to a ¹/₂ inch yellow-capped iron rod set for corner;

THENCE North 45 degrees 00 minutes 00 seconds East, a distance of 400.00 feet to a ½ inch yellow-capped iron rod set for corner;

THENCE South 45 degrees 00 minutes 00 seconds East, a distance of 435.60 feet to a PK nail set for corner near the centerline of said Wallace Road;

THENCE South 45 degrees 00 minutes 00 seconds West, a distance of 400.00 feet to the PLACE OF BEGINNING and containing 2.00 acre of land.

Legal Description for Tract 2:

STATE OF TEXAS: COUNTY OF ROCKWALL:

BEING a part of a tract of land situated in the Headright Survey of W.W. Ford conveyed to Donald Wallace as recorded in Volume 177, Page 150 of the Deed Records of Rockwall County, Texas and being more particularly described by metes and bounds as follows:

COMMENCING at a 60 D nail found for corner near the centerline of Wallace Lane, a being the Southeast corner of a tract conveyed to Donald Wallace as recorded in Volume 6568, Page 258 of the Deed Records of Rockwall County, Texas;

THENCE North 45 degrees 00 minutes 00 seconds East a distance of 84.70 feet to a PK nail set for corner and said point being the PLACE OF BEGINNING;

THENCE North 45 degrees 00 minutes 00 seconds West, a distance of 435.60 feet to a ½ inch yellow-capped iron rod set for corner;

THENCE North 45 degrees 00 minutes 00 seconds East, a distance of 400.00 feet to a ½ inch yellow-capped iron rod set for comer;

THENCE South 45 degrees 00 minutes 00 seconds East, a distance of 435.60 feet to a PK nail set for corner near the centerline of said Wallace Road;

THENCE South 45 degrees 00 minutes 00 seconds West, a distance of 400.00 feet to the PLACE OF BEGINNING and containing 2.00 acre of land.





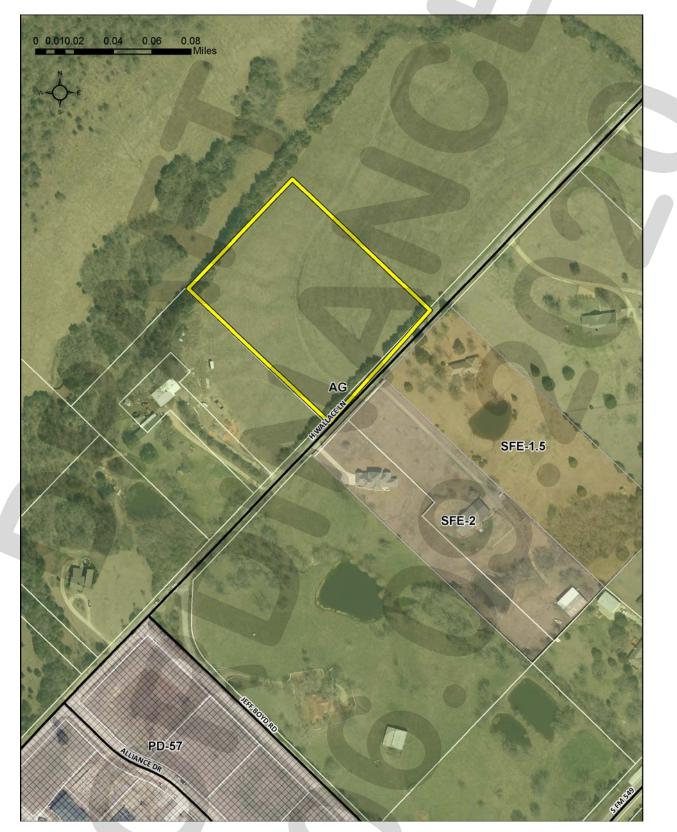
Z2020-021: Zoning Change (AG to SFE-2.0) Ordinance No. 20-XX;

Page | 5

City of Rockwall, Texas

Exhibit 'C' Location Map & Legal Description

General Location: Northeast of the Intersection of H. Wallace Lane and Horizon Road [FM3097] Legal Description: A Portion of Tract 44-01 of the W.W. Ford Survey, Abstract No. 80



Page | 6

City of Rockwall, Texas



CITY OF ROCKWALL PLANNING AND ZONING COMMISSION CASE MEMO

PLANNING AND ZONING DEPARTMENT

385 S. GOLIAD STREET • ROCKWALL, TX 75087 PHONE: (972) 771-7745 • EMAIL: PLANNING@ROCKWALL.COM

TO:	Planning and Zoning Commission
DATE:	June 9, 2020
APPLICANT:	Brad Johnson
CASE NUMBER:	Z2020-022; Specific Use Permit (SUP) for a Detached Garage at 803 Kernodle Street

<u>SUMMARY</u>

Hold a public hearing to discuss and consider a request by Brad Johnson for the approval of a <u>Specific Use Permit (SUP)</u> for Detached Garage that exceeds the maximum square footage on a 0.666-acre parcel of land identified as Block 38 of the B. F. Boydston Addition, City of Rockwall, Rockwall County, Texas, zoned Single-Family 7 (SF-7) District, addressed as 803 Kernodle Street, and take any action necessary.

BACKGROUND

The subject property is considered to be a part of the Old Town, and was platted with the B. F. Boydston Addition prior to 1959 and after 1934 (*per the 1934 Sanborn maps and the City's annexation ordinances*). According to the City's historic zoning maps the subject property has been zoned Single-Family 7 (SF-7) District since at least May 16, 1983. Prior to this, the City's historic zoning maps show that the subject property was zoned Single-Family 3 (SF-3) District as of January 3, 1972. According to the Rockwall Central Appraisal District (RCAD) the home on the subject property was constructed in 1964 and has a total building footprint of 2,862 SF (*2,014 SF of Living Area*).

<u>PURPOSE</u>

The property owner and applicant -- *Brad Johnson* -- is requesting the approval of a Specific Use Permit (SUP) to construct an detached garage that exceeds the maximum square footage permitted for detached garages as stipulated by Subsection 07.04, *Accessory Structure Development Standards*, of Article 05, *District Development Standards*, of the Unified Development Code (UDC).

ADJACENT LAND USES AND ACCESS

The subject property is addressed as 803 Kernodle Street. The land uses adjacent to the subject property are as follows:

- <u>North</u>: Directly north of the subject property are two (2) single-family homes (*i.e. 805 & 807 Kernodle Street*) zoned Single-Family 7 (SF-7) District. North of this is the intersection of E. Heath Street and N. Fannin Street. N. Fannin Street is identified as a *Minor Collector* on the City's Master Thoroughfare Plan contained in the OURHometown Vision 2040 Comprehensive Plan. Beyond this is the Harris Heights Subdivision, which is zoned Single-Family 7 (SF-7) District and contains 58 single-family residential lots.
- <u>South</u>: Directly south of the subject property are two (2) single-family homes (*i.e. 703 & 705 Kernodle Street*) zoned Single-Family 7 (SF-7) District. Beyond this is Lillian Street, which is designated as a *R2* (*residential, two [2] lane, undivided roadway*) on the Master Thoroughfare Plan contained in the OURHometown Vision 2040 Comprehensive Plan. South of this is the boundary of the Historic District followed by three (3) single-family homes (*i.e. 601 & 607 Kernodle Street and 301 Margaret Street*) zoned Single-Family 7 (SF-7) District. 301 Margaret Street is designated as a *High Contributing Property* within the Historic District.
- *East*: Directly east of the subject property is Kernodle Street, which is designated as a *R2* (*residential, two [2] lane, undivided roadway*) on the Master Thoroughfare Plan contained in the OURHometown Vision 2040

Comprehensive Plan. Beyond this are four (4) single-family homes (*i.e. 802 & 806 Kernodle Street and 801 & 803 Austin Street*) zoned Single-Family 7 (SF-7) District.

<u>West</u>: Directly west of the subject property is Fannin Street, which is designated as a *Minor Collector* on the Master Thoroughfare Plan contained in the OURHometown Vision 2040 Comprehensive Plan. Beyond this is a 3.46-acre vacant tract of land zoned Single Family 7 (SF-7) District. Following this is the *Heath Street Pump Station*, which is owned by the City of Rockwall.

CHARACTERISTICS OF THE REQUEST

The applicant has submitted an application, site plan, and drawings requesting to build a 30-foot by 40-foot (*i.e. 1,200 SF*) detached garage with three (3) roll up doors facing Kernodle Street. Per the drawings provided by the applicant the detached garage will have a pitched roof and be a total height of 12-feet. The exterior of the accessory building will be clad in metal and the roof will utilize an asphalt shingle that is complimentary to the asphalt shingle used on the primary structure. The building will be situated at the rear of the subject property, 36-feet behind the existing single-family home, ten (10) feet from the rear property line, and 12-feet from the northern property line. The accessory building will be situated behind a six (6) foot fence and be slightly visible Kernodle Street and Fannin Street. Staff should note that the applicant has stated that he intends to install an electric gate across the driveway and extend the existing driveway to the proposed structure.

CONFORMANCE WITH THE CITY'S CODES

According to Subsection 07.04, Accessory Structure Development Standards, of Article 05, District Development Standards, of the Unified Development Code (UDC), the Single-Family 7 (SF-7) District allows a total of two (2) accessory buildings each being 144 SF in size or one (1) accessory building at 144 SF in size and one (1) detached garage at 625 SF in size. In addition, detached garages are limited to a maximum height of 15-feet and must meet the same minimum setbacks established for the primary structure. Staff should note that the definition of a front yard setback in the Unified Development Code (UDC) states that "... (w)here lots have multiple frontages on one or more streets, the required front yard shall be provided on each street." This means that the setback adjacent to Fannin Street is treated as a front yard setback making it 20-feet. Subsection 07.04 of the code goes on to state, "(a)ccessory buildings and structures shall be architecturally compatible with the primary structure, and be situated behind the front façade of the primary structure ... [and] (a)ccessory buildings and structures not meeting the size requirements stipulated by this section shall require a Specific Use Permit (SUP)."

STAFF ANALYSIS

In this case, the applicant's request has two (2) issues that need to be solved through separate processes: [1] the size of the accessory building requires a Specific Use Permit (SUP), and [2] the proposed rear yard setback of the structure encroaches into the required 20-foot building setback adjacent to Fannin Street. Looking at the size of the proposed structure the code allows a maximum of 625 SF, which means that the applicant's request will exceed the maximum size by 575 SF. With regard to the issue with the setback, staff has included a provision in the draft ordinance that -- if approved -- will require the applicant to submit for approval through the Board of Adjustments (BOA). The reason that staff is choosing to take the Specific Use Permit (SUP) forward before the building setback variance is because the applicant would be able to adjust the structure to still be in compliance with the Specific Use Permit (SUP) ordinance if denied by the Board of Adjustments (BOA). In making a decision on the Specific Use Permit (SUP) the Planning and Zoning Commission will need to consider if the size of the structure is appropriate for the area, if the structure is compatible with the primary structure, and/or if the visibility of the structure is sufficiently screened to negate any negative impact on adjacent properties. Staff should note that due to the fact that this area predates the current requirements, there are several examples of detached garages that are larger than the current requirements. In addition, there are at least three (3) examples of detached garages on Kernodle Street that do not appear to meet the current requirements (i.e. Estimated Detached Garage Sizes: 602 Kernodle Street - ~1,000 SF; 607 Kernodle Street – ~ 800 SF; 703 Kernodle Street – ~ 800 SF); however, all of these structures appear to be constructed of the same or similar materials as the primary structure. In the Planning and Zoning Commission Work Session meeting on May 28, 2020, the applicant indicated that he was constructing the structure with a brick ledge to brick the building in the future, but that he was not making that a part of this request. Staff should also note that there are other metal accessory buildings in the surrounding area, but none of these buildings are as large as what the applicant is proposing. Taking all of this into account,

any request for a Specific Use Permit (SUP) is a discretionary decision for the City Council pending a recommendation from the Planning and Zoning Commission.

NOTIFICATIONS

On May 27, 2020, staff mailed 99 notices to property owners and occupants within 500-feet of the subject property. Staff also sent a notice to the Caruth Lakes (*Caruth Ridge Estates*) Homeowner's Association (HOA), which is the only HOA or Neighborhood Organization within 1,500-feet of the subject property participating in the Neighborhood Notification Program. Additionally, staff posted a sign on the subject property, and advertised the public hearings in the Rockwall Herald Banner as required by the Unified Development Code (UDC). At the time this report was drafted, staff had received four (4) notices (*i.e. one [1] mailed and three [3] online*) and two (2) email in favor of the applicant's request.

CONDITIONS OF APPROVAL

If the Planning and Zoning Commission chooses to recommend approval of the applicant's request to for a Specific Use Permit (SUP) for a detached garage that exceeds the maximum permissible size, then staff would propose the following conditions of approval:

- (1) The applicant shall be responsible for maintaining compliance with the operational conditions contained in the SUP ordinance and which are detailed as follows:
 - (a) The *Detached Garage* shall generally conform to the concept plan and the conceptual building elevations depicted in *Exhibits 'B'* & 'C' of the Specific Use Permit (SUP) ordinance.
 - (b) The *Detached Garage* shall not exceed a maximum size of 1,200 SF.
 - (c) The *Detached Garage* shall not exceed a maximum of 15-feet in total height.
 - (d) The subject property shall not have more than one (1) accessory building.
 - (e) Prior to the acceptance of the structure from the City, the applicant will be required to extend the existing driveway to the structure and provide a gate in the fence allowing the structure to function as a *Detached Garage*.
- (2) The applicant will be required to submit and be approved for a variance to the building setback along Fannin Street from the Board of Adjustments (BOA).
- (3) Any construction resulting from the approval of this zoning change shall conform to the requirements set forth by the Unified Development Code (UDC), the International Building Code (IBC), the Rockwall Municipal Code of Ordinances, city adopted engineering and fire codes and with all other applicable regulatory requirements administered and/or enforced by the state and federal government.

NG CASE NO. 22020-022 ATION IS NOT CONSIDERED ACCEPTED BY THE ANNING DIRECTOR AND CITY ENGINEER HAVE INING: DO + \$15.00 Acre) 1 200.00 + \$15.00 Acre) 1 (\$200.00 + \$15.00 Acre) 1 (\$200.00 + \$15.00 Acre) 1 0.00) the use the exact acreage when multiplying by the on less than one acre, round up to one (1) acre. Block
ATION IS NOT CONSIDERED ACCEPTED BY THE ANNING DIRECTOR AND CITY ENGINEER HAVE INING: (X ONE BOX]: (X ONE BOX]: (\$200.00 + \$15.00 Acre) 1 (\$200.00 + \$15.00 Acre) 1 (\$200.00 + \$15.00 Acre) 1 (\$200.00 + \$15.00 Acre) 1 (\$200.00 + \$15.00 Acre) 1
NING: 2.7 ONE BOX]: 00 + \$15.00 Acre) 1 200.00 + \$15.00 Acre) 1 (\$200.00 + \$15.00 Acre) 1 (\$200.00 + \$15.00 Acre) 1 0.00) e use the exact acreage when multiplying by the on less than one acre, round up to one (1) acre.
AY ONE BOX]: 00 + \$15.00 Acre) ¹ 200.00 + \$15.00 Acre) ¹ (\$200.00 + \$15.00 Acre) ¹ 0.00) e use the exact acreage when multiplying by the on less than one acre, round up to one (1) acre.
00 + \$15.00 Acre) ¹ 200.00 + \$15.00 Acre) ¹ (\$200.00 + \$15.00 Acre) ¹ 0.00) e use the exact acreage when multiplying by the on less than one acre, round up to one (1) acre.
00 + \$15.00 Acre) ¹ 200.00 + \$15.00 Acre) ¹ (\$200.00 + \$15.00 Acre) ¹ 0.00) e use the exact acreage when multiplying by the on less than one acre, round up to one (1) acre.
00 + \$15.00 Acre) ¹ 200.00 + \$15.00 Acre) ¹ (\$200.00 + \$15.00 Acre) ¹ 0.00) e use the exact acreage when multiplying by the on less than one acre, round up to one (1) acre.
200.00 + \$15.00 Acre) ¹ (\$200.00 + \$15.00 Acre) ¹ 0.00) e use the exact acreage when multiplying by the on less than one acre, round up to one (1) acre.
(\$200.00 + \$15.00 Acre) ¹ 0.00) e use the exact acreage when multiplying by the on less than one acre, round up to one (1) acre.
0.00) e use the exact acreage when multiplying by the on less than one acre, round up to one (1) acre.
0.00) e use the exact acreage when multiplying by the on less than one acre, round up to one (1) acre.
e use the exact acreage when multiplying by the on less than one acre, round up to one (1) acre.
on less than one acre, round up to one (1) acre.
Block
Block
Block
es rdentra (Cerrdentral
Residential
Lots [Proposed] (
longer has flexibility with regard to its approval sult in the denial of your case.
GINAL SIGNATURES ARE REQUIRED]
Johnson
Johnson
Kernodle
Cumualic
will, 1× 75087
781-5425
@ Indamendinet
he undersigned, who stated the information on
ect; and the application fee of \$, to
ect; and the application fee of \$, to , 20 By signing this application, I agree tion to the public. The City is also authorized and
, 20 By signing this application, I agree tion to the public. The City is also authorized and
20 By signing this application, I agree tion to the public. The City is also authorized and the second se
, 20 By signing this application, I agree tion to the public. The City is also authorized and
By signing this application, I agree tion to the public. The City is also authorized and SHEILA R. WIGGINS My Notary ID # 130219397
4-14





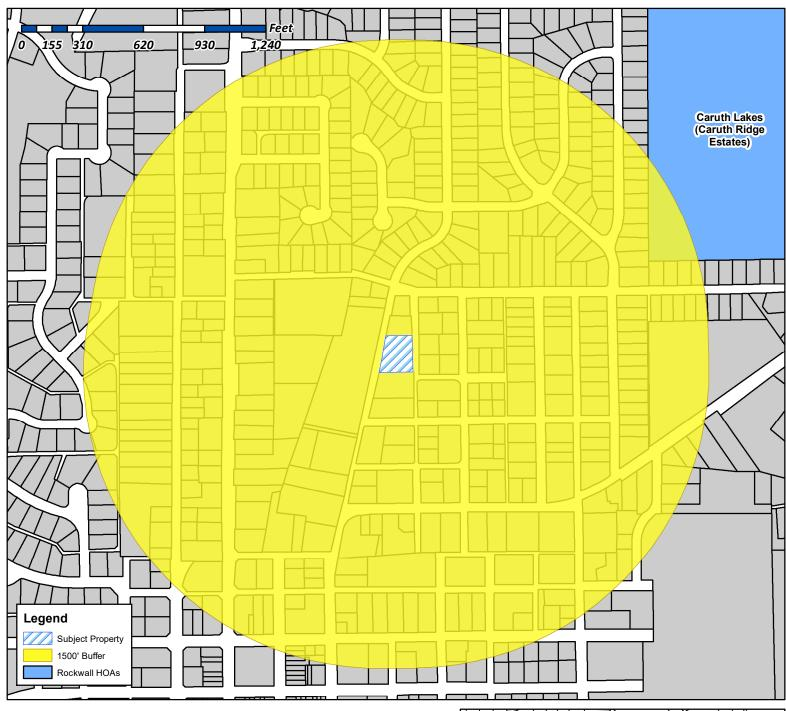
Planning & Zoning Department 385 S. Goliad Street Rockwall, Texas 75032 (P): (972) 771-7745 (W): www.rockwall.com The City of Rockwall GIS maps are continually under development and therefore subject to change without notice. While we endeavor to provide timely and accurate information, we make no guarantees. The City of Rockwall makes no warranty, express or implied, including warranties of merchantability and fitness for a particular purpose. Use of the information is the sole responsibility of the user.



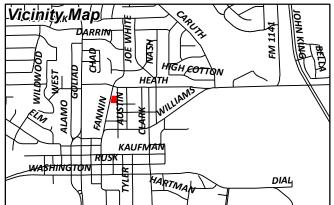


The City of Rockwall GIS maps are continually under development and therefore subject to change without notice. While we endeavor to provide timely and accurate information, we make no guarantees. The City of Rockwall makes no warranty, express or implied, including warranties of merchantability and fitness for a particular purpose. Use of the information is the sole responsibility of the user.





Case Number:Z2020-022Case Name:SUP for 803 Kernodle StreetCase Type:Specific Use PermitZoning:Single-Family 7 (SF-7) DistrictCase Address:803 Kernodle Street



Date Created: 5/18/2020 For Questions on this Case Call (972) 771-7745

From:	Gamez, Angelica
Cc:	<u>Miller, Ryan; Gonzales, David</u>
Subject:	Neighborhood Notification Program
Date:	Wednesday, May 20, 2020 11:45:02 AM
Attachments:	HOA Map (05.18.2020).pdf PUBLIC NOTICE.PDF
	HOA Map (05.18.2020).pdf

HOA/Neighborhood Association Representative:

Per your participation in the <u>Neighborhood Notification Program</u>, you are receiving this notice to inform your organization that a zoning case has been filed with the City of Rockwall that is located within 1,500-feet of the boundaries of your neighborhood. As the contact listed for your organization, you are encouraged to share this information with the residents of your subdivision. Please find the attached map detailing the property requesting to be rezoned in relation to your subdivision boundaries. Additionally, below is the summary of the zoning case that will be published in the Rockwall Herald Banner on <u>May 29, 2020</u>. The Planning and Zoning Commission will hold a public hearing on <u>Tuesday</u>, June 9, 2020 at 6:00 PM, and the City Council will hold a public hearing on <u>Monday</u>, June 15, 2020 at 6:00 PM. Both hearings will take place at 6:00 PM at City Hall, 385 S. Goliad, Rockwall, TX 75087.

All interested parties are encouraged to submit public comments via email to <u>Planning@rockwall.com</u> at least 30 minutes in advance of the meeting. Please include your name, address, and the case number your comments are referring to. These comments will be read into the record during each of the public hearings. Additional information on all current development cases can be found on the City's website:

https://sites.google.com/site/rockwallplanning/development/development-cases.

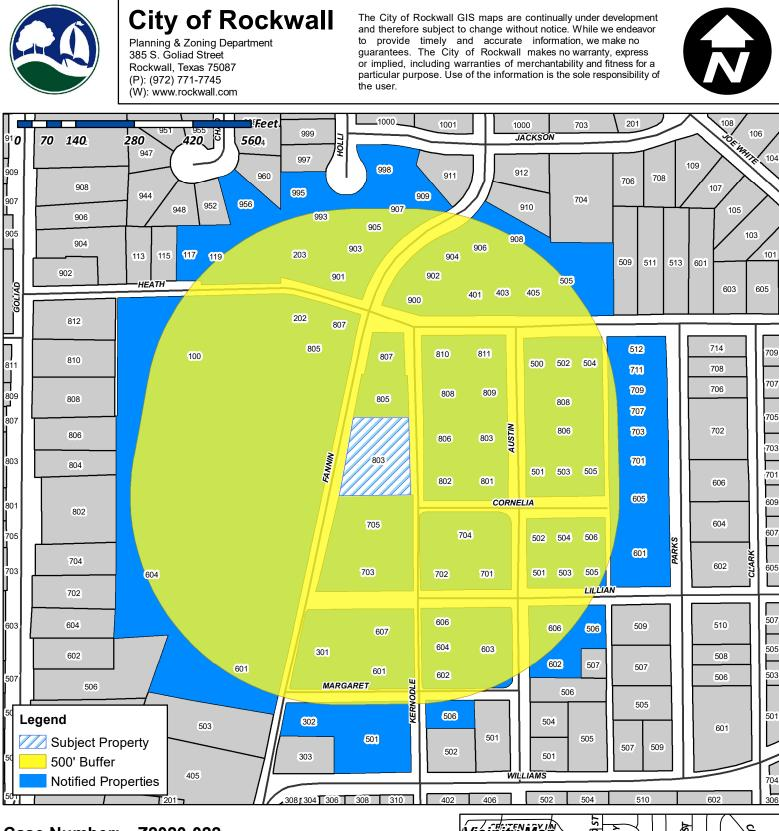
Z2020-022- SUP for Detached Garage for 803 Kernodle Street

Hold a public hearing to discuss and consider a request by Brad Johnson for the approval of a <u>Specific Use Permit (SUP)</u> for Detached Garage that exceeds the maximum square footage on a 0.666-acre parcel of land identified as Block 38 of the B. F. Boydston Addition, City of Rockwall, Rockwall County, Texas, zoned Single-Family 7 (SF-7) District, addressed as 803 Kernodle Street, and take any action necessary.

Thank you,

Angelíca Gamez

Planning & Zoning Coordinator City of Rockwall 972.771.7745 Office 972.772.6438 Direct http://www.rockwall.com/planning/



Case Number:Z2020-022Case Name:SUP for 803 Kernodle StreetCase Type:Specific Use PermitZoning:Single-Family 7 (SF-7) DistrictCase Address:803 Kernodle Street

CARUTH N GOLIAD ST Vicinity-Map southwestern L NASH ST CHAD WAY HOLE BEDFORD FALLS 5 SHEPARDS HILL DR HEATH ST 2 FANNIN ST IN ST NILLIAMS N ALAMO OLARK ST FINDA ANO DR W KAUFMAN ST 5 E RU\$K ST W WASHINGTON ST RUSK ST FANNIN HARMANS

Date Created: 5/18/2020 For Questions on this Case Call (972) 771-7745 CITY LIFT STATION 100 E HEATH ROCKWALL, TX 75087

GARRISON MONA 119 E HEATH ST ROCKWALL, TX 75087

MCCALLUM PAMELIA L 166 NW 6TH CT BACO RATON, FL 33432

CITY LIFT STATION 201 E WASHINGTON ST ROCKWALL, TX 75087

RIJU LTD PARTNERSHIP A TEXAS LTD PARTNERSHIP 210 GLENN AVE ROCKWALL, TX 75087

> LOFTUS GERALDINE 302 E MARGARET ST ROCKWALL, TX 75087

RIJU LTD PARTNERSHIP A TEXAS LTD PARTNERSHIP 403EHEATH ROCKWALL, TX 75087

HOLZHEIMER THOMAS R AND NICOLE M 501 CORNELIA ST ROCKWALL, TX 75087

> BARNETT GEORGE S 502 CORNELIA ST ROCKWALL, TX 75087

AWAJA PROPERTIES LLC 503 LILLIAN ROCKWALL, TX 75087 SILVA MANUEL 1041 E FM 552 ROCKWALL, TX 75087

LAWRENCE RUSSELL W AND KELLY D 12 AMITY LANE ROCKWALL, TX 75087

> DOOLEY RHONDA N 19801 E 86TH ST N OWASSO, OK 74055

RICE GARRETT R AND JAMIE B 202 E HEATH ST ROCKWALL, TX 75087

> PARK ALLEN 2301 LAFAYETTE DR HEATH, TX 75032

VANHORN PENNI AND JOE ZYLKA AND BONNIE ZYLKA 3021 RIDGE RD STE A-66 ROCKWALL, TX 75032

> PARK ALLEN 405EHEATH ROCKWALL, TX 75087

> BUTTGEN JAMES D 501 KERNODLE ST ROCKWALL, TX 75087

MCINTIRE J M & ERLINDA 502 E HEATH ST ROCKWALL, TX 75087

ALSOBROOK HAROLD DAVID JR 504 CORNELIA ROCKWALL, TX 75087 STORY CATHERINE C 117 E HEATH ST ROCKWALL, TX 75087

LABARRE THAD & PATRICIA 120 ORCHARD LN ROCKWALL, TX 75087

> KENNEDY HAYLEY 201 CHAMPION DR WYLIE, TX 75095

BLANKENSHIP JAMES WISE & LISA 203 E HEATH ST ROCKWALL, TX 75087

ORTAMOND DONALD J & JANA R 301 MARGARET ST ROCKWALL, TX 75087

> TIPPING VIVIAN E LUSK 401 E HEATH ST ROCKWALL, TX 75087

KIRKPATRICK DAVID S & RHONDA D 500 E HEATH ST ROCKWALL, TX 75087

GREENAWALT PATRICK ALAN 501 LILLIAN ST ROCKWALL, TX 75087

ALSOBROOK HAROLD DAVID JR 503 CORNELIA ROCKWALL, TX 75087

> TANTON MELVIN V JR 504 E HEATH ST ROCKWALL, TX 75087

ALSOBROOK HAROLD DAVID JR 505 CARRIAGE TRAIL ROCKWALL, TX 75087

> VANHORN PENNI AND 505EHEATH ROCKWALL, TX 75087

UC RUBEN & EDITH CORTE DE 506 LILLIAN ST ROCKWALL, TX 75087

BROWN JONATHAN R & CHRISTY A 601 KERNODLEST ROCKWALL, TX 75087

> PEOPLES MICHAEL L & 602 AUSTINST ROCKWALL, TX 75087

CRISWELL BARBARA 604 GOLIAD ROCKWALL, TX 75087

DANIEL RODNEY 606 AUSTIN ST ROCKWALL, TX 75087

CASTRO RENE & BETSY 700 WINDSONG LN ROCKWALL, TX 75032

KREIFELS NATALIE E AND JACOB T 702 KERNODLEST ROCKWALL, TX 75087

> THOMAS TRACY 704 KERNODLE ST ROCKWALL, TX 75087

SCHMIDT JERRY LEE AND BARBARA JEAN 505 CORNELIA ROCKWALL, TX 75087

> ALSOBROOK HAROLD DAVID JR 506 CORNELIA ROCKWALL, TX 75087

> > COATS LOIS LOUISE 512 E HEATH ST ROCKWALL, TX 75087

HALL DOUGLAS A & MARCI 601 N FANNIN ST ROCKWALL, TX 75087

MCCALLUM PAMELIA L 602 KERNODLEST ROCKWALL, TX 75087

FUNK TED FREDRICK AND REBECCA LYNN 604 KERNODLE ROCKWALL, TX 75087

MATA JAIME AND TRINA THOMAS 606 KERNODLEST ROCKWALL, TX 75087

MOONEY BEULAH CHRISTINE 701 AUSTIN ST ROCKWALL, TX 75087

ZIMMERMAN CAROLYN 705 KERNODLE ST ROCKWALL, TX 75087 BARRON GILDARDO 505 LILLIAN ST ROCKWALL, TX 75087

SMITH ALAN E & JUDY ROPER SMITH 506 KERNODLE ST ROCKWALL, TX 75087

> FANG PROPERTIES LLC 536 LOMA VISTA HEATH, TX 75032

TROWBRIDGE PATRICK A & ELIZABETH 601 PARKS AVE ROCKWALL, TX 75087

> LOFLAND JANA J 603 AUSTIN ST ROCKWALL, TX 75087

DINGWELL MARGUERITE NASH & ADAM 605 PARKS AVE ROCKWALL, TX 75087

MULLINS CHRISTOPHER CHARLES AND ARYN ELISE 607 KERNODLE ST ROCKWALL, TX 75087

> CASTILLO AGAPITO & ESTELA 701 PARKS AVE ROCKWALL, TX 75087

> > HANSON BRANDON R 703 PARKS AVE ROCKWALL, TX 75087

BELANGER CORKY 707 PARKS ROCKWALL, TX 75087

MOONEY BEULAH CHRISTINE

TIBBETTS ELAINE 703 KERNODLE ST ROCKWALL, TX 75087

BARRON ARMANDO 709 PARKS AVE ROCKWALL, TX 75087

MATA JAIME AND TRINA THOMAS 752 WINDSONG LN ROCKWALL, TX 75032

> WELCH CHRISTOPHER 802 KERNODLE ST ROCKWALL, TX 75087

BUSHNELL MICHAEL S & TIFFANIE C 805 KERNODLE ST ROCKWALL, TX 75087

LAWRENCE RUSSELL W AND KELLY D **806 KERNODLEST** ROCKWALL, TX 75087

> **CASTRO RENE & BETSY** 808 AUSTIN ROCKWALL, TX 75087

JOSEY BROOKE **810 KERNODLE ST** ROCKWALL, TX 75087

CROWDER GERALDINE 901 N FANNIN ST ROCKWALL, TX 75087

HALL WYNNE & JOANN CAMPBELL 904 N FANNIN ST ROCKWALL, TX 75087

ROE JOHN A AND PATRICIA K 907 N FANNIN ST ROCKWALL, TX 75087

NIXON ALBERT 711 PARKS AVE ROCKWALL, TX 75087

BROWN JONATHAN R & CHRISTY A 7814 KILLARNEY LANE ROWLETT, TX 75089

> SILVA MANUEL 803 AUSTIN ROCKWALL, TX 75087

ORTIZ ENRIQUE AROZLA 805 N FANNIN ST ROCKWALL, TX 75087

DEL BOSQUE MARIO ETUX **807 KERNODLE ST**

LABARRE THAD & PATRICIA 808 KERNODLE ROCKWALL, TX 75087

811 AUSTIN ST ROCKWALL, TX 75087

902 N FANNIN STREET ROCKWALL, TX 75087

ROSS THOMAS II & LACY 905 N FANNIN ST ROCKWALL, TX 75087

BIRT PAUL G & CHRISTI ANA 908 NORTH FANNIN STREET ROCKWALL, TX 75087

CRISWELL BARBARA 7110 HUNT LANE ROCKWALL, TX 75087

KENNEDY HAYLEY 801 AUSTIN ROCKWALL, TX 75087

MCKEEVER RANDALL L AND TERRI L **803 KERNODLE STREET** ROCKWALL, TX 75087

> AUSTIN TRENTON C 806 AUSTIN ST ROCKWALL, TX 75087

MEJIA JULIO & MARIA R 807 N FANNIN ST ROCKWALL, TX 75087

KINDRED ROBERT M 809 AUSTIN ROCKWALL, TX 75087

WILSON CHARLES W 900 N FANNIN ST ROCKWALL, TX 75087

HEMPHILL REBECCA 903 N FANNIN ST ROCKWALL, TX 75087

WILLIAMS BROOKS 906 FANNIN STREET ROCKWALL, TX 75087

J J M B INVESTMENT LP 909 FANNIN ROCKWALL, TX 75087

JENNINGS AMANDA L

FINK BEVERLY A & ROYCE G

ROCKWALL, TX 75087

BELANGER CORKY 921 N ALAMO RD ROCKWALL, TX 75087

DOOLEY RHONDA N 995 HOLLI ROCKWALL, TX 75087

PEOPLES MICHAEL L & LINDA CAUBLE PO BOX 41 ROCKWALL, TX 75087 ALLEN MARK C AND DONNA K BOYD 956 CHAD WAY ROCKWALL, TX 75087

MESSENGER BARNARD A & BONNIE 998 HOLLI LN ROCKWALL, TX 75087

> J J M B INVESTMENT LP PO BOX 460247 GARLAND, TX 75046

MISER RALPH C 993 HOLLI LN ROCKWALL, TX 75087

KINDRED ROBERT M P.O. BOX 261638 PLANO, TX 75026

AWAJA PROPERTIES LLC PO BOX 811 ROYSE CITY, TX 75189



To Whom It May Concern:

You are hereby notified that the City of Rockwall Planning and Zoning Commission and City Council will consider the following application:

Case No. Z2020-022: SUP for Detached Garage for 803 Kernodle Street

EMAIL: PLANNING@ROCKWALL.COM

Hold a public hearing to discuss and consider a request by Brad Johnson for the approval of a Specific Use Permit (SUP) for Detached Garage that exceeds the maximum square footage on a 0.666-acre parcel of land identified as Block 38 of the B. F. Boydston Addition, City of Rockwall, Rockwall County, Texas, zoned Single-Family 7 (SF-7) District, addressed as 803 Kernodle Street, and take any action necessary.

For the purpose of considering the effects of such a request, the Planning and Zoning Commission will hold a public hearing on Tuesday, 6/9/2020 at 6:00 p.m., and the City Council will hold a public hearing on Monday, 6/15/2020 at 6:00 p.m. These hearings will be held in the City Council Chambers at City Hall, 385 S. Goliad Street.

As an interested property owner, you are encouraged to submit public comments via email to Planning@rockwall.com at least 30 minutes in advance of the meeting. Please include your name, address, and the case number your comments are referring to. Alternatively, you may fill out and return this form to:

> **Ryan Miller Rockwall Planning and Zoning Dept.** 385 S. Goliad Street Rockwall, TX 75087

Your comments must be received by 6/15/2020 to ensure they are included in the information provided to the City Council.

PLEASE RETURN THE BELOW FORM

Sincerely,

Ryan Miller, AICP **Director of Planning & Zoning**





USE THIS QR CODE TO GO DIRECTLY TO THE WEBSITE

MORE INFORMATION ON THIS CASE CAN BE FOUND ON THE CITY'S WEBSITE: HTTPS://SITES.GOOGLE.COM/SITE/ROCKWALLPLANNING/DEVELOPMENT/DEVELOPMENT-CASES

Case No. Z2020-022: SUP for Detached Garage for 803 Kernodle Street

Please place a check mark on the appropriate line below:

I am in favor of the request for the reasons listed below.

I am opposed to the request for the reasons listed below.

Name:		
Address:		

Tex. Loc. Gov. Code, Sec. 211.006 (d) If a proposed change to a regulation or boundary is protested in accordance with this subsection, the proposed change must receive, in order to take effect, the affirmative vote of at least three-fourths of all members of the governing body. The protest must be written and signed by the owners of at least 20 percent of either: (1) the area of the lots or land covered by the proposed change; or (2) the area of the lots or land immediately adjoining the area covered by the proposed change and extending 200 feet from that area.

PLEASE SEE LOCATION MAP OF SUBJECT PROPERTY ON THE BACK OF THIS NOTICE

Please place a check mark on the appropriate line below: I am in favor of the request for the reasons listed below. I am opposed to the request for the reasons listed below.

CallED FREEDOM

Name: TED FUNK Address: 604 KERNODIE RockWall TX. 75087

- -----

Tex. Loc. Gov. Code, Sec. 211.006 (d) If a proposed change to a regulation or boundary is protested in accordance with this subsection, the proposed change must receive, in order to take effect, the affirmative vote of at least three-fourths of all members of the governing body. The protest must be written and signed by the owners of at least 20 percent of either: (1) the area of the lots or land covered by the proposed change; or (2) the area of the lots or land immediately adjoining the area covered by the proposed change and extending 200 feet from that area.

PLEASE SEE LOCATION MAP OF SUBJECT PROPERTY ON THE BACK OF THIS NOTICE

Notice of Public Hearing • City of Rockwall • 385 South Goliad Street • Rockwall, TX 75087 • [P] (972) 771-7745 • [F] (972) 771-7748

Zoning & Specific Use Permit Input Form

Case Number *

Please provide the Case Reference Number of the Zoning or Specific Use Permit (SUP) request that you are providing input on (Example: Z2019-001).

Z2020-022

Please place a check mark on the appropriate line below: *



I am in favor of the request.

I am in opposition to the request.

Please provide any additional information concerning your support or opposition to the request.

Respondent Information

Please provide your information.

First Name *

Garrett

Last Name *	
Rice	
Address *	
202 E. Heath St.	
City *	
Rockwall	
State *	
TC	
Zip Code *	
75087	
Email Address *	
garrettrice77@gmail.com	
Phone Number	
214-762-9061	

Other:

Please check all that apply: *
 I live nearby the proposed Zoning or Specific Use Permit (SUP) request. I work nearby the proposed Zoning or Specific Use Permit (SUP) request. I own property nearby the proposed Zoning or Specific Use Permit (SUP) request. I own a business nearby the proposed Zoning or Specific Use Permit (SUP) request. Other:
How did you hear about this Zoning or Specific Use Permit (SUP) request? *
 I received a property owner notification in the mail. I read about the request on the City's website. I saw a zoning sign on the property.
 I read about the request in the Rockwall Herald Banner. My neighbors told me about the request.

This content is neither created nor endorsed by Google.

Google Forms

Zoning & Specific Use Permit Input Form

Case Number *

Please provide the Case Reference Number of the Zoning or Specific Use Permit (SUP) request that you are providing input on (Example: Z2019-001).

Z2020-022

Please place a check mark on the appropriate line below: *



I am in favor of the request.

I am in opposition to the request.

Please provide any additional information concerning your support or opposition to the request.

Respondent Information

Please provide your information.

First Name *

Tiffanie

ast Name *	
Bushnell	
Address *	
305 Kernodle	
City *	
Rockwall	
State *	
TX	
Zip Code *	
75087	
Email Address *	
iffbushnell@sbcglobal.net	
Phone Number	
972-207-9624	

Please check all that apply: *
 I live nearby the proposed Zoning or Specific Use Permit (SUP) request. I work nearby the proposed Zoning or Specific Use Permit (SUP) request. I own property nearby the proposed Zoning or Specific Use Permit (SUP) request. I own a business nearby the proposed Zoning or Specific Use Permit (SUP) request.
Other:
How did you hear about this Zoning or Specific Use Permit (SUP) request? *
I received a property owner notification in the mail.
I read about the request on the City's website.
I saw a zoning sign on the property.

- I read about the request in the Rockwall Herald Banner.
- My neighbors told me about the request.
- Other:

This content is neither created nor endorsed by Google.

Google Forms

Zoning & Specific Use Permit Input Form

Case Number *

Please provide the Case Reference Number of the Zoning or Specific Use Permit (SUP) request that you are providing input on (Example: Z2019-001).

Z2020-022

Please place a check mark on the appropriate line below: *



I am in favor of the request.

I am in opposition to the request.

Please provide any additional information concerning your support or opposition to the request.

Respondent Information

Please provide your information.

First Name *

Brooke

Last Name *	
Padachy	
Address *	
810 Kernodle	
City *	
Rockwall	
State *	
TX	
Zip Code *	
75087	
Email Address *	
bpadachy@gmail.com	
Phone Number	

Please cl	heck all	that app	oly: *
-----------	----------	----------	--------

- I live nearby the proposed Zoning or Specific Use Permit (SUP) request.
- I work nearby the proposed Zoning or Specific Use Permit (SUP) request.
- I own property nearby the proposed Zoning or Specific Use Permit (SUP) request.
- I own a business nearby the proposed Zoning or Specific Use Permit (SUP) request.
- Other:

How did you hear about this Zoning or Specific Use Permit (SUP) request? *

- I received a property owner notification in the mail.
- I read about the request on the City's website.
- I saw a zoning sign on the property.
- I read about the request in the Rockwall Herald Banner.
- My neighbors told me about the request.
- Other:

This content is neither created nor endorsed by Google.

Google Forms

Gamez, Angelica

From: Sent: To: Subject: Keith Garrison <ndtbf@sbcglobal.net> Saturday, May 30, 2020 7:23 AM Planning Z2020-22

I have no issue with the building of a detached garage at this location.

Keith Garrison

This email was scanned by Bitdefender

CAUTION: This email originated from outside of the organization. Do not click links or open attachments unless you recognize the sender and know the content is safe.

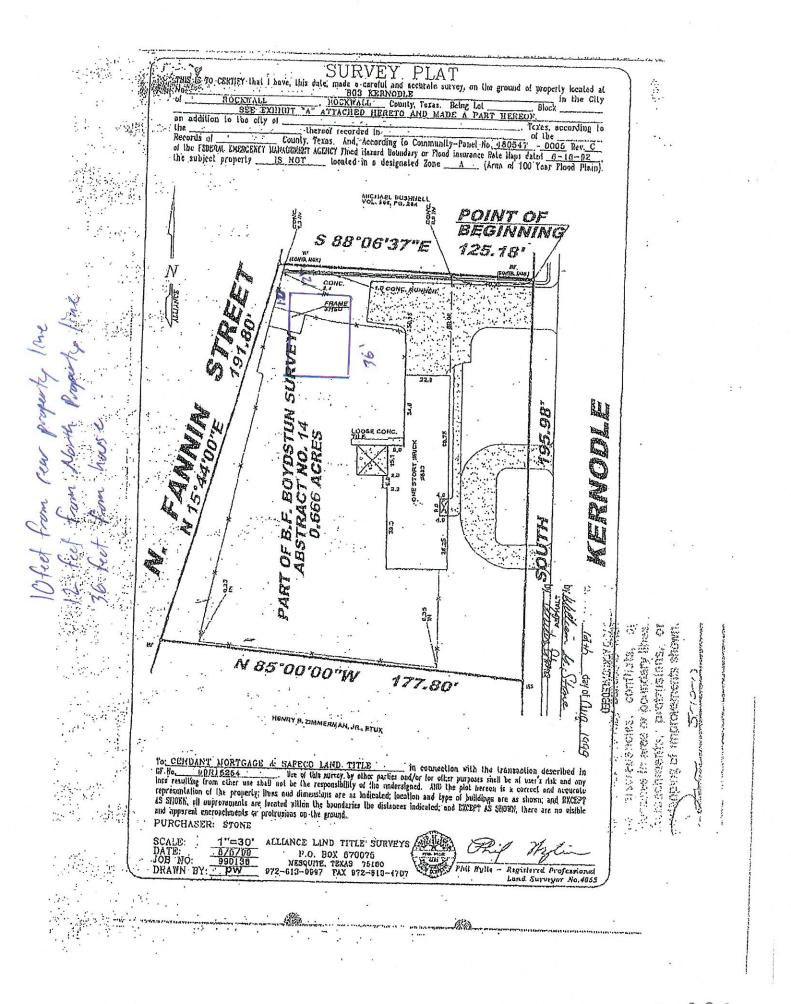
Gamez, Angelica

From: Sent: To: Subject: Elizabeth Trowbridge <e.trowbridge@att.net> Thursday, June 4, 2020 4:46 PM Planning CASE Z2020-022

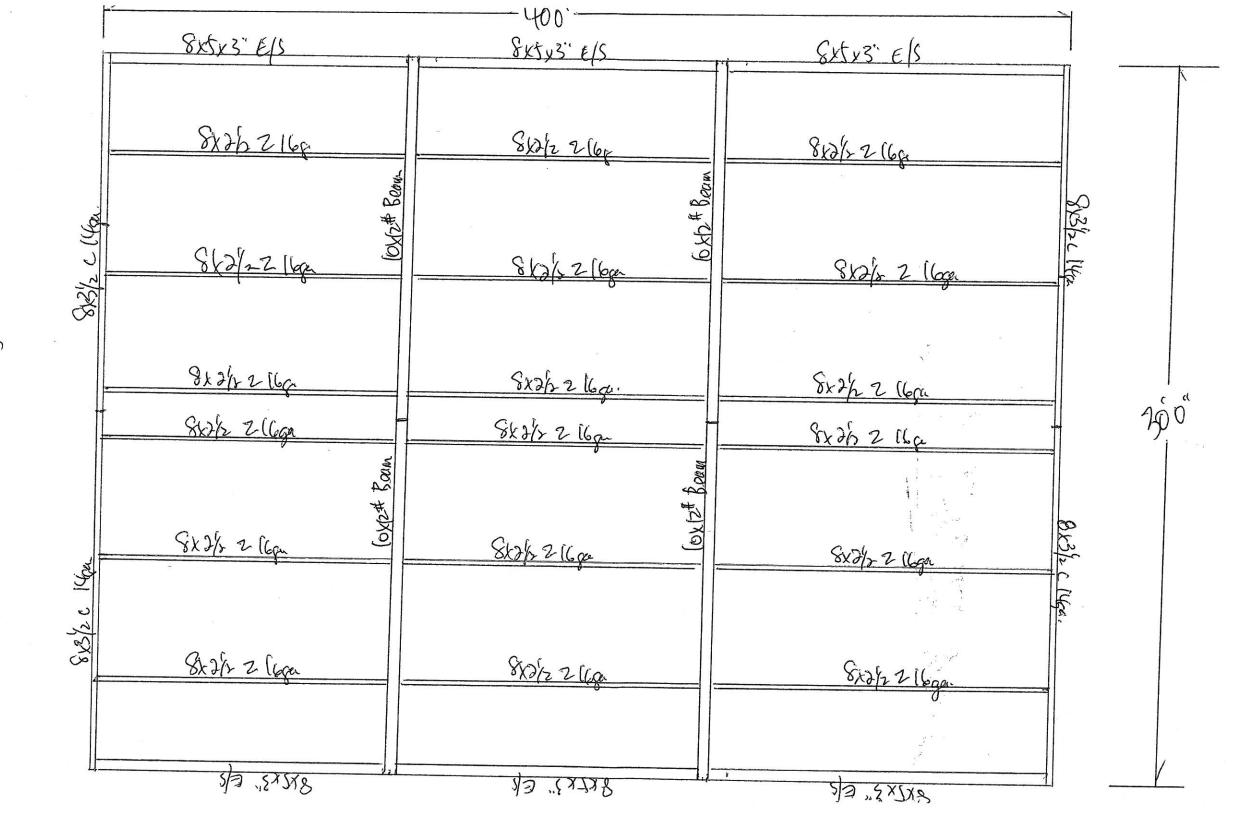
I AM IN FAVOR.

This email was scanned by Bitdefender

CAUTION: This email originated from outside of the organization. Do not click links or open attachments unless you recognize the sender and know the content is safe.

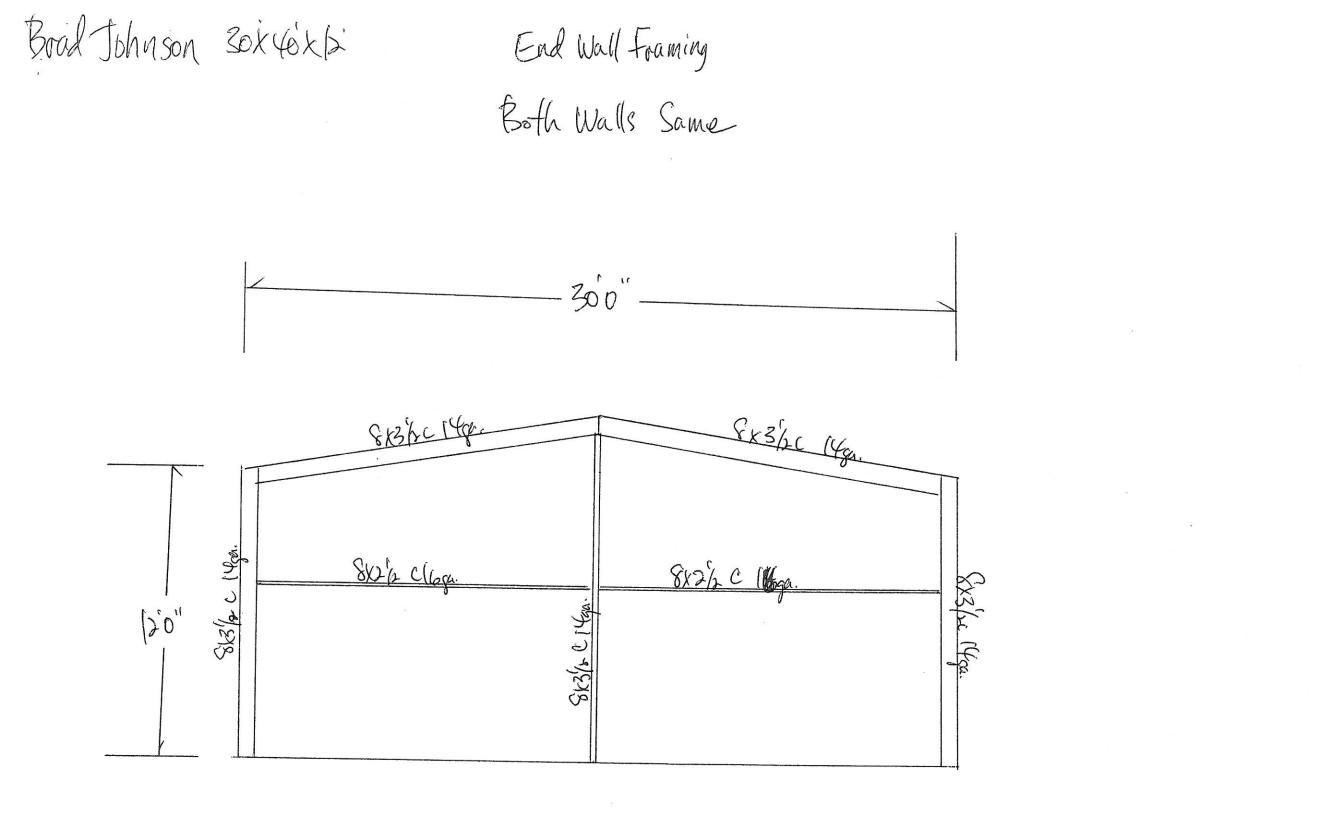


22020-022



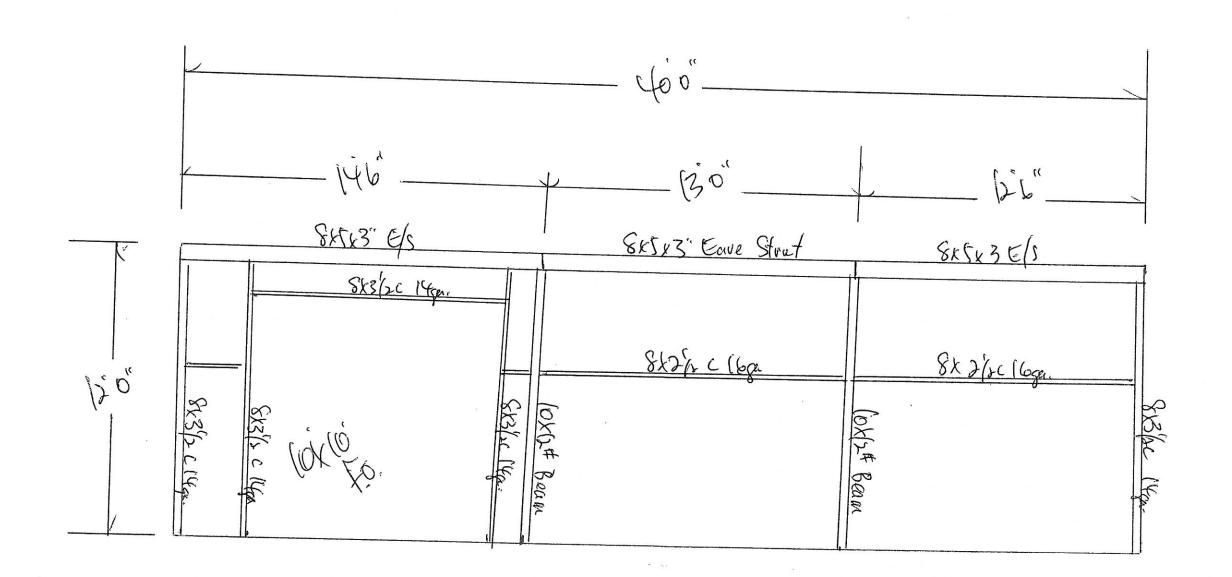
Root Framing

Brad Johnson

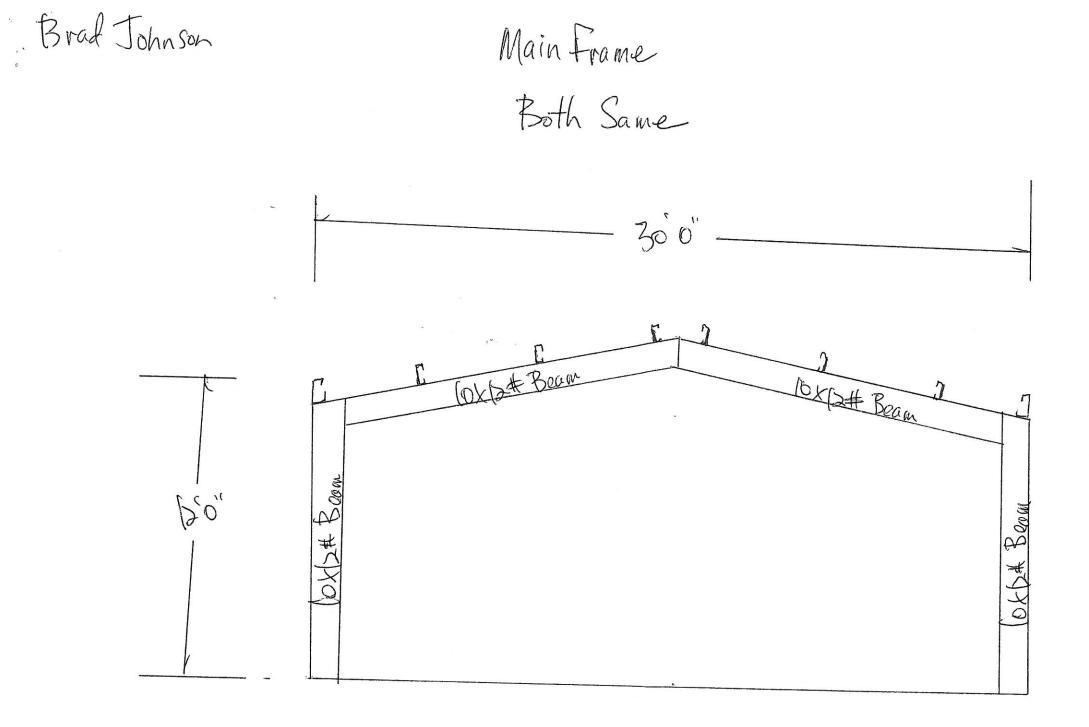


Brad Johnson 30x46x15

West Wall



Brad Johnson 30k46k12' East Sibe Wall 460" 56 -120-N46 SK5x3" ES SX5x3" Gave Strut 8K5x3" EG 8×3/2 C 1400 813/2 C1400 8×3/2016 8×3/20 (400 tox 12th Barrier St 3/2 (yr Cox /s # Benux Sv3/2 (yr) Sx3/rc 14 (2°0« St3/2c 14ga 8×3/2 144 (0 × 20. SX3/2c it lox10



CITY OF ROCKWALL

ORDINANCE NO. 20-XX

SPECIFIC USE PERMIT NO. S-XXX

AN ORDINANCE OF THE CITY COUNCIL OF THE CITY OF ROCKWALL, TEXAS, AMENDING THE UNIFIED DEVELOPMENT CODE (UDC) [ORDINANCE NO. 20-02] OF THE CITY OF ROCKWALL, ROCKWALL COUNTY, TEXAS, AS PREVIOUSLY AMENDED, SO AS TO GRANT A SPECIFIC USE PERMIT (SUP) TO ALLOW A DETACHED GARAGE THAT EXCEEDS THE MAXIMUM ALLOWABLE SIZE ON A 0.666-ACRE PARCEL OF LAND IDENTIFIED AS BLOCK 38 OF THE B. F. BOYDSTON ADDITION, CITY OF ROCKWALL, ROCKWALL COUNTY, TEXAS: MORE SPECIFICALLY DEPICTED AND DESCRIBED IN EXHIBIT 'A' OF THIS ORDINANCE; PROVIDING FOR SPECIAL CONDITIONS; PROVIDING FOR A PENALTY OF FINE NOT TO EXCEED THE SUM OF TWO THOUSAND DOLLARS (\$2,000.00) FOR EACH OFFENSE; PROVIDING FOR A SEVERABILITY CLAUSE; PROVIDING FOR A REPEALER CLAUSE; PROVIDING FOR AN EFFECTIVE DATE.

WHEREAS, the City has received a request from Brad Johnson for the approval of a Specific Use Permit (SUP) to allow a *Detached Garage* that exceeds the maximum allowable size on a 0.666-acre parcel of land identified as Block 38 of the B. F. Boydston Addition, City of Rockwall, Rockwall County, Texas, zoned Single-Family 7 (SF-7) District, addressed as 803 Kernodle Street, and being more specifically depicted and described in *Exhibit* 'A' of this ordinance, which herein after shall be referred to as the *Subject Property* and incorporated by reference herein; and

WHEREAS, the Planning and Zoning Commission of the City of Rockwall and the governing body of the City of Rockwall, in compliance with the laws of the State of Texas and the ordinances of the City of Rockwall, have given the requisite notices by publication and otherwise, and have held public hearings and afforded a full and fair hearing to all property owners generally, and to all persons interested in and situated in the affected area and in the vicinity thereof, the governing body in the exercise of its legislative discretion has concluded that the Unified Development Code (UDC) [Ordinance No. 20-02] of the City of Rockwall should be amended as follows:

NOW, THEREFORE, **BE IT ORDAINED** by the City Council of the City of Rockwall, Texas;

SECTION 1. That the Unified Development Code (UDC) [*Ordinance No. 20-02*] of the City of Rockwall, as heretofore amended, be and the same is hereby amended so as to grant a Specific Use Permit (SUP) allowing a *Detached Garage* as stipulated by Subsection 07.04, *Accessory Structure Development Standards*, of Article 05, *District Development Standards*, of the Unified Development Code (UDC) [*Ordinance No. 20-02*] on the *Subject Property*; and,

SECTION 2. That the Specific Use Permit (SUP) shall be subject to the requirements set forth in Subsection 07.04, Accessory Structure Development Standards, of Article 05, District Development Standards, of the Unified Development Code (UDC) [Ordinance No. 20-20] -- as heretofore amended and as may be amended in the future --, and to the following conditions:

Z2020-022: SUP for a Detached Garage Ordinance No. 20-XX; SUP # S-2XX

2.1. OPERATIONAL CONDITIONS

The following conditions pertain to the operation of a *Detached Garage* on the *Subject Property* and conformance to these conditions are required for continued operations:

- (1) The *Detached Garage* shall generally conform to the concept plan and the conceptual building elevations depicted in *Exhibits 'B'* & 'C' of this ordinance.
- (2) The Detached Garage shall not exceed a maximum size of 1,200 SF.
- (3) The Detached Garage shall not exceed a maximum of 15-feet in total height.
- (4) The subject property shall not have more than one (1) accessory building.
- (5) Prior to the acceptance of the structure from the City, the applicant will be required to extend the existing driveway to the structure and provide a gate in the fence allowing the structure to function as a *Detached Garage*.

2.2. COMPLIANCE

Approval of this ordinance in accordance with Subsection 02.02, *Specific Use Permits (SUP)*, of Article 11, *Development Applications and Review Procedures*, of the Unified Development Code (UDC) will require compliance to the following:

Upon obtaining a building permit, should the homeowner fail to meet the minimum operational requirements set forth herein and outline in the Unified Development Code (UDC), the City Council may (*after proper notice*) initiate proceedings to revoke the Specific Use Permit (SUP) in accordance with Section 2.02(F), *Revocation*, of Article 11, *Development Applications and Review Procedures*, of the Unified Development Code (UDC).

SECTION 3. That the official zoning map of the City be corrected to reflect the changes in zoning described herein.

SECTION 4. That all ordinances of the City of Rockwall in conflict with the provisions of this ordinance be, and the same are hereby repealed to the extent of that conflict.

SECTION 5. Any person, firm, or corporation violating any of the provisions of this ordinance shall be deemed guilty of a misdemeanor and upon conviction shall be punished by a penalty of fine not to exceed the sum of *TWO THOUSAND DOLLARS (\$2,000.00)* for each offence and each and every day such offense shall continue shall be deemed to constitute a separate offense.

SECTION 6. If any section or provision of this ordinance or the application of that section or provision to any person, firm, corporation, situation or circumstance is for any reason judged invalid, the adjudication shall not affect any other section or provision of this ordinance or the application of any other section or provision to any other person, firm, corporation, situation or circumstance, and the City Council declares that it would have adopted the valid portions and applications of the ordinance without the invalid parts and to this end the provisions of this ordinance shall remain in full force and effect.

SECTION 7. That this ordinance shall take effect immediately from and after its passage.

PASSED AND APPROVED BY THE CITY COUNCIL OF THE CITY OF ROCKWALL, TEXAS, THIS THE 6^{TH} DAY OF JULY, 2020.

	Jim Pruitt, I	Mayor
ATTEST:		
Kristy Cole, City Secretary		
APPROVED AS TO FORM:		
Frank J. Garza, <i>City Attorney</i>		
1 st Reading: <u>June 15, 2020</u>		
2 nd Reading: July 6, 2020		
Z2020-022: SUP for a Detached Garage Ordinance No. 20- <mark>XX</mark> ; SUP # S-2 <mark>XX</mark>	Page 3	City of Rockwall, Texas


Exhibit 'A' Location Map

<u>Address:</u> 803 Kernodle Street <u>Legal Description:</u> Block 38 of the B. F. Boydston Addition

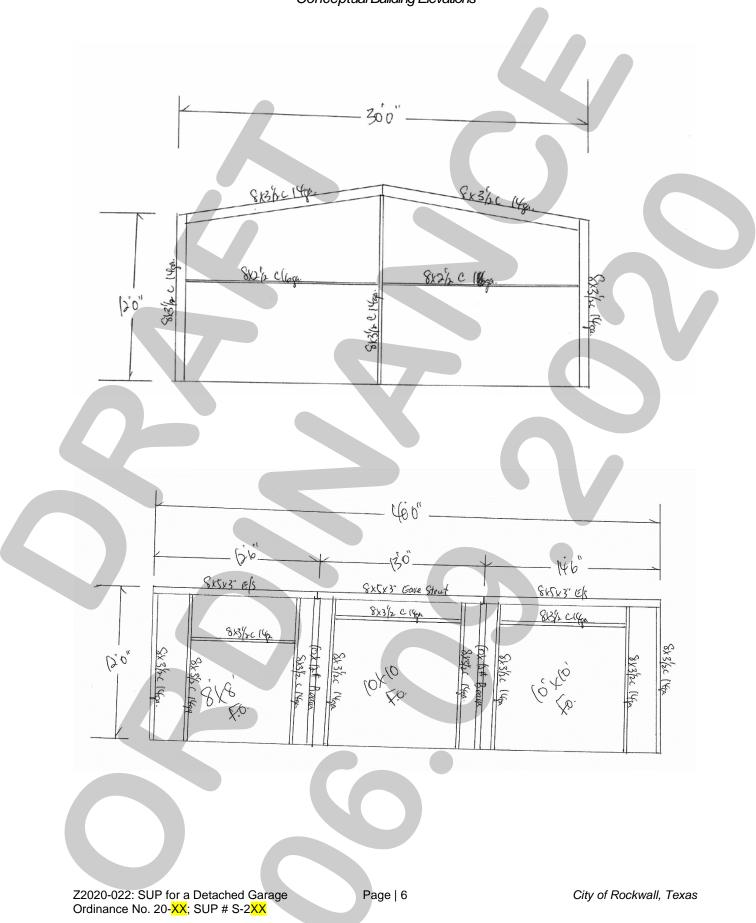


Z2020-022: SUP for a Detached Garage Ordinance No. 20-XX; SUP # S-2XX

Exhibit 'B': Concept Plan



Z2020-022: SUP for a Detached Garage Ordinance No. 20-XX; SUP # S-2XX Exhibit 'C': Conceptual Building Elevations





CITY OF ROCKWALL PLANNING AND ZONING COMMISSION CASE MEMO

PLANNING AND ZONING DEPARTMENT 385 S. GOLIAD STREET • ROCKWALL, TX 75087 PHONE: (972) 771-7745 • EMAIL: PLANNING@ROCKWALL.COM

TO:	Planning and Zoning Commission
DATE:	June 9, 2020
APPLICANT:	Angel Hernandez
CASE NUMBER:	P2020-021; Lots 1-5, Block A, Hernandez Addition (ETJ)

<u>SUMMARY</u>

Discuss and consider a request by Angel Hernandez for the approval of a <u>Preliminary Plat</u> for Lots 1-5, Block A, Hernandez Addition being a ten (10) acre tract of land identified as Tract 8-05 of the J. Merriman Survey, Abstract No. 155, Rockwall County, Texas, situated within the Extraterritorial Jurisdiction (ETJ) of the City of Rockwall, addressed as 3533 Backland Road, and take any action necessary.

PLAT INFORMATION

- The applicant is requesting to preliminary plat a ten (10) acre tract of land (*i.e. Tract 8-05 of the J. Merriman Survey, Abstract No. 155*) into five (5) lots (*i.e. Lots 1-5, Block A, Hernandez Addition*) for the purpose of establishing a lot layout for a single-family residential development. The subject property is addressed as 3533 Backland Road, and is situated within the Extraterritorial Jurisdiction (ETJ) of the City of Rockwall.
- ☑ The purpose of the *preliminary plat* is to provide sufficient information to evaluate and review the general design of the development ensuring compliance with Chapter 38, *Subdivisions*, of the City's Municipal Code of Ordinances, the City's *Standards of Design and Construction Manual*, and *Exhibit 'A'*, *Subdivision Regulations for Review of Plats in the Extraterritorial Jurisdiction (ETJ) of the City of Rockwall*, of the *Interim Interlocal Agreement* between Rockwall County and the City of Rockwall. The proposed preliminary plat <u>does not</u> meet the intent and stated purpose for development of the site.
- ☑ The proposed subdivision of the lots for the subject property are required to meet the applicable subdivision regulations established in *Exhibit 'A'* of the *Interim Interlocal Cooperation Agreement* between Rockwall County and the City of Rockwall.
- ☑ The surveyor has <u>not</u> completed the technical revisions requested by staff, and this preliminary plat as submitted to staff does not conform to the requirements for plats as stipulated by the Chapter 38, *Subdivisions*, of the *Municipal Code of Ordinances* and *Exhibit 'A*' of the *Interim Interlocal Cooperation Agreement* between Rockwall County and the City of Rockwall, and is recommended for denial.
- Denial of this plat by the City Council should indicate a denial without prejudice to allow the applicant the ability to resubmit the plat in conformance to the technical requirements stipulated by the *Interim Interlocal Agreement*.

CONDITIONS OF APPROVAL

If the Planning and Zoning Commission chooses to recommend approval of a preliminary plat for *Lots 1-5, Block A, Hernandez Addition*, staff would propose the following conditions to be met for the approval of the preliminary plat:

(1) All technical comments from City Staff (*i.e. Engineering, Planning and Fire Department*) and Rockwall County shall be addressed prior to submittal of civil engineering plans.

- (2) The applicant must provide a *Will Serve* letter from Blackland Water Supply Company for City approval of the water source for the subject property.
- (3) The applicant must provide a letter from Rockwall County for issuance of septic system permit; however, the roadway is required to be constructed and accepted prior to issuance of the septic permit.
- (4) The applicant shall be required to dedicate the sufficient space for a cul-de-sac at the end of the public right-of-way per the Engineering Department's *Standards of Design and Construction Manual*.
- (5) Submittal and approval of a final plat is required prior to construction of the roadway adjacent to the proposed residential lots.
- (6) Any construction resulting from the approval of this plat shall conform to the requirements set forth by the Unified Development Code (UDC), the International Building Code (IBC), the Rockwall Municipal Code of Ordinances, city adopted engineering and fire codes and with all other applicable regulatory requirements administered and/or enforced by the state and federal government.

STAFF USE ONLY DEVELOPMENT APPLICATION PLANNING & ZONING CASE NO. NOTE: THE APPLICATION IS NOT CONSIDERED ACCEPTED BY THE City of Rockwall CITY UNTIL THE PLANNING DIRECTOR AND CITY ENGINEER HAVE Planning and Zoning Department SIGNED BELOW. 385 S. Goliad Street DIRECTOR OF PLANNING: Rockwall, Texas 75087 **CITY ENGINEER:**

Please check the appropriate box below to indicate the type of development request [SELECT ONLY ONE BOX]:

Platting Application Fees:

- [] Master Plat (\$100.00 + \$15.00 Acre) 1
- [] Preliminary Plat (\$200.00 + \$15.00 Acre)¹ [] Final Plat (\$300.00 + \$20.00 Acre)¹
- [] Replat (\$300.00 + \$20.00 Acre)¹
- [] Amending or Minor Plat (\$150.00)
- [] Plat Reinstatement Request (\$100.00)

Site Plan Application Fees:

- [] Site Plan (\$250.00 + \$20.00 Acre)¹
- [] Amended Site Plan/Elevations/Landscaping Plan (\$100.00)

Zoning Application Fees:

- [] Zoning Change (\$200.00 + \$15.00 Acre) 1
- [] Specific Use Permit (\$200.00 + \$15.00 Acre) 1
- [] PD Development Plans (\$200.00 + \$15.00 Acre) 1

Other Application Fees:

- [] Tree Removal (\$75.00)
- [] Variance Request (\$100.00)

3517 Blackland Rd Royse City, TX 75189

1: In determining the fee, please use the exact acreage when multiplying by the per acre amount. For requests on less than one acre, round up to one (1) acre.

P2020-021

PROPERTY INFORMATION [PLEASE PRINT]

this application to be true and certified the following:

Address

Subdivision

General Location

ZONING, SITE PLAN AND PLATTING INFORMATION [PLEASE PRINT]

Current Zoning			Current Use	
Proposed Zoning			Proposed Use	
Acreage	0	Lots [Current]		Lots [Proposed]

[] SITE PLANS AND PLATS: By checking this box you acknowledge that due to the passage of <u>HB3167</u> the City no longer has flexibility with regard to its approval process, and failure to address any of staff's comments by the date provided on the Development Calendar will result in the denial of your case.

OWNER/APPLICANT/AGENT INFORMATION [PLEASE PRINT/CHECK THE PRIMARY CONTACT/ORIGINAL SIGNATURES ARE REQUIRED]

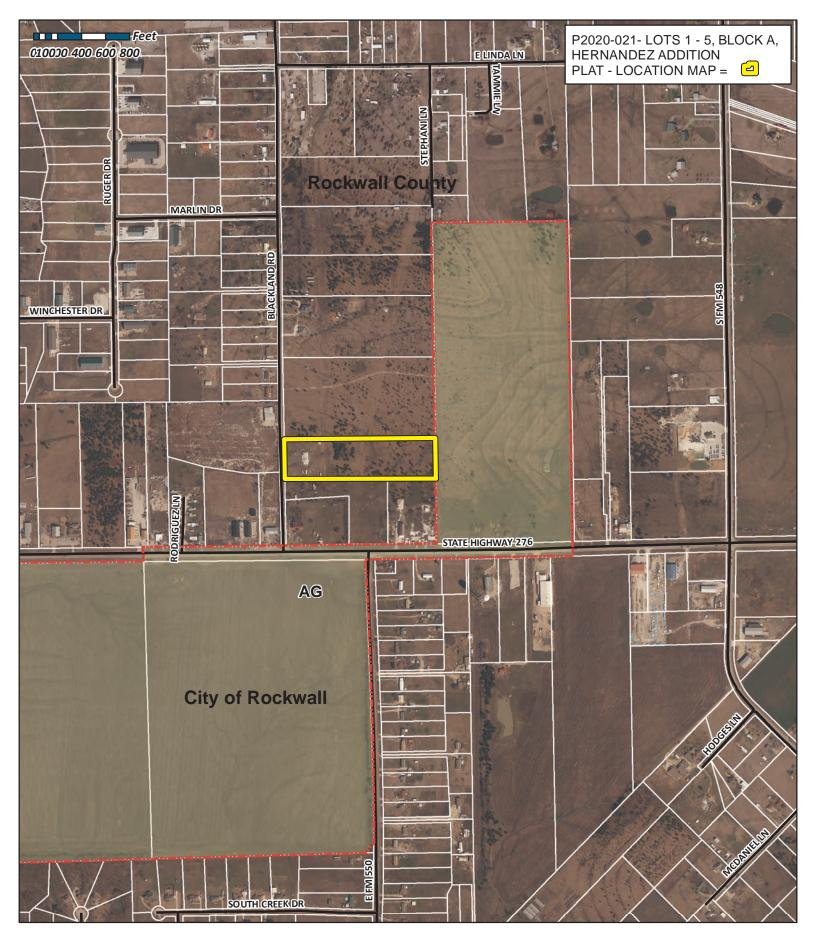
[] Owner	Husel Hernonder	[] Applicant	
Contact Person	(() (Contact Person	
Address	597 Sun Valuer dr	Address	
City, State & Zip	Fate, TX 75189	City, State & Zip	
Phone	214-713-6259	Phone	
E-Mail	angel Hernandle + 41910 gmail.com	E-Mail	

NOTARY VERIFICATION [REQUIRED] Ausel Hernendez, Daniel Hernendez, Elun Hilario Before me, the undersigned authority, on this day personally appeared ______ [Owner] the undersigned, who stated the information on

"I hereby certify that I am the owner for the purpose of this application; all information submitted herein is true and correct; and the application fee of \$_500, w, to cover the cost of this application, has been paid to the City of Rockwall on this the 15 day of m_2 , 2020. By signing this application, I agree that the City of Rockwall (i.e. "City") is authorized and permitted to provide information contained within this application to the public. The City is also authorized and permitted to reproduce any copyrighted information submitted in conjunction with this application, if such reproduction is associated or in response to a request for public ---- WORGANS information."

Given under my hand and seal of office on this the for fund fund fund for the signature	15 day of Mary, 2020	NOTARY PUBLIC - STATE OF TEXAS ID# 1078404-7 COMM. EXP. 02-28-2021
Notary Public in and for the State of Texas	Eljabeth A Moy	My Commission Expires $02 - 2\delta - 2021$

DEVELOPMENT APPLICATION « CITY OF ROCKWALL « 385 SOUTH GOLIAD STREET « ROCKWALL, TX 75087 « [P] (972) 771-7745 « [F] (972) 771-7727





City of Rockwall Planning & Zoning Department 385 S. Goliad Street

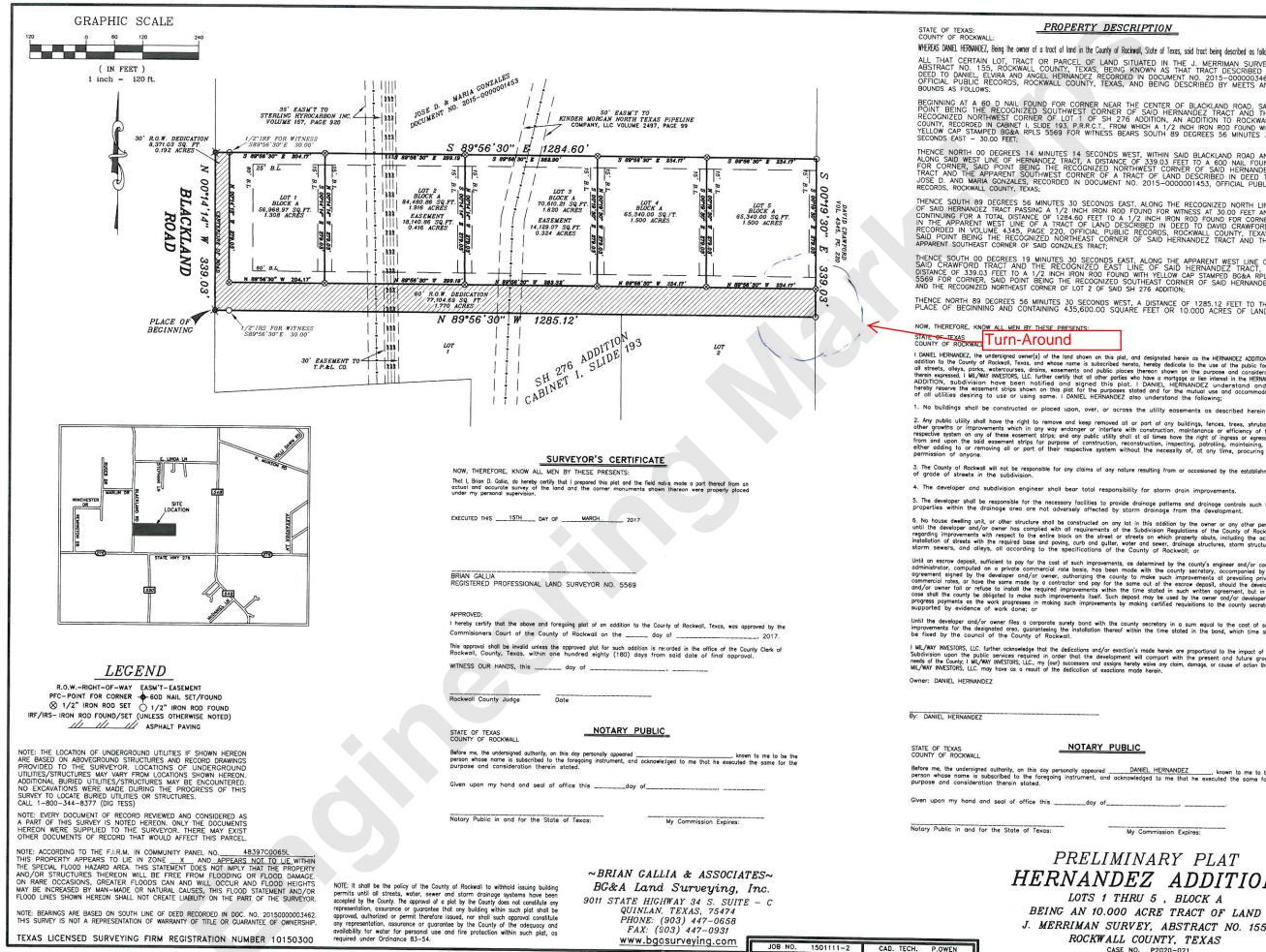
Rockwall, Texas 75032

(W): www.rockwall.com

(P): (972) 771-7745

The City of Rockwall GIS maps are continually under development and therefore subject to change without notice. While we endeavor to provide timely and accurate information, we make no guarantees. The City of Rockwall makes no warranty, express or implied, including warranties of merchantability and fitness for a particular purpose. Use of the information is the sole responsibility of the user.





PRELIMINARY PLAT HERNANDEZ ADDITION LOTS 1 THRU 5 , BLOCK A BEING AN 10.000 ACRE TRACT OF LAND J. MERRIMAN SURVEY, ABSTRACT NO. 155 ROCKWALL COUNTY, TEXAS CASE NO. P2020-02

PROPERTY DESCRIPTION

WHEREAS DANIEL HERWANDEZ, Being the owner of a tract of land in the County of Rackwall, State of Texas, said tract being described as follows: ALL THAT CERTAIN LOT, TRACT OR PARCEL OF LAND SITUATED IN THE J. MERRIMAN SURVEY, ABSTRACT NO. 155, ROCKWALL COUNTY, TEXAS, BEING KNOWN AS THAT TRACT DESCRIBED IN DEED TO DANIEL, ELVIRA AND ANGEL HERMANDEZ RECORDED IN DOCUMENT NO. 2015-0000003462, OFFICIAL PUBLIC RECORDS, ROCKWALL COUNTY, TEXAS, AND BEING DESCRIBED BY MEETS AND

BEGINNING AT A 60 D NAIL FOUND FOR CORNER NEAR THE CENTER OF BLACKLAND ROAD, SAID POINT BEING THE RECOGNIZED SOUTHWEST CORNER OF SAID HERMANDEZ TRACT AND THE RECOGNIZED NORTHWEST CORNER OF LOT 1 OF SH 276 ADDITION, AN ADDITION TO ROCKWALL COUNTY, RECORDED IN CABINET I, SLIDE 193, P.R.R.C.T., FROM WHICH A 1/2 INCH IRON ROD FOUND WITH YELLOW CAP STAMPED BC&A RPLS 5569 FOR WITNESS BEARS SOUTH 89 DEGREES 56 MINUTES 30 SECONDS EAST - 30.00 FEET;

THENCE NORTH 00 DEGREES 14 MINUTES 14 SECONDS WEST, WITHIN SAID BLACKLAND ROAD AND ALONG SAID WEST LINE OF HERNANDEZ TRACT, A DISTANCE OF 339.03 FEET TO A 60D NAIL FOUND FOR CORNER, SAID POINT BEING THE RECOGNIZED NORTHWEST CORNER OF SAID HERNANDEZ TRACT AND THE APPARENT SOUTHWEST CORNER OF A TRACT OF LAND DESCRIBED IN DEED TO JOSE D. AND MARIA GONZALES, RECORDED IN DOCUMENT NO. 2015-0000001453, OFFICIAL PUBLIC RECORDS, ROCKWALL COUNTY, TEXAS;

THENCE SOUTH 89 DECREES 56 MINUTES 30 SECONDS EAST, ALONG THE RECOGNIZED NORTH LINE OF SAID HERNANDEZ TRACT PASSING A 1/2 INCH IRON ROD FOUND FOR WITNESS AT 30.00 FEET AND CONTINUING FOR A TOTAL DISTANCE OF 1284.60 FEET TO A 1/2 INCH IRON ROD FOUND FOR CORNER IN THE APPARENT WEST LINE OF A TRACT OF LAND DESCRIBED IN DEED TO DAVID CRAWFORD, RECORDED IN VOLUME 4345, PAGE 220, OFFICIAL PUBLIC RECORDS, ROCKWALL COUNTY, TEXAS, SAID POINT BEING THE RECOGNIZED NORTHEAST CORNER OF SAID HERNANDEZ TRACT AND THE APPARENT SOUTHEAST CORNER OF SAID GONZALES TRACT;

THENCE SOUTH 00 DEGREES 19 MINUTES 30 SECONDS EAST, ALONG THE APPARENT WEST LINE OF SAID CRAWFORD TRACT AND THE RECOGNIZED EAST LINE OF SAID HERNANDEZ TRACT, A DISTANCE OF 339.03 FEET TO A 1/2 INCH IRON ROD FOUND WITH YELLOW CAP STAMPED BG&A RPLS 5569 FOR CORNER, SAID POINT BEING THE RECOGNIZED SOUTHEAST CORNER OF SAID HERNANDEZ AND THE RECOGNIZED NORTHEAST CORNER OF LOT 2 OF SAID SH 276 ADDITION;

THENCE NORTH 89 DECREES 56 MINUTES 30 SECONDS WEST, A DISTANCE OF 1285.12 FEET TO THE PLACE OF BEGINNING AND CONTAINING 435,600.00 SQUARE FEET OR 10.000 ACRES OF LAND.

COUNT OF ROCKMARL I DANIEL HERNANDEZ, the undersigned somer(s) of the land shown on this plat, and designated herein as the HERNANDEZ ADDITION, an addition to the County of Reckward, Texas, and whose name is subscribed hereto, hereby dedicate to the use of the public forever all streets, alleys, parks, extend, Texas, and whose name is subscribed hereto, hereby dedicate to the use of the public forever all streets, alleys, parks, extend, Texas, and whose name is subscribed hereto, hereby dedicate to the use of the public forever therein expressed i ML/WW INCENDS, LC further certify that all other parties who have a mortgage or lien interest in the HERNANDEZ ADDITION, subdivision have been notified and signed this plat. I DANIEL HERNANDEZ understand and do hereby reserve the essement strips shown on this plat for the puppases stated and for the mutual use and accommodation of all utilities desiring to use or using same. I DANIEL HERNANDEZ also understand the following:

2. Any public utility shall have the right to remove and keep removed all or part of any buildings, fences, trees, shrubs, or other grawths or improvements which in any way endanger or interfere with construction, maintenance or efficiency of their respective system on any of these easement strips; and any public utility shall at all times have the right of ingress or egress to, either adding to or removing all or part of their respective system without the necessity of, at any time, procuring the permission of anyone.

3. The County of Rockwall will not be responsible for any claims of any nature resulting from or occasioned by the establishment of grade of streets in the subdivision.

4. The developer and subdivision engineer shall bear total responsibility for storm drain improvements.

5. The developer shall be responsible for the necessary facilities to provide drainage patterns and drainage controls such that properties within the drainage area are not adversely affected by storm drainage from the development.

6. No house dwelling unit, or other structure shall be constructed on any lot in this addition by the owner or any other person until the developer and/or owner has complied with all requirements of the Subdivision Regulations of the County of Rockwall regarding improvements with respect to the entire black on the street or streets on which property abuts, including the actual installation of streets with the required base and powing, curb and guiter, water and sever, drainage structures, storm structures, storm severs, and alleys, all according to the specifications of the County of Rockwall; or

Until an escrow deposit, sufficient to pay for the cost of such improvements, as determined by the county's engineer and/or county administrator, computed on a private commercial rate basis, has been made with the county secretary, accompanied by an agreement signed by the developer and/or owner, authorizing the county to make such improvements at prevailing private commercial rates, or have the same made by a contractor and pay for the same out of the escrow deposit, should the developer and/or owner county such as a such arithmeter to an experiment as the required improvements within the time stated in such written agreement, but in no cose shall the county be obligated to make such improvements itself. Such deposit may be used by the owner and/or developer as supported by evidence of work progresses in making such improvements by making certified requisitions to the county secretary.


Until the developer and/or owner files a corporate surety band with the county secretary in a sum equal to the cost of such improvements for the designated area, guaranteeing the installation thereof within the time stated in the band, which time shall be fixed by the council of the County of Rockwall.

I MIL/WAY INVESTORS, LLC. further acknowledge that the dedications and/or exaction's made herein are proportional to the impact of the Subdivision upon the public services required in order that the development will compart with the present and future growth needs of the county. I MIL/WAY INVESTORS, LLC. my (our) successors and actions made herein.

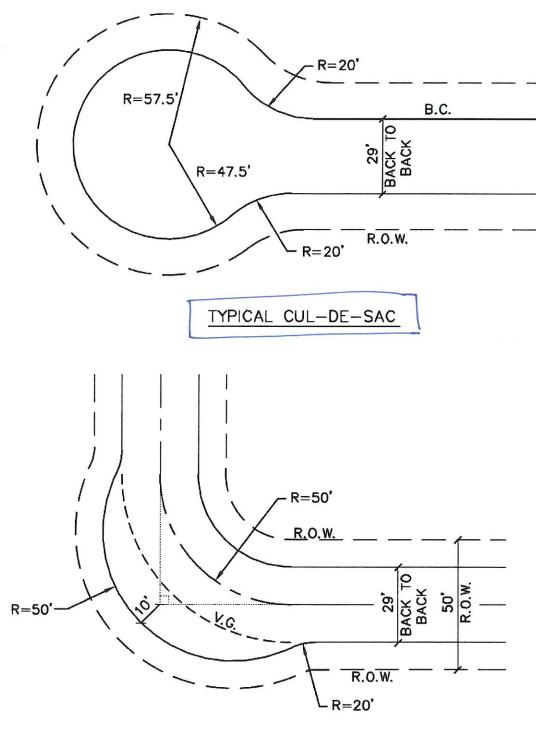
NOTARY PUBLIC

Before me, the undersigned authority, on this day personally appeared <u>DANIEL HERNANDEZ</u>, known to me to be the person whose name is subscribed to the foregoing instrument, and acknowledged to me that he executed the same for the purpose and consideration therein stated.

My Commission Expires:







TYPICAL EYEBROW

Figure 2.1C: Typical Thoroughfare Cross Sections

City of Rockwall



Project Plan Review History

Revision 1 Comments are Highlighted

								Applied	E /1E /2020	۸C
Project Name Lo Type PL Subtype PF	2020-021 ots 1-5, Hernandez Addition LAT RELIMINARY &Z HEARING	ı	Owne Appli	-	. HERNANDI	EZ		Applied Approved Closed Expired Status	5/15/2020 5/21/2020	AG DG
		City, Ct. 1 7	-							
Site Address		City, State Zi	•							
3517 BLACKLAND RD		Royse City,	Tx 75189					Zoning		
Subdivision		Tract		Block	Lot No	P	arcel No	General Pla	in	
Subdivision		Tract		Block	Lot No	P	arcel No	General Pla	in	
	5 Contact	Tract Sent	Due	Block	Lot No		arcel No	General Pla Remarks	in	
Subdivision Type of Review / Notes BUILDING	s Contact Russell McDowell		Due 5/22/2020	Received	Elapsed		arcel No		In	

(5/20/2020 1:49	PM SJ)						
M - All properties	s must have frontage on	a City Street					
M - Roadway to b	pe designed and constru	cted per City Sta	andards				
M - All streets to	be concrete. 50' ROW, 2	9' back-to-back	paving. Street	ts must be curb	and gut	ter style. No asphal	t or rock streets.
M - No dead-end	streets, must have a tur	naround or con	nection.				
M - Must confirm	n septic system availabili	ty with Rockwal	l County. Lots	to be 1.5 acres	minimur	n.	
M - Utilities are n	not to be in separate lots	. They will be in	an easement	that is part of	he prope	erty.	
The following iter	ms are for your informat	tion for enginee	ring design				
- 4% Engineering	Inspection Fees	-					
- Impact Fees							
- Engineering plar	n review fees apply.						
- No structures in	n easements. Min. easem	ent width is 20'					
- Required 10' uti	lity easement required a	along all public s	treet frontage	e			
- Alleys to be 20' I	ROW, 12' wide paving.						
- Must loop 8" wa	ater line on site. No deac	d-end lines allow	ed.				
	-		-			•	per the facilities agreement with Rockwall
		e flow off the pr	operty. Draina	age areas large	than 20	acres will need a d	etention study. Review fees apply.
- No lot-to-lot dra	-						
	s are allowed in detention						
•	3' and taller must be des	•	-	er.			
- All walls must be	e rock or stone face. No	smooth concret	e walls.				
- No trees within	10' of non-steel encased	I public utilities.					
	eway spacing requireme						
- Must meet City	of Rockwall Standards o	of Design.					
ENGINEERING	Sarah Johnston	6/3/2020	6/10/2020	6/4/2020	1	COMMENTS	Revision 1 Comments

Received

Elapsed Status

Remarks

Type of Review / Notes Contact

Sent

Due

 (6/4/2020 2:19 PM SJ) M - Roadway to be designed and constructed per City Standards M - All streets to be concrete. 50' ROW, 29' back-to-back paving. Streets must be curb and gutter style. No asphalt or rock streemed and constructed per City Standards. M - All streets to be concrete. 50' ROW, 29' back-to-back paving. Streets must be curb and gutter style. No asphalt or rock streemed and constructed per City Standards. M - No dead-end streets, must have a turnaround or connection. M - Must confirm septic system availability with Rockwall County. Lots to be 1.5 acres minimum. The following items are for your information for engineering design - 4% Engineering Inspection Fees 	eets.
 M - All streets to be concrete. 50' ROW, 29' back-to-back paving. Streets must be curb and gutter style. No asphalt or rock streets M - No dead-end streets, must have a turnaround or connection. M - Must confirm septic system availability with Rockwall County. Lots to be 1.5 acres minimum. The following items are for your information for engineering design - 4% Engineering Inspection Fees 	eets.
 M - All streets to be concrete. 50' ROW, 29' back-to-back paving. Streets must be curb and gutter style. No asphalt or rock streets M - No dead-end streets, must have a turnaround or connection. M - Must confirm septic system availability with Rockwall County. Lots to be 1.5 acres minimum. The following items are for your information for engineering design - 4% Engineering Inspection Fees 	eets.
 M - No dead-end streets, must have a turnaround or connection. M - Must confirm septic system availability with Rockwall County. Lots to be 1.5 acres minimum. The following items are for your information for engineering design - 4% Engineering Inspection Fees 	
M - Must confirm septic system availability with Rockwall County. Lots to be 1.5 acres minimum. The following items are for your information for engineering design - 4% Engineering Inspection Fees	
The following items are for your information for engineering design - 4% Engineering Inspection Fees	
- 4% Engineering Inspection Fees	
- Impact Fees	
- Engineering plan review fees apply.	
- No structures in easements. Min. easement width is 20'.	
 Required 10' utility easement required along all public street frontage 	
- Alleys to be 20' ROW, 12' wide paving.	
- Must loop 8" water line on site. No dead-end lines allowed.	
- Water to be serviced by Blackland Water Supply. They currently do not have any additional water taps allowed per the facili	ities agreement with Rockwall
- Detention is required if you increase the flow off the property. Drainage areas larger than 20 acres will need a detention stud	dy. Review fees apply.
- No lot-to-lot drainage allowed.	
- No vertical walls are allowed in detention easements.	
- Retaining walls 3' and taller must be designed by a structural engineer.	
- All walls must be rock or stone face. No smooth concrete walls.	
- No trees within 10' of non-steel encased public utilities.	
- Must meet driveway spacing requirements	
- Must meet City of Rockwall Standards of Design	
FIRE Ariana Hargrove 5/15/2020 5/22/2020 5/19/2020 4 APPROVED	
FIRE Ariana Hargrove 6/3/2020 6/10/2020 6/3/2020 APPROVED	Revision 1 comments-see note
(6/3/2020 3:53 PM SK)	
Note: Water supply for fire protection must be provided in accordance with the adopted Fire Code prior to construction of an	v buildings.
GIS Lance Singleton 5/15/2020 5/22/2020	<u> </u>
PLANNING David Gonzales 5/15/2020 5/22/2020 5/21/2020 6 COMMENTS	See comments

Туре	of Rev	/iew	Notes	Contact
------	--------	------	-------	---------

Sent

Due

Received Elapsed Status

Remarks

P2020-021; Preliminary Plat for Lots 1-5, Block A, Hernandez Addition - ETJ

Please address the following comments (M= Mandatory Comments; I = Informational Comments)

I.1 This is a request for the approval of a Preliminary Plat for Lots1-5, Block A, Hernandez Addition being a ten (10) acre tract of land identified as Tract8-05 of the J. Merriman Survey, Abstract No. 155, Rockwall County, Texas, situated within the Extraterritorial Jurisdiction (ETJ) of the City of Rockwall, addressed as 3533 Backland Road.

1.2 For questions or comments concerning this case please contact David Gonzales in the Planning Department at(972) 772-6488 or email dgonzales@rockwall.com.

M.3 For reference, include the case number (P2020-021) in the lower right-hand corner of all pages of all revised plan submittals (i.e. site plan and landscape plan).

1.4 This project is subject to all requirements stipulated by the Interim Interlocal Cooperation Agreement for Subdivision Regulation between Rockwall County and the City of Rockwall and is applicable to the subject property.

M.5 Please refer to the mark-ups on the Checklist for Plat Submittals provided by staff as found in the Interim Interlocal Cooperative Agreement for Subdivision Regulation document and make the following corrections and/or provide a statement for each of the following items

- a) Case number
- b) Title Block
- c) Lot and Block
- d) Building Setbacks
- e) Easements
- f) Utilities
- g) Streets
- h) Right-of-Way and Centerline
- i) Additional Right-of-Way
- j) Corner Clips
- k) Topographical Contours
- I) Drainage Areas
- m) Wooded Areas
- n) Proposed Improvements
- o) Water Sources
- p) Sewage Disposal
- q) Statement of Service
- r) Dedication
- s) Standard Plat Wording
- t) Plat Approval Signatures

M.6 Please provide two (2) large copies [18" X 24" FOLDED] and one PDF version for a subsequent/final review by staff.

1.7 Staff has identified the aforementioned items necessary to continue the submittal process Please make these revisions and corrections and return to staff as soon as practical, and provide any additional information that is requested

1.8 Please note that once the plat has been approved by the Planning and Zoning Commission and City Council, all staff comments are to be addressed and all revisions are to be approved (by staff) prior to the plat being submitted on mylar for filing.

Type of Review / Notes	Contact	Sent	Due	Received	Elapsed Status	Remarks
I.9 The Planning a	nd Zoning Work Sessi	on Meeting wil	l be held on N	1ay 26, 2020.		
I.10 The Planning a	ind Zoning Regular Me	eeting will be he	eld on June 9,	2020.		
I.11 The City Cound	cil meeting for this cas	e is scheduled	to be held on	June 15, 2020).	
I.12 IN LIEU OF ATT	FENDING IN PERSON A	ND IN AN EFFO	RT TO COMP	LY WITH CDC	RECOMMENDATIONS REG	ARDING SOCIAL DISTANCINGSPECIAL NOTES
PERTAINING TO "RI	EMOTELY" OR "VIRTUA	ALLY" PARTICIPA	TING IN THE	PLANNING AI	ND ZONING COMMISSION	WORK SESSION MEETING WILL BE PROVIDED TO
APPLICANTS PRIOR	TO THE SCHEDULED	MEETING. ALL I	MEETINGS WI	LL BE HELD IN	N THE CITY'S COUNCIL CHA	MBERS AND BEGIN AT6:00 P.M. PLEASE CONTACT STAFF
SHOULD YOU HAV	E ANY QUESTIONS.					
PLANNING	David Gonzales	6/3/2020	6/10/2020	6/4/2020	1 COMMENTS	Revision 1

Type of Review / Notes	Contact	Sent	Due	Received	Elapsed Status
Type of neview/ notes	contact	Jene	Duc	Received	Liapseu Status

(6/4/2020 4:49 PM DG)

P2020-021; Revision 1 Preliminary Plat for Lots 1-5, Block A, Hernandez Addition - ETJ

Please address the following comments (M= Mandatory Comments; I = Informational Comments)

1.1 This is a request for the approval of a Preliminary Plat for Lots1-5, Block A, Hernandez Addition being a ten (10) acre tract of land identified as Tract8-05 of the J. Merriman Survey, Abstract No. 155, Rockwall County, Texas, situated within the Extraterritorial Jurisdiction (ETJ) of the City of Rockwall, addressed as 3533 Backland Road.

1.2 For questions or comments concerning this case please contact David Gonzales in the Planning Department at(972) 772-6488 or email dgonzales@rockwall.com.

1.3 This project is subject to all requirements stipulated by the Interim Interlocal Cooperation Agreement for Subdivision Regulation between Rockwall County and the City of Rockwall and is applicable to the subject property.

M. 4 Please refer to the mark-ups on the Checklist for Plat Submittals provided by staff as found in the Interim Interlocal Cooperative Agreement for Subdivision Regulation document and make the following corrections and/or provide a statement for each of the following items

a) Topographical Contours – 2-ft contours

b) Drainage Areas

c) Proposed Improvements

d) Water Sources – Must provide a Will Serve letter from Blackland for City approval of water source

e) Sewage Disposal – Must provide a letter from Rockwall County for issuance of septic system permit The roadway is required to be constructed and accepted prior to issuance of a septic permit.

f) Dedication - Provide all language as indicated under Section 5, Certification and Dedication Language, (a) Owners Certification, of Exhibit 'A', Subdivision Regulations for Review of Plats in the ETJ of the Interim Interlocal Agreement.

g) Standard Plat Wording - Provide all language as indicated under Section 5, Certification and Dedication Language, (a) Owners Certification, of Exhibit 'A', Subdivision Regulations for Review of Plats in the ETJ of the Interim Interlocal Agreement.

h) Plat Approval Signatures – See the Signature Block as indicated under Section 5, Certification and Dedication Language, (d) Signature Block, of Exhibit 'A', Subdivision Regulations for Review of Plats in the ETJ of the Interim Interlocal Agreement.

M.5 Please provide one (1) large copy [18" X 24" FOLDED] and one PDF version for a subsequent/final review by staff.

1.6 Please note that once the plat has been approved by the Planning and Zoning Commission and City Council, all staff comments are to be addressed and all revisions are to be approved (by staff) prior to the plat being submitted on mylar for filing.

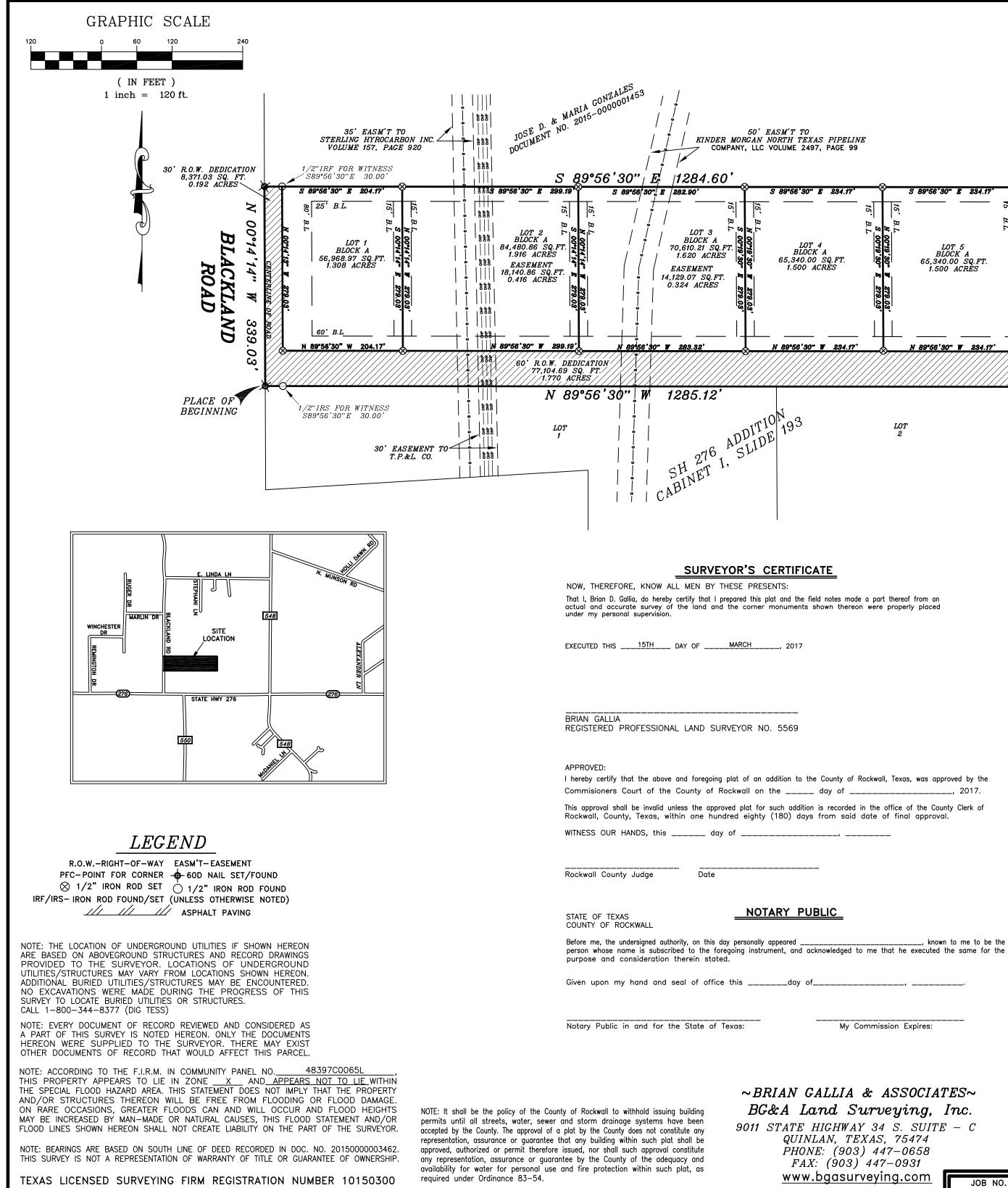
M.7 Once staff has approved the plat for filing the mylar copies must be signed by the Rockwall County Judge prior to staff accepting the plat for filing purposes I.8 The Planning and Zoning Regular Meeting will be held on June 9, 2020.

1.9 The City Council meeting for this case is scheduled to be held on June 15, 2020.

I.10 THE ROCKWALL PLANNING AND ZONING COMMISSION MEETING WILL BE HELD IN-PERSON AT ROCKWALL CITY HALL; HOWEVER, AS AN ALTERNATIVE TO ATTENDING THE MEETINGS APPLICANTS MAY JOIN REMOTELY VIA ZOOM(AUDIO PARTICIPATION ONLY). ALL MEETINGS WILL BE HELD IN THE CITY'S COUNCIL CHAMBERS AND BEGIN AT 6:00 P.M. PLEASE CONTACT STAFF SHOULD YOU HAVE ANY QUESTIONS

Rockwall County	David Gonzales	5/26/2020 6/5/2020	5/26/2020	COMMENTS	See comments
-----------------	----------------	--------------------	-----------	----------	--------------

Type of Review / Notes	Contact	Sent	Due	Received	Elapsed Status	Remarks
(5/26/2020 1:45 PN	Л DG)					
Per Ron Merritt via	email dated05.26.20	20:				
Prelimanary plat>	Lots 2and 3 do appea	r to not meet th	e 1 ½ acre ne	t rule because	of easements	
The access easeme concrete street	ent is only 20 Ft. I was					That means that this should be at least a 26 ft
	David Gonzales			long to family		That means that this should be at least a 26 ft Revision 1 comments



STATE OF TEXAS: COUNTY OF ROCKWALL:

PROPERTY DESCRIPTION

WHEREAS DANIEL HERNANDEZ, Being the owner of a tract of land in the County of Rockwall, State of Texas, said tract being described as follows:

ALL THAT CERTAIN LOT, TRACT OR PARCEL OF LAND SITUATED IN THE J. MERRIMAN SURVEY, ABSTRACT NO. 155, ROCKWALL COUNTY, TEXAS, BEING KNOWN AS THAT TRACT DESCRIBED IN DEED TO DANIEL, ELVIRA AND ANGEL HERNANDEZ RECORDED IN DOCUMENT NO. 2015-0000003462, OFFICIAL PUBLIC RECORDS, ROCKWALL COUNTY, TEXAS, AND BEING DESCRIBED BY MEETS AND BOUNDS AS FOLLOWS:

BEGINNING AT A 60 D NAIL FOUND FOR CORNER NEAR THE CENTER OF BLACKLAND ROAD, SAID POINT BEING THE RECOGNIZED SOUTHWEST CORNER OF SAID HERNANDEZ TRACT AND THE RECOGNIZED NORTHWEST CORNER OF LOT 1 OF SH 276 ADDITION, AN ADDITION TO ROCKWALL COUNTY, RECORDED IN CABINET I, SLIDE 193, P.R.R.C.T., FROM WHICH A 1/2 INCH IRON ROD FOUND WITH YELLOW CAP STAMPED BG&A RPLS 5569 FOR WITNESS BEARS SOUTH 89 DEGREES 56 MINUTES 30 SECONDS EAST - 30.00 FEET:

THENCE NORTH 00 DEGREES 14 MINUTES 14 SECONDS WEST, WITHIN SAID BLACKLAND ROAD AND ALONG SAID WEST LINE OF HERNANDEZ TRACT, A DISTANCE OF 339.03 FEET TO A 60D NAIL FOUND FOR CORNER, SAID POINT BEING THE RECOGNIZED NORTHWEST CORNER OF SAID HERNANDEZ TRACT AND THE APPARENT SOUTHWEST CORNER OF A TRACT OF LAND DESCRIBED IN DEED TO JOSE D. AND MARIA GONZALES, RECORDED IN DOCUMENT NO. 2015–0000001453, OFFICIAL PUBLIC RECORDS, ROCKWALL COUNTY, TEXAS;

THENCE SOUTH 89 DEGREES 56 MINUTES 30 SECONDS EAST, ALONG THE RECOGNIZED NORTH LINE OF SAID HERNANDEZ TRACT PASSING A 1/2 INCH IRON ROD FOUND FOR WITNESS AT 30.00 FEET AND CONTINUING FOR A TOTAL DISTANCE OF 1284.60 FEET TO A 1/2 INCH IRON ROD FOUND FOR CORNER IN THE APPARENT WEST LINE OF A TRACT OF LAND DESCRIBED IN DEED TO DAVID CRAWFORD, RECORDED IN VOLUME 4345, PAGE 220, OFFICIAL PUBLIC RECORDS, ROCKWALL COUNTY, TEXAS, SAID POINT BEING THE RECOGNIZED NORTHEAST CORNER OF SAID HERNANDEZ TRACT AND THE APPARENT SOUTHEAST CORNER OF SAID GONZALES TRACT;

THENCE SOUTH 00 DEGREES 19 MINUTES 30 SECONDS EAST, ALONG THE APPARENT WEST LINE OF SAID CRAWFORD TRACT AND THE RECOGNIZED EAST LINE OF SAID HERNANDEZ TRACT, A DISTANCE OF 339.03 FEET TO A 1/2 INCH IRON ROD FOUND WITH YELLOW CAP STAMPED BG&A RPLS 5569 FOR CORNER, SAID POINT BEING THE RECOGNIZED SOUTHEAST CORNER OF SAID HERNANDEZ AND THE RECOGNIZED NORTHEAST CORNER OF LOT 2 OF SAID SH 276 ADDITION;

THENCE NORTH 89 DEGREES 56 MINUTES 30 SECONDS WEST. A DISTANCE OF 1285.12 FEET TO THE PLACE OF BEGINNING AND CONTAINING 435,600.00 SQUARE FEET OR 10.000 ACRES OF LAND.

NOW, THEREFORE, KNOW ALL MEN BY THESE PRESENTS:

STATE OF TEXAS COUNTY OF ROCKWALL

I DANIEL HERNANDEZ, the undersigned owner(s) of the land shown on this plat, and designated herein as the HERNANDEZ ADDITION, an addition to the County of Rockwall, Texas, and whose name is subscribed hereto, hereby dedicate to the use of the public forever all streets, alleys, parks, watercourses, drains, easements and public places thereon shown on the purpose and consideration therein expressed. I MIL/WAY INVESTORS, LLC. further certify that all other parties who have a mortgage or lien interest in the HERNANDEZ ADDITION, subdivision have been notified and signed this plat. I DANIEL HERNANDEZ understand and do hereby reserve the easement strips shown on this plat for the purposes stated and for the mutual use and accommodation of all utilities desiring to use or using same. I DANIEL HERNANDEZ also understand the following;

1. No buildings shall be constructed or placed upon, over, or across the utility easements as described herein.

2. Any public utility shall have the right to remove and keep removed all or part of any buildings, fences, trees, shrubs, or other growths or improvements which in any way endanger or interfere with construction, maintenance or efficiency of their respective system on any of these easement strips; and any public utility shall at all times have the right of ingress or egress to, from and upon the said easement strips for purpose of construction, reconstruction, inspecting, patrolling, maintaining, and either adding to or removing all or part of their respective system without the necessity of, at any time, procuring the permission of anyone.

3. The County of Rockwall will not be responsible for any claims of any nature resulting from or occasioned by the establishment of grade of streets in the subdivision

4. The developer and subdivision engineer shall bear total responsibility for storm drain improvements.

5. The developer shall be responsible for the necessary facilities to provide drainage patterns and drainage controls such that properties within the drainage area are not adversely affected by storm drainage from the development.

6. No house dwelling unit, or other structure shall be constructed on any lot in this addition by the owner or any other person until the developer and/or owner has complied with all requirements of the Subdivision Regulations of the County of Rockwall regarding improvements with respect to the entire block on the street or streets on which property abuts, including the actual installation of streets with the required base and paving, curb and gutter, water and sewer, drainage structures, storm structures, storm sewers, and alleys, all according to the specifications of the County of Rockwall; or

Until an escrow deposit, sufficient to pay for the cost of such improvements, as determined by the county's engineer and/or county administrator, computed on a private commercial rate basis, has been made with the county secretary, accompanied by an agreement signed by the developer and/or owner, authorizing the county to make such improvements at prevailing private commercial rates, or have the same made by a contractor and pay for the same out of the escrow deposit, should the developer and/or owner fail or refuse to install the required improvements within the time stated in such written agreement, but in no case shall the county be obligated to make such improvements itself. Such deposit may be used by the owner and/or developer as progress payments as the work progresses in making such improvements by making certified requisitions to the county secretary, supported by evidence of work done; or

Until the developer and/or owner files a corporate surety bond with the county secretary in a sum equal to the cost of such improvements for the designated area, guaranteeing the installation thereof within the time stated in the bond, which time shall be fixed by the council of the County of Rockwall.

I MIL/WAY INVESTORS, LLC. further acknowledge that the dedications and/or exaction's made herein are proportional to the impact of the Subdivision upon the public services required in order that the development will comport with the present and future growth needs of the County; I MIL/WAY INVESTORS, LLC., my (our) successors and assigns hereby waive any claim, damage, or cause of action that I MIL/WAY INVESTORS, LLC. may have as a result of the dedication of exactions made herein.

Owner: DANIEL HERNANDEZ

By: DANIEL HERNANDEZ

NOTARY PUBLIC

DANIEL HERNANDEZ Before me, the undersigned authority, on this day personally appeared ____ ___, known to me to be the person whose name is subscribed to the foregoing instrument, and acknowledged to me that he executed the same for the purpose and consideration therein stated.

Given upon my hand and seal of office this _____day of_.

Notary Public in and for the State of Texas:

My Commission Expires:

PRELIMINARY PLAT HERNANDEZ ADDITION LOTS 1 THRU 5 , BLOCK A BEING AN 10.000 ACRE TRACT OF LAND J. MERRIMAN SURVEY, ABSTRACT NO. 155 ROCKWALL COUNTY, TEXAS CASE NO. P2020-021

._, known to me to be the

2017

' 89°56'30" E 234

LOT 5 BLOCK A

1.500 ACRES

1 89°56'30" W 234.17'

LOT 2

65,340.00 SQ.FT.

Ŋ

0

30"

E

Cu

Ś

ω

DA DA

71D CR4 4345,

PC.

0°19

My Commission Expires:

1501111-2 CAD. TECH. P.OWEN JOB NO.

STATE OF TEXAS COUNTY OF ROCKWALL



CITY OF ROCKWALL

PLANNING AND ZONING COMMISSION CASE MEMO

PLANNING AND ZONING DEPARTMENT 385 S. GOLIAD STREET • ROCKWALL, TX 75087 PHONE: (972) 771-7745 • EMAIL: PLANNING@ROCKWALL.COM

TO:	Planning and Zoning Commission
DATE:	June 9, 2020
APPLICANT:	Clay Cristy; ClayMoore Engineering
CASE NUMBER:	SP2020-005.; Site Plan for a Daycare Center within the Stone Creek Retail Addition

SUMMARY

Discuss and consider a request by Clay Cristy of ClayMoore Engineering on behalf of Grey Stogner of Metroplex Acquisition Fund, LP for the approval of a <u>Site Plan</u> for a *daycare center* on an eight (8) acre tract of land being identified as a portion of Lot 8, Block A, Stone Creek Retail Addition, City of Rockwall, Rockwall County, Texas, zoned Planned Development District 70 (PD-70) for General Retail (GR) District land uses, situated within the Scenic Overlay (SOV) District, generally located north of the intersection of Stone Creek Drive and Miramar Drive, and take any action necessary.

BACKGROUND

The subject property was annexed into the City of Rockwall on May 19, 1986 by *Ordinance No. 86-37.* On April 5, 2005, the City's historic zoning maps indicate the subject property was zoned Agricultural (AG) District. On April 2, 2007, the City Council approved a zoning change for the subject property changing the zoning designation from an Agricultural (AG) District to Planned Development District 70 (PD-70) [*Ordinance No. 07-13*] for General Retail (GR) District land uses. On January 5, 2009, the City Council approved a PD Development Plan for subject property and the surrounding area designated for General Retail (GR) District land uses at the corner of FM-552 and N. Goliad Street [*SH-205*]. The PD Development Plan contained a concept plan that showed generally showed how the area around the subject property would be developed in the future.

<u>PURPOSE</u>

On May 15, 2020, the applicant -- *Clay Cristy of ClayMoore Engineering* -- submitted an application requesting the approval of a site plan for the purpose of constructing a ~12,400 SF daycare center.

ADJACENT LAND USES AND ACCESS

The subject property is located at the southeast corner of Ridge Road [*FM-740*] and Horizon Road, and is addressed as 2901 Ridge Road. The land uses adjacent to the subject property are as follows:

- <u>North</u>: Directly north of the *subject property* is Tom Thumb followed by FM-552, which is identified as TxDOT4D (*i.e. TXDOT, four [4] lane, divided roadway*) on the City's Master Thoroughfare Plan. Beyond this is the corporate boundaries for the City of Rockwall.
- South: Directly south of the subject property is a continuation of Planned Development District 70 (PD-70), followed by E. Quail Run Road, which is identified as a M4D (*i.e. major collector, four [4] lane, divided roadway*) on the City's Master Thoroughfare Plan. Beyond this is Planned Development District 5 (PD-5), which is zoned for Single Family 7 (SF-7) District land uses and consists of ~539.00-acres.
- <u>East</u>: Directly east of the *subject property* is Stone Creek Drive, which is identified as a *Minor Collector* on the City's Master Thoroughfare Plan. Beyond this is a Rockwall Independent School District (RISD) elementary school that is situated on a 12.003-acre tract of land, is currently under construction, and is zoned Planned Development District 70 (PD-70). Adjacent to the elementary school is J. W. Williams Middle School, which is situated on a

25.569-acre tract of land and is zoned Single-Family 16 (SF-16) District. Continuing along the eastern boundary of PD-70 are several parcels of land zoned Agricultural (AG) District, and Planned Development District 79 (PD-79) for Single-Family 10 (SF-10) District land uses. Beyond this is John King Boulevard, which is identified as a M4D (*i.e. major collector, four [4] lane, divided roadway*) on the City's Master Thoroughfare Plan.

<u>West</u>: Directly west of the *subject property* is N. Goliad Street, which is identified as a M4D (*i.e. major collector, four [4] lane, divided roadway*) on the City's Master Thoroughfare Plan. Beyond this are several properties that are zoned Single-Family 16 (SF-16) District, Planned Development District 37 (PD-37), Agricultural (AG) District, Single-Family Estate (SFE-1.5) District, and Planned Development District 3 (PD-3). These areas include a mix of land uses, but are primarily residential.

DENSITY AND DIMENSIONAL REQUIREMENTS

The subject property is located within Planned Development District 70 (PD-70), which has an underlying zoning of General Retail (GR) District and Single-Family 10 (SF-10) District land uses. According to Section 01, *Land Use Schedule*, of Article 04 *Permissible Uses*, of the Unified Development Code (UDC), the proposed use (*i.e. daycare center*) is allowed *by-right* in a General Retail (GR) District. With the exception of the variances being requested the submitted site plan, landscape plan, photometric plan, and building elevations generally conform to the technical requirements contained within the UDC for a property located within Planned Development District 70 (PD-70). The proposed *daycare center* will be constructed utilizing natural stone, Hardie-Plank lap siding, and will incorporate a pitched roof design using asphalt shingles and standing seam metal canopies as accents. A summary of the density and dimensional requirements for the subject property are as follows:

Ordinance Provisions	Zoning District Standards	Conformance to the Standards
Minimum Lot Area	6,000 SF	88,560 SF; In Compliance
Minimum Lot frontage	60 Feet	x>100-Feet; In Compliance
Minimum Lot Depth	100 Feet	x>300-Feet; In Compliance
Minimum Front Yard Setback	15 Feet	x>15-Feet; In Compliance
Minimum Rear Yard Setback	10 Feet	x>10-Feet; In Compliance
Minimum Side Yard Setback	10 Feet	x>100-Feet; In Compliance
Maximum Building Height	<i>36 Feet</i>	~20-Feet; In Compliance
Max Building/Lot Coverage	40%	~14%; In Compliance
Minimum Masonry Requirement	90%	x>90%; In Compliance
Minimum Number of Parking Spaces	42	54 Provided; In Compliance
Minimum Stone Requirement	20% Each Facade	x>20%; In Compliance
Minimum Landscaping Percentage	20%	~47.5%; In Compliance
Maximum Impervious Coverage	85-90%	~14%; In Compliance

TREESCAPE PLAN

There are no existing trees located on the subject property; therefore no treescape plan is required.

CONFORMANCE WITH THE CITY'S CODES

Subsection 04.04, *General Retail (GR) District*, of Article 05, *District Development Standards*, of the Unified Development Code (UDC), states that the General Retail (GR) District is a district intended to provide limited retail and service uses for nearby residential neighborhoods and is not intended to be a major commercial/retail district. General Retail (GR) Districts should try to avoid intensive commercial land uses that carry large volumes of retail traffic and should be adequately buffered from residential land uses. General Retail (GR) Districts are generally situated in close proximity to an arterial roadway or major collector that is capable of carrying the traffic generated by the land uses in the district. Since the General Retail (GR) Districts is located close to residential areas, the development standards are more stringent and similar to the Residential-Office (RO) and Neighborhood Services (NS) Districts. In this case, the applicant's proposal is adjacent to Stone Creek Drive, which is identified as a *Minor Collector* roadway on the City's Master Thoroughfare Plan and serves the Stone Creek Subdivision. The *daycare center* land use is not typically considered an intensive non-residential land use, nor is it a high-volume water/wastewater user. With regard to the land use, a daycare center is permitted *by-right* in a General Retail (GR) District.

VARIANCES/EXCEPTIONS REQUESTED BY THE APPLICANT

Based on the information submitted by the applicant, staff has identified the following exceptions and variances to the requirements of Subsection 04.01, *General Commercial District Standards* and Subsection 06.02, *General Overlay District Standards*, of Article 05, *District Development Standards*, of the Unified Development Code (UDC):

(1) <u>Building Articulation</u>.

<u>Primary Building Facades</u>. According to Subsection 04.01(C)(1), *General Commercial District Standards*, of Article 05, *District Development Standards*, of the UDC, primary facades require projections associated with entryways, architectural elements and wall lengths. Specifically, primary architectural/entryway elements are required to extend a minimum of 25% above the top of the wall and a minimum of 25% from the walls surface. In addition, no wall should exceed a length of three (3) time the walls height without an architectural/entryway element. In this case, the proposed building incorporates vertical projections on all facades; however, the building design does not meet the horizontal projection standards for primary façades (*i.e. west facing elevation*).

(2) <u>General Overlay District Standards.</u>

<u>Materials and Masonry Composition</u>. Subsection 06.02, General Overlay District Standards, of Section 06, Overlay Districts, of the Unified Development Code (UDC) states that "each exterior wall of a building's façade shall consist of a minimum of 90% Primary Materials...(t)he use of cementitious materials (*e.g. stucco, cementitious lap siding, or similar cementitious material*), shall be limited to 50% of the building's exterior façade." In this case, the proposed building utilizes Hardie-Plank lap siding (*i.e. cementitious material*) that exceeds 50% of the primary material requirements. Specifically, the applicant is proposing 63% on the north façade, 64% on the south façade, and 59% on the east façade. Staff should note, the west building façade utilizes 42% cementitious siding. Since this exceeds the maximum requirement of 50% for the north, south, and east facades, approval of a variance is required.

According to Section 09, *Exceptions and Variances*, of Article 11, *Development Applications and Review Procedures*, of the Unified Development Code (UDC), unless otherwise specified by the UDC "(a)n applicant may request the Planning and Zoning Commission grant an exception to the provisions contained in the Unified Development Code (UDC)" or "a variance to any provision contained in *Subsection 06.02, General Overlay District Standards*, where unique or extraordinary conditions exist or where strict adherence to the technical requirements of this section would create an undue hardship." In cases where variances or exceptions are being requested, the applicant shall provide compensatory measures that directly offset the requested exception or variance. In this case, the applicant has provided a letter explaining the exceptions and variances being requested and the proposed compensatory measures for the requested exceptions and variances.

Staff should also note that compensatory measures include the increasing of minimum standards (*i.e. landscape buffers, landscaping, articulation, building materials, etc.*) that could provide necessary off-sets to the exceptions and variances being requested. In this case, the applicant has indicated an increase in the amount of stone at the primary entrance, the addition of decorative shutters, added gables to provide relief of the elevation, and the addition of a cupola with a weather vane. It should be noted that the Planning and Zoning Commission is tasked with determining if the compensatory measures properly off-set or mitigate the requested variances. This is a discretionary decision for the Planning and Zoning Commission that requires approval by a super majority vote (*i.e. a three-fourths vote of those members present*), with a minimum of four (4) votes in the affirmative required for approval. In the event that the exception is denied, the applicant has the ability to appeal the Planning and Zoning Commission to the City Council by filing a written request with the Planning and Zoning Department.

CONFORMANCE WITH OURHOMETOWN VISION 2040 COMPREHENSIVE PLAN

The Future Land Use Plan adopted with the OURHometown Vision 2040 Comprehensive Plan indicates that the subject property is located within the <u>Northwest Residential District</u> which is "...characterized by the two (2) large master planned communities that make up the majority of the acreage in this district. These developments are the Caruth Lakes and Stone Creek Subdivisions. The remainder of this district is expected to develop with similar medium density residential housing product." The district strategies of the Comprehensive Plan expects a continuation of master planned suburban neighborhoods in the future and has no areas that are thought to be transitioning. Additionally, commercial development

within this district is intended to support the existing residential subdivisions and should be compatible in scale with the adjacent residential structures. These areas should provide pedestrian access between the Neighborhood/Convenience Centers and the Suburban Residential developments. In this case, with the daycare center adjacent to Stone Creek Drive and visible to the residential neighborhood, the applicant is applying a residentially scaled exterior appearance for compatibility. Additionally, the daycare center is easily accessible via pedestrian walkways connecting the commercial areas to the neighborhood. The location of the proposed daycare center is considered to be highly visible within the district.

In addition, Goal 3, *Visual Impacts,* of Chapter 09, *Non-Residential,* the Comprehensive Plan states "(a)ll non-residential buildings should be designed so that negative visual impacts of the development are minimized". *Policy 4* of this section also indicates that "...(I)ong, blank wall facades on all nonresidential buildings should be subdivided with vertical breaks -- or 'articulated' in architectural terms --, and architectural elements should be incorporated to reflect a scale and rhythm that is more traditional of a small-town." In this case, the applicant is proposing verticality by incorporating gabled roof elements that provide horizontal relief, and is more reflective of a residentially scaled building and may meet the intent of *Policy 4*; however, this does not meet the intent of the horizontal articulation standards of the UDC for the primary entry way (*i.e. west facade*).

ARCHITECTURAL REVIEW BOARD (ARB):

On May 26, 2020, the Architectural Review Board (ARB) reviewed the proposed site plan and building elevations for the proposed daycare center. Upon review, the ARB indicated that based on the adjacent neighborhood -- and the location of this site -- they did not have issues with the use of the materials (*i.e. stone, Hardie-Plank lap siding, asphalt shingled roof, etc.*) or the articulation of the front and rear facades (*i.e. east and west facing facades*) since the applicant is using gabled roof elements that provide relief horizontally to the structure; however the ARB did recommended the applicant use a natural stone in order to better blend aesthetically with the surrounding non-residential development (*i.e. Stone Creek Retai*).


The applicant has revised the building elevations by increasing the horizontal articulation of the east facing façade (*i.e. rear façade*) and incorporating a natural stone (*i.e. leuder's limestone*) wainscot around the building. The Architectural Review Board (ARB) will review the applicant's revised building elevations at the <u>June 9, 2020</u> meeting, and provide a recommendation to the Planning and Zoning Commission at the meeting.

CONDITIONS OF APPROVAL

If the Planning and Zoning Commission chooses to approve the applicant's site plan for a daycare center, then staff would propose the following conditions of approval:

- (1) All staff comments provided by the Planning, Engineering and Fire Department must be addressed prior to the submittal of a building permit; and,
- (2) Any construction resulting from the approval of this site plan shall conform to the requirements set forth by the Unified Development Code (UDC), the International Building Code (IBC), the Rockwall Municipal Code of Ordinances, city adopted engineering and fire codes and with all other applicable regulatory requirements administered and/or enforced by the state and federal government.

	DEVELOPMENT APPLICA City of Rockwall Planning and Zoning Departmen 385 S. Goliad Street Rockwall, Texas 75087	it	PLAI <u>NO7</u> CITY SIGN DIRE CITY	F USE ONLY NING & ZONING CASE NO. THE APPLICATION IS NOT CONSI UNTIL THE PLANNING DIRECTOR A ED BELOW. CTOR OF PLANNING: ENGINEER:		
Please check the a	ppropriate box below to indicate the type of deve	lopment req	uest [SELECT ONLY ONE BOX]:		
 [] Preliminary P [] Final Plat (\$30) [] Replat (\$300). [] Amending or [] Plat Reinstate Site Plan Applica [✓] Site Plan (\$25) 	\$100.00 + \$15.00 Acre) ¹ lat (\$200.00 + \$15.00 Acre) ¹ 00.00 + \$20.00 Acre) ¹ 00 + \$20.00 Acre) ¹ Minor Plat (\$150.00) ement Request (\$100.00)	[] Zon [] Spe [] PD Other 4 [] Tre [] Var Notes: 1: In dete	ing Ch cific U Develo A pplico e Rem iance l erminin	ation Fees: ange (\$200.00 + \$15.00 Acre) ¹ e Permit (\$200.00 + \$15.00 Ac poment Plans (\$200.00 + \$15.00 tion Fees: aval (\$75.00) equest (\$100.00) the fee, please use the exact acrea For requests on less than one acre	cre) ¹ D Acre) ¹ ge when multi	
PROPERTY INFO	ORMATION [PLEASE PRINT]					
Address						
Subdivision	Stone Creek Retail Addition			Lot 8	Block	A
General Location	North East Corner of N. Goliad St ar	nd Bordea	aux [)r.		
	LAN AND PLATTING INFORMATION [PLEAS	C DRINT				
Current Zoning			t i lse	Undeveloped		
				WITH THE	Office /D	
Proposed Zoning		Contraction of the local	a Use	Mixed-Retail/Rest//		aycare
Acreage	8.00 Lots [Current]	1.000		Lots [Proposed]	2	
The second se	<u>D PLATS:</u> By checking this box you acknowledge that due to ure to address any of staff's comments by the date provided a	Second Second Second	A Committee and		5	l to its approva
	CANT/AGENT INFORMATION [PLEASE PRINT/C					D1
	Metroplex Acquisition Fund, LP			ClayMoore Engineer		
	Grey Stogner			Clay Cristy		
	1717 Woodstead Ct.			1903 Central Dr.		
	Ste. 207			Ste. 406		
City, State & Zip	The Woodlands, TX 77380	City, State	& Zip	Bedford, Texas 7602	1	
	214.343.4477			817.281.0572		
	gstogner@crestviewcompanies.com			Clay@claymooreeng	.com	
"I hereby certify that I c cover the cost of this ap that the City of Rockwa permitted to reproduce information."	CATION [REQUIRED] gned authority, on this day personally appeared $GRefs$ ue and certified the following: and the owner for the purpose of this application; all information pplication, has been paid to the City of Rockwall on this the all (i.e. "City") is authorized and permitted to provide information any copyrighted information submitted in conjunction with the and seal of office on this the RO^{+k} day of $Februace$ Owner's Signature	on submitted h day of ation contained his application,	erein is d withi if such	true and correct; and the applicati , 20 By si this application to the public. The production is associated or in re Notary F	on fee of \$ gning this app he City is also	, to plication, I agree authorized and equest for publi EB
	Owner's Signature			Stepende total and the second		State of the second state
Notary Public in	and for the State of Texas Theila yr	eor		My Commission Expire	25 9-15	5-2020

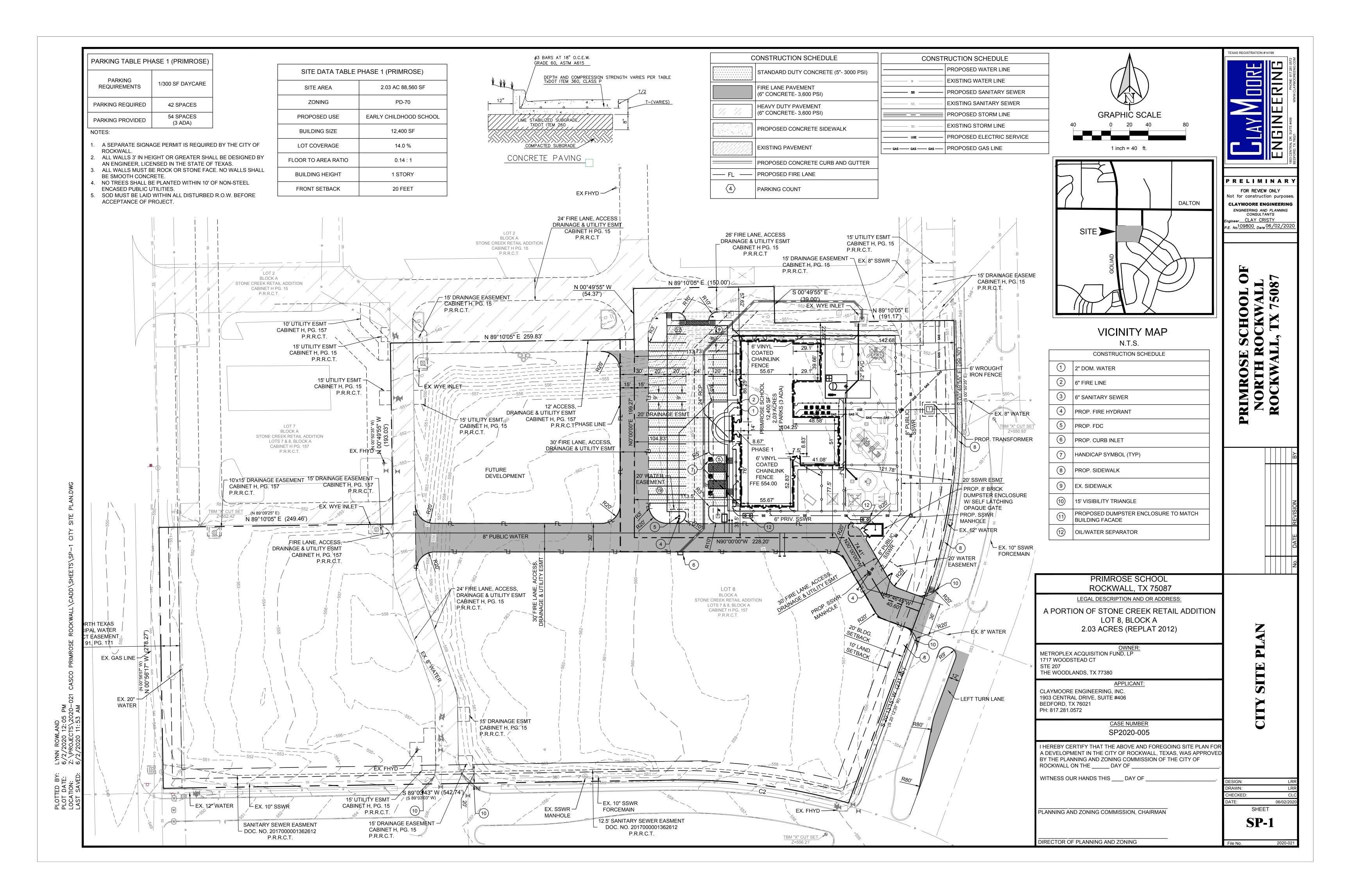





City of Rockwall Planning & Zoning Department 385 S. Goliad Street

Planning & Zoning Departm 385 S. Goliad Street Rockwall, Texas 75032 (P): (972) 771-7745 (W): www.rockwall.com The City of Rockwall GIS maps are continually under development and therefore subject to change without notice. While we endeavor to provide timely and accurate information, we make no guarantees. The City of Rockwall makes no warranty, express or implied, including warranties of merchantability and fitness for a particular purpose. Use of the information is the sole responsibility of the user.









8

24-C—

______ 18-В

4-B

16-B

____20-C

L_{11-D}

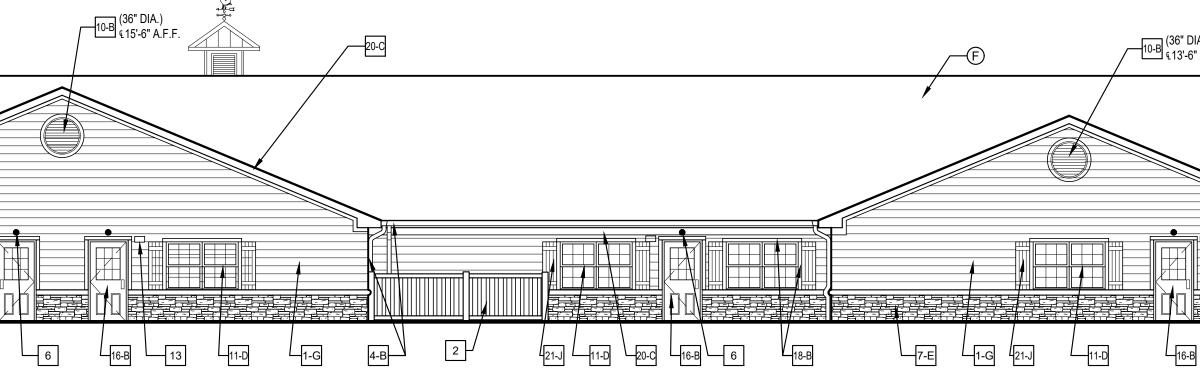
TRUSS BEARING EL: 8'-1"

T.O. SLAB EL: 0'-0"

KEYED NOTES:

- TREX FENCE SCREEN FOR HVAC UNITS, COLOR SADDLE, SEE A7.3 CUPOLA WITH WEATHER VANE, SEE SPECIFICATIONS SECTION OF DRAWI PAINT CUPOLA WALLS AND LOUVERS PER EXTERIOR FINISH SCHEDULE. EXTRUDED ALUMINUM 5" WIDE GUTTERS WITH SPIKE AND FERRULE AT 36 OGEE PROFILE. CONNECT 4" DIA. DOWNSPOUTS TO UNDER GROUND STO WALL MOUNTED EMERGENCY LIGHT FIXTURE. SEE ELECTRICAL DRAWIN STONE: SEE EXTERIOR COLOR SCHEDULE FOR MANUFACTURER. 24" OR 36" DIAMETER VENT LOUVERS. PROVIDE PAINTABLE UNIT AND PAINT PER SCHEDULE. SIZE AND HEIGHT AS SHOWN ON ELEVATIONS. SEE 6/A6.2. VINYL SINGLE HUNG WINDOWS WITH CLEAR GLASS (SEE WINDOW ELEVATIONS FIXED WINDOW WITH CLEAR GLASS. (SEE WINDOW ELEVATIONS SHEET A2.1) WALL MOUNTED LIGHT FIXTURE, TYP. AT EACH EXTERIOR DOOR. SEE LIGHT FIXTURE SCHEDULE. MOUNT 82 1/2" A.F.G. TO CENTER OF FIXTURE BEIGE ALUMINUM PLAQUE w/ 6" REFLECTIVE BLACK VINYL NUMBERS. PROVIDED

ELEVATION	TOTAL ELEVATION (SF)	TOTAL WINDOWS/ DOORS (SF)	TOTAL MATERIALS EXCLUDING WINDOWS/ DOORS (SF)	STONE (SF)	STONE (%)	SIDING (SF)	SIDING (%)
NORTH	1,231	161	1,070	295	28	675	63
SOUTH	1,231	219	1,012	278	27	652	64
WEST	1,801	326	1,475	653	44	614	42
EAST	1,853	283	1,570	426	27	930	59



EXTERIOR CO	LOR SCHEDULE
(A) TRASH ENCLOSURE	#BM HC 112 TATE OLIVE

	GATES (POST & HINGES)	(INDUSTRIAL ENAMEL, EXTERIOR APPLICATION)
VINGS. DARK	B EXTERIOR WD. TRIM, EXTERIOR DOORS, FRAMES, LOUVERS, CUPOLA WALLS, GUTTERS AND AND DOWNSPOUTS, SOFFITS, BRACKETS.	JAMES HARDIE - "MONTEREY TAUPE"
36" O.C. ORM	C EXTERIOR FASCIA, FRIEZE	JAMES HARDIE - "MONTEREY TAUPE"
		COLOR - "ALMOND"
	E STONE:	LEUDER'S LIMESTONE ROUGHBACK - "BUFF"
/INGS.	NOTE: CAULK COLOR @ CONTROL JOINTS SHALL BE CLOSEST MATCH TO STONE COLOR.	TYPE: RANDOM LENGTH (4" TO 24") COURSE HEIGHT: 8", 10", 12", & 16"

GROUT: LIGHT BUFF COLORED MORTAR MFR: MEZGER ENTERPRISES, LTD (OR APPROVED EQUAL) MANUFACTURER: GAF OR (CERTAINTEED) (F) FIBERGLASS ASPHALT SHINGLES: STYLE: TIMBERLINE HD OR (LANDMARK) NOTE: ALL ROOF MOUNTED EQUIPMENT COLOR: WEATHERED WOOD SHALL BE PAINTED TO MATCH ROOF COLOR LIFETIME WARRANTY G HARDIE PLANK LAP SIDING: COBBLESTONE JH40-10 (H) STANDING SEAM ROOF: AEP-SPAN SNAPSEAM - 12"

(J) VINYL SHUTTERS

COLOR: DARK BRONZE

architecturaldepot.com - 14"

PREFINISHED #028 FOREST GREEN

JOINED SHUTTERS W/INSTALL SCREWS WIDE STANDARD SIZE FOUR BOARD

SCHOOI PRIMROSE \times

Ш

>

 ∞

RIV

Δ_Π,

AUX CREI I ROC

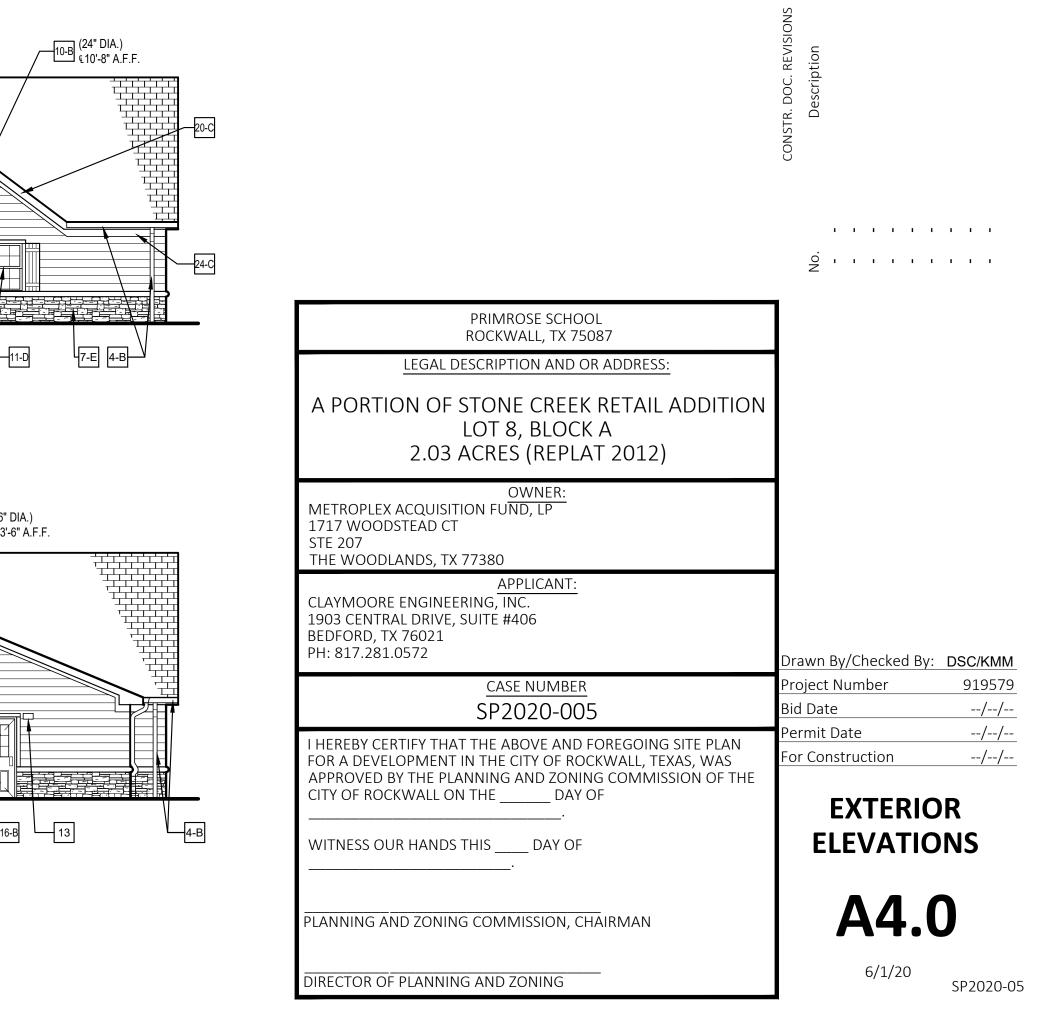
ШШΤ

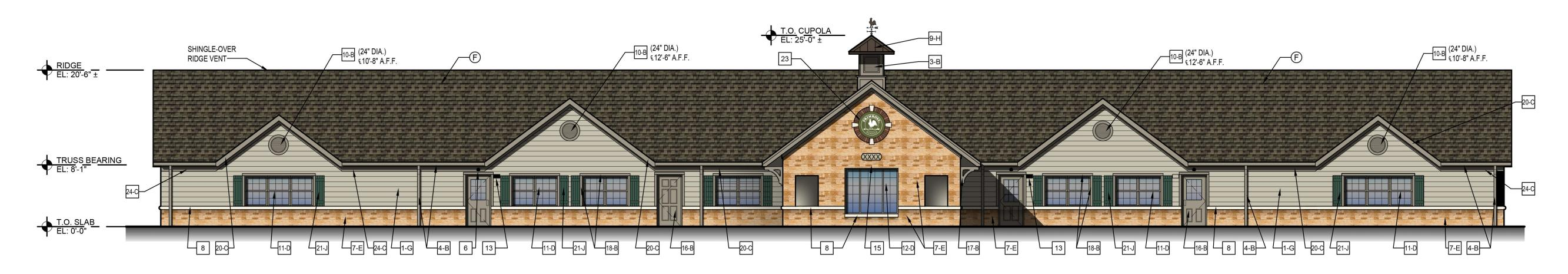
BORDI STONI NORTI

PRIMROSE SCHOOL FRANCHISING COMPANY 3200 WINDY HILL ROAD, SUITE 1200 E ATLANTA, GEORGIA 30339-5640

THESE DRAWINGS AND THE DESIGN REPRESENTED HEREBY ARE THE EXCLUSIVE PROPERTY OF PRIMROSE SCHOOL FRANCHISING CO. REPRODUCTION OR ANY USE OF THESE DRAWINGS OTHER THAN FOR THE PROJECT INTENDED WITHOUT THE EXPRESS WRITTEN CONSENT OF PRIMROSE SCHOOL FRANCHISING CO. IS PROHIBITED. ANY UNAUTHORIZED USE WILL BE SUBJECT TO LEGAL ACTION.

.





WEST ELEVATION

KEYED NOTES:

		sector page interesting of the local lines.
1	HARDIE PLANK LAP SIDING.	
2	TREX FENCE SCREEN FOR HVAC UNITS, COLOR SADDLE, SEE A7.3	
3	CUPOLA WITH WEATHER VANE, SEE SPECIFICATIONS SECTION OF DRAWINGS. PAINT CUPOLA WALLS AND LOUVERS PER EXTERIOR FINISH SCHEDULE. DARK BRONZE STANDING SEAM ROOF. (EPOXY ROOSTER)	
4	EXTRUDED ALUMINUM 5" WIDE GUTTERS WITH SPIKE AND FERRULE AT 36" O.C. OGEE PROFILE. CONNECT 4" DIA. DOWNSPOUTS TO UNDER GROUND STORM SYSTEM.	
5	NOT USED	
6	WALL MOUNTED EMERGENCY LIGHT FIXTURE. SEE ELECTRICAL DRAWINGS.	
7	STONE: SEE EXTERIOR COLOR SCHEDULE FOR MANUFACTURER.	
8	PRECAST BULLNOSE SILL - NATURAL WHITE COLOR	
9	STANDING SEAM ROOF.	HARD
10	24" OR 36" DIAMETER VENT LOUVERS. PROVIDE PAINTABLE UNIT AND PAINT PER SCHEDULE. SIZE AND HEIGHT AS SHOWN ON ELEVATIONS. SEE 6/A6.2.	
11	VINYL SINGLE HUNG WINDOWS WITH CLEAR GLASS (SEE WINDOW ELEVATIONS SHEET A2.1)	
12	FIXED WINDOW WITH CLEAR GLASS. (SEE WINDOW ELEVATIONS SHEET A2.1)	
13	WALL MOUNTED LIGHT FIXTURE, TYP. AT EACH EXTERIOR DOOR. SEE LIGHT FIXTURE SCHEDULE. MOUNT 82 1/2" A.F.G. TO CENTER OF FIXTURE	
14	NOT USED	
15	BEIGE ALUMINUM PLAQUE w/ 6" REFLECTIVE BLACK VINYL NUMBERS. PROVIDED BY 1 HOUR SIGN.	
16	H.M. INSUL. EXTERIOR DOOR AND FRAME - SEE DOOR SCHEDULE	MONT
17	"FYPON" PVC BRACKET, MODEL NO. BKT31X30X5. PAINTED.	
18	1X4 TRIM BOARD, PAINT	
19	NOT USED	
20	1X8 TRIM BOARD, PAINT	
21	VINYL SHUTTERS	
22	NOT USED	
23	42" ROUND LED LIGHTED SIGN (INTERNALLY LIT)	STANE
24	PREFINISHED TRIM AND FRIEZE BOARDS	



HARDIE PLANK LAP SIDING

MONTEREY TAUPE





PROPOSED BUILDING FOR: PRIMROSE SCHOOL FRANCHISING COMPANY 3200 WINDY HILL ROAD, SUITE 1200E ATLANTA, GEORGIA 30339-5640





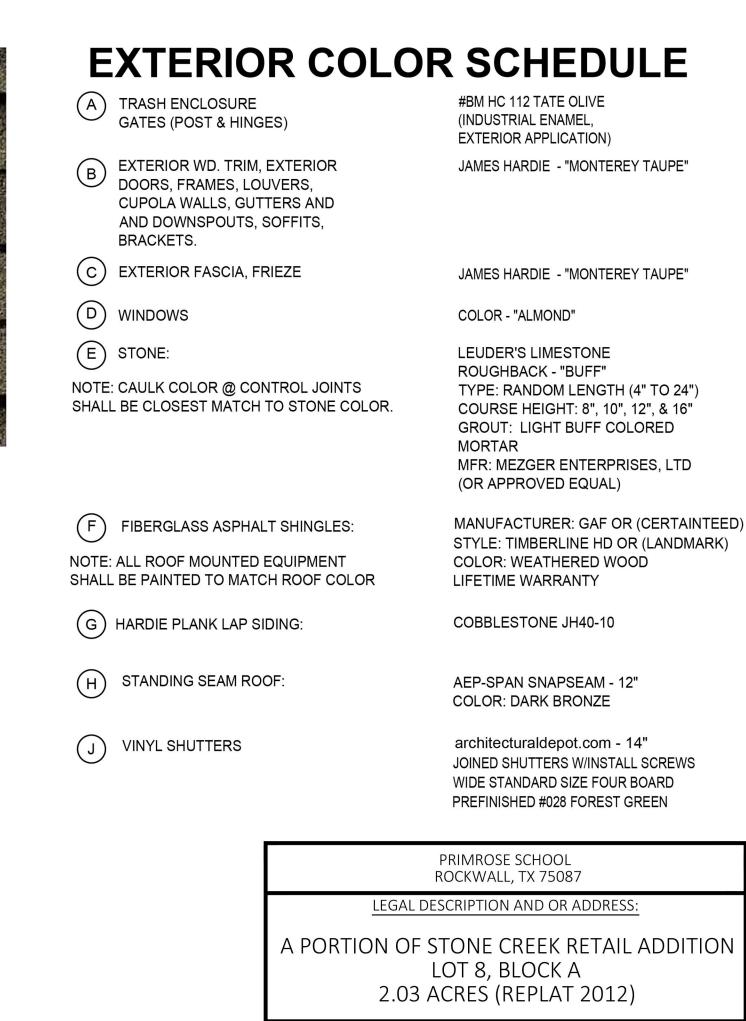
SHINGLES

STONE

MATERIAL PERCENTAGES

ELEVATION	TOTAL ELEVATION (SF)	TOTAL WINDOWS/ DOORS (SF)	TOTAL MATERIALS EXCLUDING WINDOWS/ DOORS (SF)	STONE (SF)	STONE (%)	SIDING (SF)	SIDING (%)
NORTH	1,231	161	1,070	295	28	675	63
SOUTH	1,231	219	1,012	278	27	652	64
WEST	1,801	326	1,475	653	44	614	42
					27	930	59

MATERIAL BOARD AND COLORED ELEVATION PRIMROSE SCHOOL BORDEAUX DRIVE & STONE CREEK DRIVE NORTH ROCKWALL, TX



OWNER: METROPLEX ACQUISITION FUND, LP 1717 WOODSTEAD CT STF 207

STE 207 THE WOODLANDS, TX 77380

APPLICANT: CLAYMOORE ENGINEERING, INC. 1903 CENTRAL DRIVE, SUITE #406 BEDFORD, TX 76021 PH: 817.281.0572

CASE NUMBER SP2020-005

I HEREBY CERTIFY THAT THE ABOVE AND FOREGOING SITE PLAN FOR A DEVELOPMENT IN THE CITY OF ROCKWALL, TEXAS, WAS APPROVED BY THE PLANNING AND ZONING COMMISSION OF THE CITY OF ROCKWALL ON THE _____ DAY OF

WITNESS OUR HANDS THIS _____ DAY OF

PLANNING AND ZONING COMMISSION, CHAIRMAN

DIRECTOR OF PLANNING AND ZONING

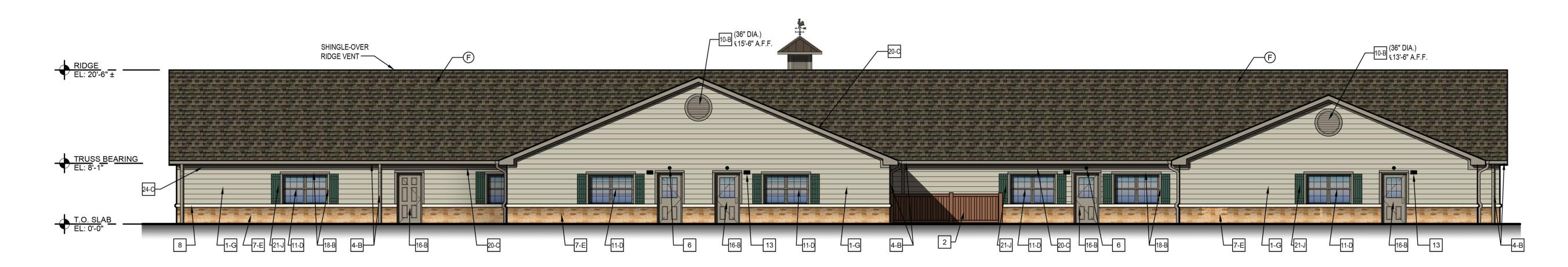
06/1/2020



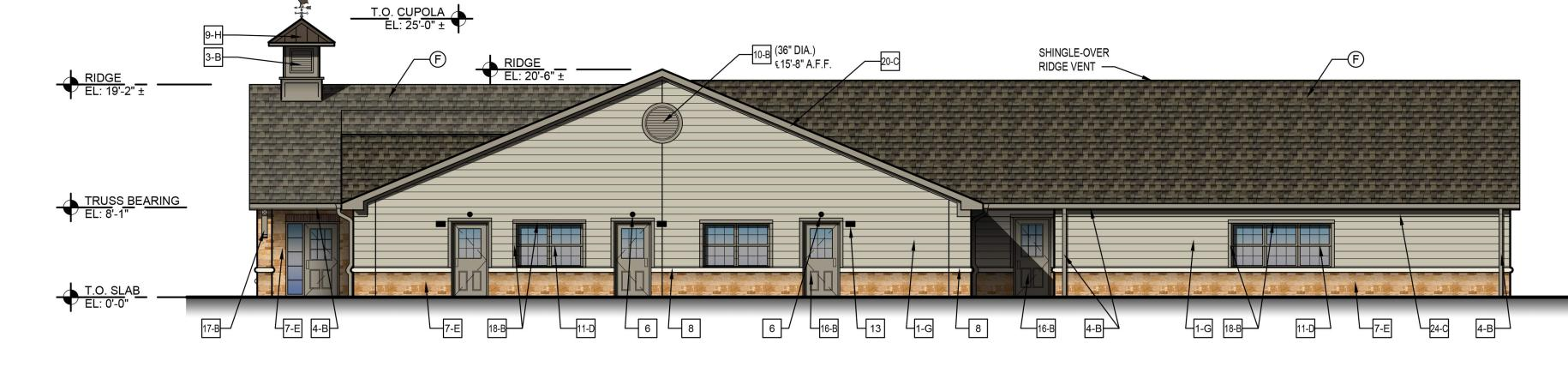


PROPOSED BUILDING FOR: PRIMROSE SCHOOL FRANCHISING COMPANY 3200 WINDY HILL ROAD, SUITE 1200E ATLANTA, GEORGIA 30339-5640

EAST ELEVATION



SOUTH ELEVATION



NORTH ELEVATION



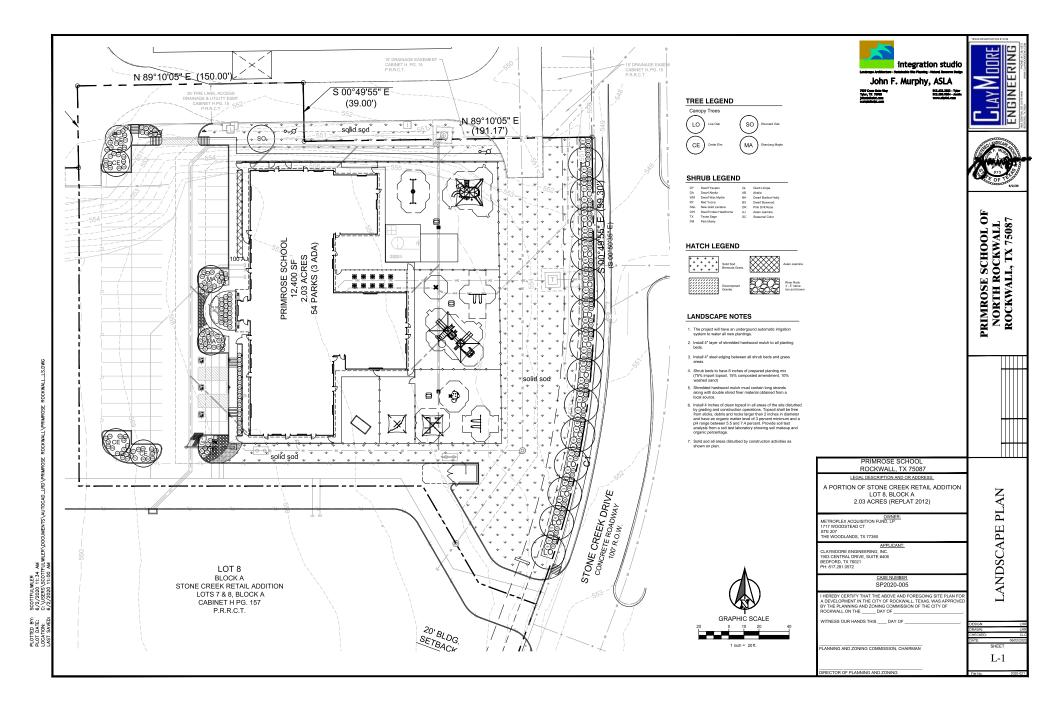
	PRIMROSE SCHOOL ROCKWALL, TX 75087
	LEGAL DESCRIPTION AND OR ADDRESS:
Н	A PORTION OF STONE CREEK RETAIL ADDITION LOT 8, BLOCK A 2.03 ACRES (REPLAT 2012)
EL: 19'-2" ±	OWNER: METROPLEX ACQUISITION FUND, LP 1717 WOODSTEAD CT STE 207 THE WOODLANDS, TX 77380
	APPLICANT: CLAYMOORE ENGINEERING, INC. 1903 CENTRAL DRIVE, SUITE #406 BEDFORD, TX 76021 PH: 817.281.0572
	CASE NUMBER SP2020-005
17-B	I HEREBY CERTIFY THAT THE ABOVE AND FOREGOING SITE PLAN FOR A DEVELOPMENT IN THE CITY OF ROCKWALL, TEXAS, WAS APPROVED BY THE PLANNING AND ZONING COMMISSION OF THE CITY OF ROCKWALL ON THE DAY OF
	WITNESS OUR HANDS THIS DAY OF
	PLANNING AND ZONING COMMISSION, CHAIRMAN
	DIRECTOR OF PLANNING AND ZONING

0

COLORED ELEVATIONS PRIMROSE SCHOOL

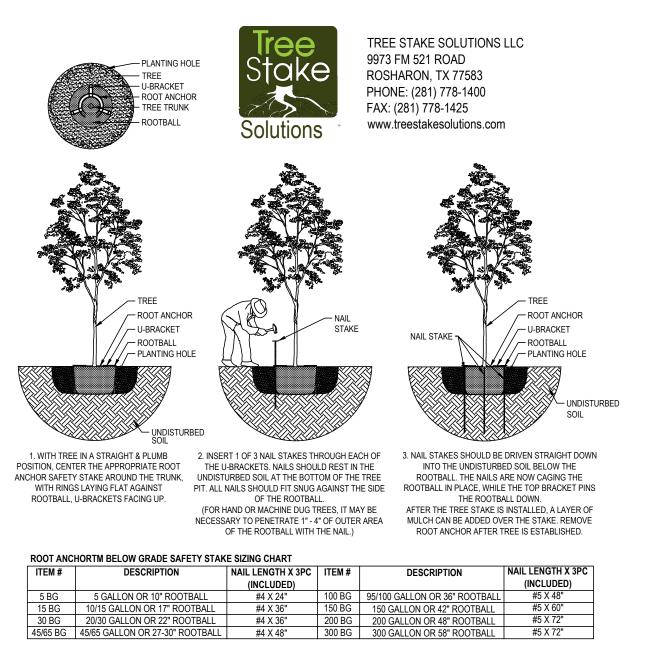
BORDEAUX DRIVE & STONE CREEK DRIVE NORTH ROCKWALL, TX 06/1/2020

SP2020-05



PLANT LIST

1	SO	Shumard Oak	Quercus shumardii	All Canopy trees to be minimum 4 inch o		
2	MA	Shantung Maple	Acer truncatum	at DBH - container grown 14' ht. 7' spread		
14	LO	Live Oak	Quercus virginiana			
4	CE	Cedar Elm	Ulmus crassifolia			
SHRUE	BS	Note: All shrubs are to be a min. of 5	gallon per City of Rockwall.			
24	DY	Dwarf Yaupon	llex vomitoria 'Nana'	5 gal. 36" oc		
16	DA	Dwarf Abelia	Abelia x grandiflora 'Ed. Goucher'	5 gal. 36" oc		
11	WM	Dwarf Wax Myrtle	Myrica pusilla	5 gal. 36" oc		
14	RY	Red Yucca	Hesperaloe parviflora	5 gal. 36" oc		
12	DIH	Dwarf Indian Hawthorne	Raphiolepis indica 'pinkie'	5 gal. 36" oc		
15	ТΧ	Texas Sage	Leucophyllum frutescens 'Silverado'	5 gal. 36" oc		
20	PM	Pink Muhly	Muhlenbergia capillaris	5 gal. 30" oc		
13	GL	Giant Liriope	Liriope gigantea	5 gal. 36" oc		
70	AB	Abelia	Abelia grandiflora	5 gal. 36" oc		
56	BH	Dwarf Burford Holly	llex cornuta 'Burfordii'	10 gal. 36" oc		
8	BX	Dwarf Boxwood	Buxus sempervirens suffruticosa	5 gal. 36" oc		
13	DR	Pink Drift Rose	Rosa 'Meijocos'	5 gal. 36" oc		
GROUI	NDCOVE	ERS				
100	AJ	Asian Jasmine	Trachelospermum asiaticum	1 gal. 18" oc		
76 sf	SC	Seasonal Color	To be selected at time of planting	1 gal. 18" oc		
6	NGL	New Gold Lantana	Lantana 'New Gold'	1 gal. 24" oc		



1 CANOPY TREE PLANTING SCALE: NONE

4" MULCH LAYER

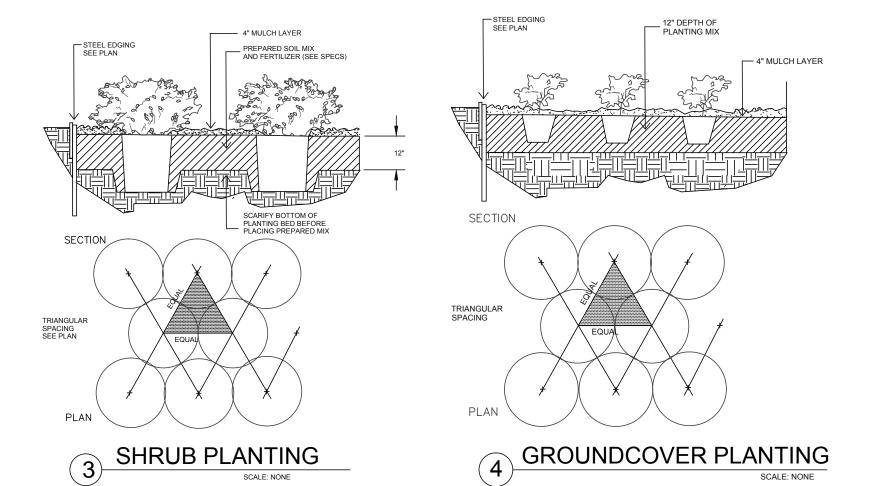
- NATIVE SOIL

City of Rockwall, Texas LANDSCAPE CALCULATIONS

Total Lot Area Landscape Area 15%	88,583 SF	Required 13,287 SF	Provided 24,445 SF (47.5%)
Street Buffer Trees	1 Shade tree 3" cal. per 50 LF of frontage	Required	Provided
Stone Creek Drive	315 LF	7	14
Parking Lot Landscap)e	Required	Provided
Parking Spaces 1 tree per 10 spaces	55 S	6	6

Tree Mitigation

No trees on site



n 4 inch cal. t. 7' spread

View Negration studio Latacape Architecture - Sustainable Site Planning - Natural Resource Design Appendix Process Gate Way Yay Cross Gate Way Yohnesiterint.com Scottesiterint.com	TEXAS REGISTRATION #14199 Image: state of the state of th
	PRIMROSE SCHOOL OF NORTH ROCKWALL ROCKWALL, TX 75087
PRIMROSE SCHOOL	
ROCKWALL, TX 75087 LEGAL DESCRIPTION AND OR ADDRESS: A PORTION OF STONE CREEK RETAIL ADDITION LOT 8, BLOCK A 2.03 ACRES (REPLAT 2012) OWNER: METROPLEX ACQUISITION FUND, LP 1717 WOODSTEAD CT STE 207 THE WOODLANDS, TX 77380 APPLICANT: CLAYMOORE ENGINEERING, INC. 1903 CENTRAL DRIVE, SUITE #406 BEDFORD, TX 76021 PH: 817.281.0572 CASE NUMBER SP2020-005 I HEREBY CERTIFY THAT THE ABOVE AND FOREGOING SITE PLAN FOR A DEVELOPMENT IN THE CITY OF ROCKWALL, TEXAS, WAS APPROVED BY THE PLANNING AND ZONING COMMISSION OF THE CITY OF ROCKWALL, TEXAS, WAS APPROVED BY THE PLANNING AND ZONING COMMISSION OF THE CITY OF ROCKWALL, TEXAS, WAS APPROVED BY THE PLANNING AND ZONING COMMISSION OF THE CITY OF ROCKWALL, TEXAS, WAS APPROVED BY THE PLANNING AND ZONING COMMISSION OF THE CITY OF	LANDSCAPE DETAILS
WITNESS OUR HANDS THIS DAY OF	DESIGN: LRF DRAWN: LRF CHECKED: CLC DATE: 06/02/2020 SHEET L-2
DIRECTOR OF PLANNING AND ZONING	File No. 2020-021

PRIMROSE SCHOOL	
ROCKWALL, TX 75087	

LEGAL DESCRIPTION AND OR ADDRESS:

A PORTION OF STONE CREEK RETAIL ADDITION LOT 8, BLOCK A 2.03 ACRES (REPLAT 2012)

OWNER: METROPLEX ACQUISITION FUND, LP 1717 WOODSTEAD CT STE 207 THE WOODLANDS, TX 77380

APPLICANT:

CLAYMOORE ENGINEERING, INC. 1903 CENTRAL DRIVE, SUITE #406 BEDFORD, TX 76021 PH: 817.281.0572

CASE NUMBER SP2020-005

I HEREBY CERTIFY THAT THE ABOVE AND FOREGOING SITE PLAN FOR A DEVELOPMENT IN THE CITY OF ROCKWALL, TEXAS, WAS APPROVED BY THE PLANNING AND ZONING COMMISSION OF THE CITY OF ROCKWALL ON THE _____ DAY OF

WITNESS OUR HANDS THIS _____ DAY OF

PLANNING AND ZONING COMMISSION, CHAIRMAN

DIRECTOR OF PLANNING AND ZONING

	0.5	0.6	0.8	0.7	0.5	0.5	0.4	0.3	0.3	0.2	
	0.6	0.9	+1.2	+1.1	0.8	0.7	+0.6	0.4	+0.3	⁺ 0.2	+
	0.9										
	⁺ 1.1	⁺ 1.5	2.2	2.0	⁺ 1.3	+1.0	0.9	0.6	0.4	⁺ 0.3	
	⁺ 1.2 ⁺ 1.5	⁺ 2.4	4.0	⁺ 3.3	1.8	⁺ 1.3	+1.1	0.7	⁺ 0.4	⁺ 0.3	+
	1.6 2.0	2.7	4.7	⁺ 3.7	⁺ 2.4	fr.7	↓ 3	+0.8	0.5	⁺ 0.4	
	2.0	⁺ 2.7	⁺ 5.0	4.0	⁺ 2.6	⁺ 2.1	⁺ 1.5	0.9	0.6	0.5	+
	2.2			2							Γ
+		2.8) 5.0	4.1	2.7	2.2	1.6	1.0	0.6	⁺ 0.4	
4 *	2.0 2.2	2.9	⁺ 5.1	⁺ 4.1	⁺ 2.6	⁺ 1.9	+1.5	+1.1	+0.7	⁺ C.5	
	1.7 1.9	2.8	⁺ 4.5	⁺ 3.9	2.3	+1.7	⁺ 1.5	+1.1	+0.8	⁺ C.8	
	1.6	2.4	+3.4	+3.1	⁺ 2.1	⁺ 1.7	⁺ 1.5	+1.2	+1.2	+2.1	
											C
	1.6 1.8	2.3	3.5	3.3	2.2	1.7	⁺ 1.5	1.3	1.3	⁺ 2.7	1
	1.6 ⁺ 1.9	2.7	4.8	⁺ 4.4	⁺ 2.5	+1.8	+1.6	+1.2	⁺ 1.0	+ 1.3	
	1.8 2.3	2.8	4.5	4.1	2.7	2.2	+1.7	1.2	⁺⁺ 0.9	+1.0	
	2.1	2.7	4.9	⁺ 4.5	2.7	2.4	⁺ 1.8	1.2	0.8	• • • • • •	
	2.1	2.7	4.8	T2	2.7	⁺ 2.3	⁺ 1.7	1.2	⁺ 0.9	+0.8	-
	1.8	2.7	5.0	4.6	2.6	⁺ 1.9	⁺ 1.6	1.3			٦
		2.1	5.0	4.0	2.0	1.9	1.0	1.3			_
	⁺ 1.5 ⁺ 1.7	2.4	3.8	⁺ 3.6	2.2	+1.6	+1.5	+1.3		⁺ 3.6	С
	1.5 1.5	⁺ 1.9	2.8	⁺ 2.6	⁺ 1.8	+1.5	1.4	1.3	+1.5	⁺ 3.2	
	⁺ 1.4 ⁺ 1.5	2.0	2.8	2.5	+1.8	⁺ 1.5	1.4	1.2	+1,4	+3.1	C
	1.5 1.7	2.5	3.8	3.3	2.1	⁺ 1.5	1.4	1.2	1.0 5	⁺ 1.4	
	1.62.0	2.8	5.2	4.2	2.4	⁺ 1.8	1.4	⁺ 1.0	+0.7	⁺ 0 .6	
	1.9 2.4	2.8	4.9	⁺ 3.9	⁺ 2.7	⁺ 2.1	⁺ 1.5	+1.0	+0.6	+ C.4	
	2.1	+2.7	4 .9	2 ⁺ _{3.9}	2.6	2.2	⁺ 1.5	0.9	⁺⁺ 0.6	0.9	+
	1.9 2.2	+2.7	4.5	⁺ 3.6	⁺ 2.5	 1.8	↓ 1.4	⁺ 0.9	⁺ 0.6	⁺ 0.8	
	 1.5 ⁺ 1.6	2.5		÷3.6		1.4			-+0.5	±0.5	

Schedu	ıle				
Symbol	Label	Qty	Catalog Number	Description	Wattage
	T2	3	PFPRV-1-C25-T4-20-0	Double Head D180 Cooper Lighting Solutions PRV Prevail Series Pole & Fixture Combo LED Area Unit w/Type 4ME Distribution (20ft. Pole w/2ft. Base)	192
	С	16	XTOR3B	Cooper Lighting Solutions Lumark XTOR3 Series Wall Mounted Wallpack Unit (7ft. Fixture Mounting Height)	25.5
\Box	D	2	H7ICT / RL560WH9930	Eaton Halo Brand H7ICT Series Insulated Ceiling Recessed Housing w/ TCP LED14 Series Downlight Module Unit	13.5

Statistics						
Description	Symbol	Avg	Мах	Min	Max/Min	Avg/Min
Property Line Light Levels	+	0.6 fc	3.2 fc	0.0 fc	N/A	N/A
Site Light Levels	+	1.1 fc	13.4 fc	0.0 fc	N/A	N/A

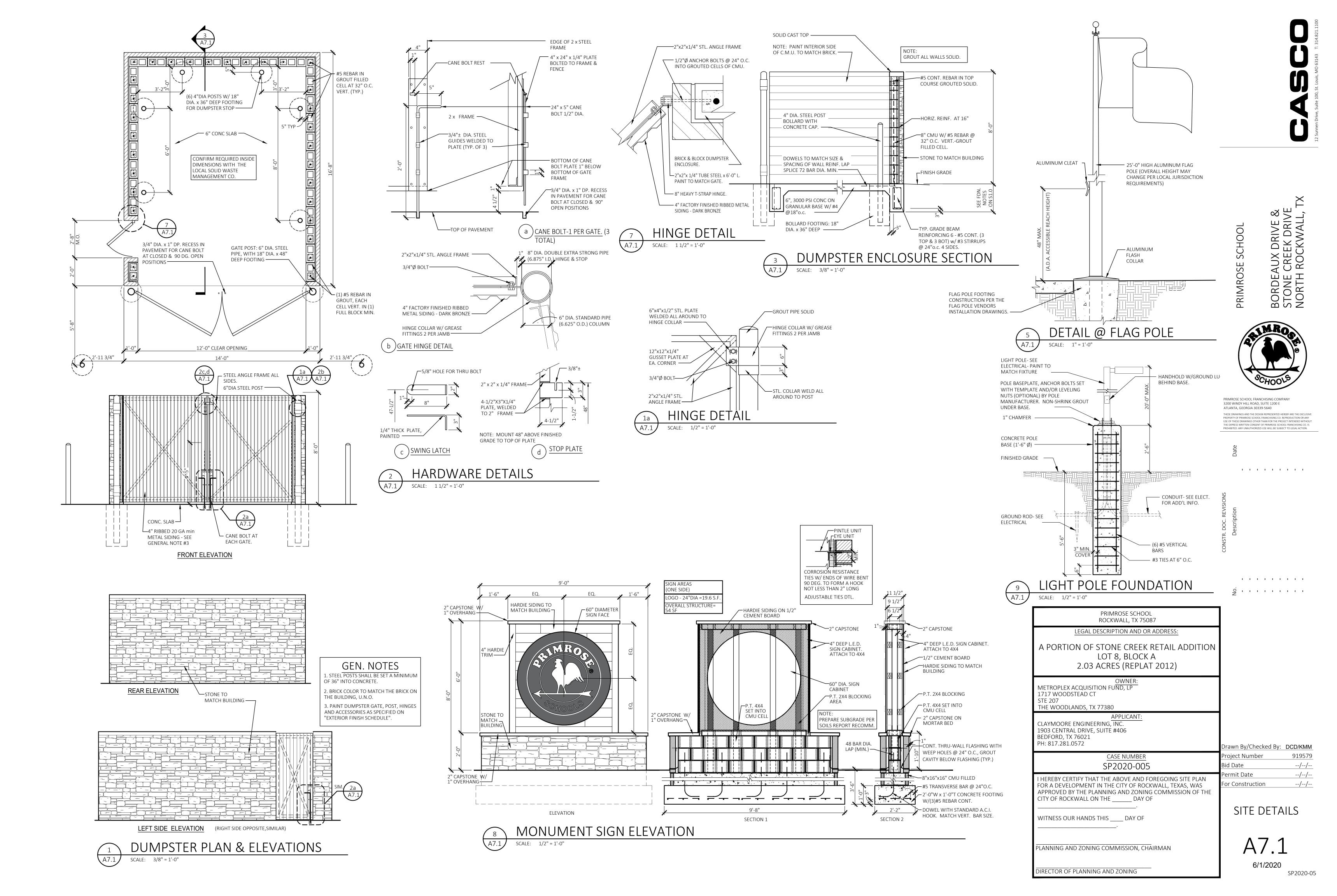


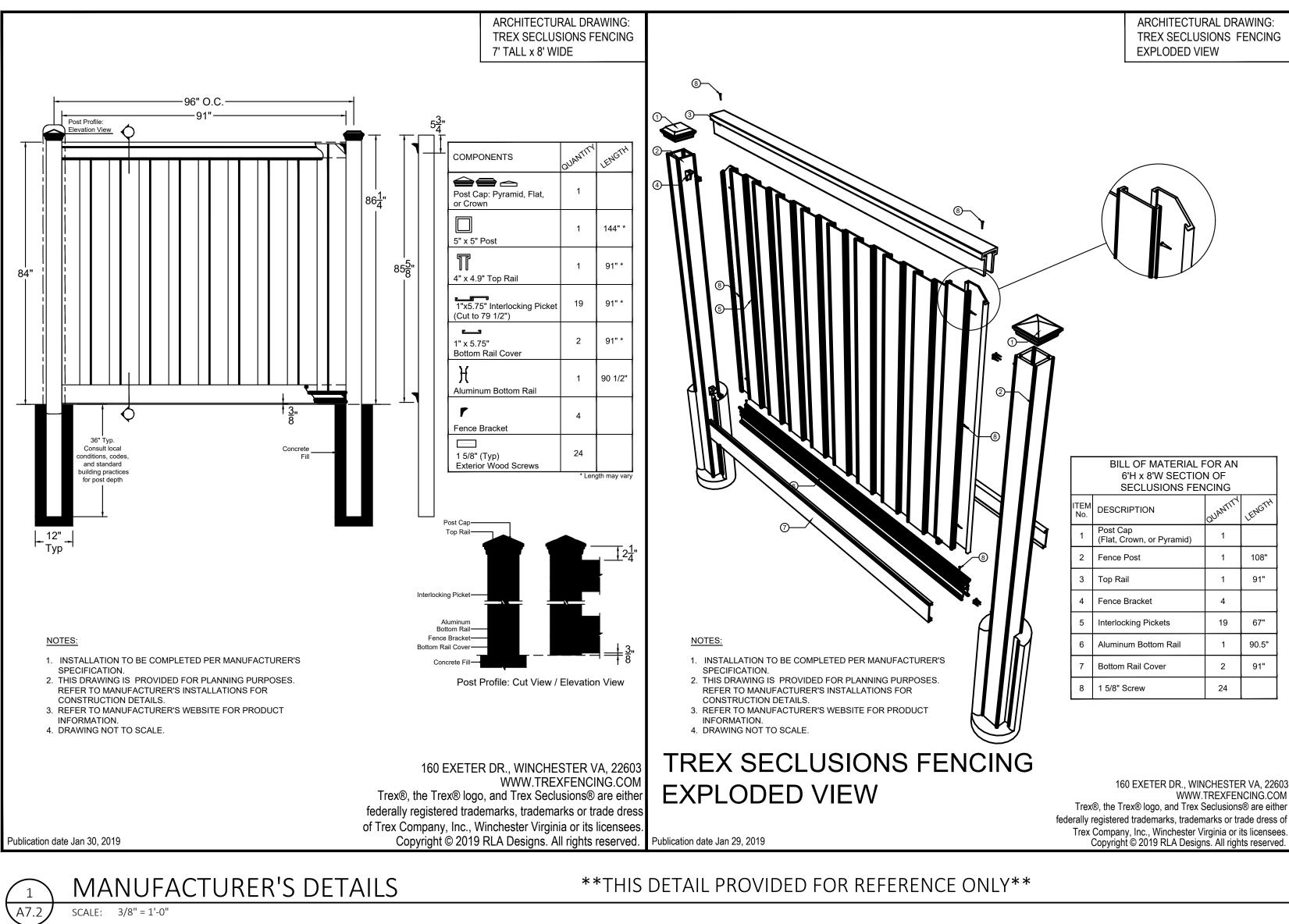
LIGHTING

₽

Designer Adam Carrier Date 5/29/2019 Scale Not to Scale Drawing No.

Summary









N N

	•
PRIMROSE SCHOOL ROCKWALL, TX 75087	
LEGAL DESCRIPTION AND OR ADDRESS:	
A PORTION OF STONE CREEK RETAIL ADDITION LOT 8, BLOCK A 2.03 ACRES (REPLAT 2012)	
OWNER: METROPLEX ACQUISITION FUND, LP 1717 WOODSTEAD CT STE 207 THE WOODLANDS, TX 77380	
APPLICANT: CLAYMOORE ENGINEERING, INC. 1903 CENTRAL DRIVE, SUITE #406 BEDFORD, TX 76021 PH: 817.281.0572	Drawn By/Checked By: DCD/KMM
CASE NUMBER	Project Number 919579
SP2020-005	Bid Date//
I HEREBY CERTIFY THAT THE ABOVE AND FOREGOING SITE PLAN FOR A DEVELOPMENT IN THE CITY OF ROCKWALL, TEXAS, WAS APPROVED BY THE PLANNING AND ZONING COMMISSION OF THE CITY OF ROCKWALL ON THE DAY OF	Permit Date// For Construction//
WITNESS OUR HANDS THIS DAY OF	SITE DETAILS
PLANNING AND ZONING COMMISSION, CHAIRMAN	A7.3
DIRECTOR OF PLANNING AND ZONING	6/1/2020 SP2020-05



June 2, 2020

Mr. David Gonzales City of Rockwall 385 S. Goliad Street Rockwall, TX 75087 Phone: 972.772.6434

Re: Site Plan - SP2020-005 Primrose Rockwall - Variance Request Letter

Dear Mr. Gonzales,

Primrose School of Rockwall has plans to develop a 2.03 acres site located generally at the NWC of Bordeaux Drive and Stone Creek Drive. The site is platted as Lot 8 Block A of the Stone Creek Retail Addition

VARIANCE REQUEST DETAILS:

The applicant is requesting approval to provide two (2) compensatory for each variance listed below.

Variance #1: Allow the building to exceed the maximum percentage for cementitious lap siding on the North, South and East elevations.

Compensatory Measures;

- Added cupola with weather vane to the west elevation
- Clad the front entry in stone (brings the stone percentage for the elevation to double the requirement.)

Variance #2: Allow the North and South elevations to not meet the articulation standards for horizontal elevations.

Compensatory Measures;

- Added (4) gables to project above wall height to West Elevation (in addition to entry feature which is required.)
- Added decorative shutters to the West and East Elevations

Thank you and please call if you have any comments or need additional information.

Sincerely,

Clay Cristy, PE



June 2, 2020

Mr. David Gonzales City of Rockwall 385 S. Goliad Street Rockwall, TX 75087 Phone: 972.772.6434

Re: Site Plan- Primrose Rockwall- SP2020-005

Dear Mr. Gonzales:

This letter is to specify the timing of the corner enhanced amenity (Ord No. 09-01, PD 70 Development Plan), which will be located at the southeast corner of the development. The corner enhanced amenity will be a part of the future development of the adjacent parcel and will not be constructed with the proposed Primrose School. The amenity will be developed at a later time with the future development of the site.

Thank you and please call if you have any comments or need additional information.

Sincerely,

L 4

Clay Cristy, PE



CITY OF ROCKWALL PLANNING AND ZONING COMMISSION CASE MEMO

PLANNING AND ZONING DEPARTMENT 385 S. GOLIAD STREET • ROCKWALL, TX 75087 PHONE: (972) 771-7745 • EMAIL: PLANNING@ROCKWALL.COM

TO:	Planning and Zoning Commission
DATE:	June 6, 2020
APPLICANT:	Mallory Laremore
CASE NUMBER:	SP2020-009; Site Plan for 1006 Ridge Road (Chicago Title)

<u>SUMMARY</u>

Discuss and consider a request by Mallory Laremore on behalf of Corby Bell and Mandy Norman for the approval of a <u>Site Plan</u> for an office building on a 0.330-acre tract of land identified as Tract 23 of the B. J. T. Lewis Survey, Abstract No. 255, City of Rockwall, Rockwall County, Texas, zoned Planned Development District 53 (PD-53) for Residential-Office (RO) District land uses, situated within the Scenic Overlay (SOV) District, addressed 1006 Ridge Road, and take any action necessary.

BACKGROUND

The subject property was annexed by the City Council on June 20, 1959 by *Ordinance No. 59-02*. Based on the City's historic zoning maps the subject property was zoned Single-Family 2 (SF-2) District as of January 3, 1972. This designation was changed to Single-Family 10 (SF-10) District as of May 16, 1983. On July 1, 2003, the subject property was rezoned from Single-Family 10 (SF-10) District to Planned Development District 53 (PD-53) for Residential-Office (RO) District land uses by *Ordinance No. 02-33*. According to the Rockwall Central Appraisal District (RCAD), a 1,254 SF single-family home (*1,106 SF of Living Area*) was constructed on the property in 1980. Staff should point out that this is one (1) of the two (2) single-family homes left in Planned Development District 53 (PD-53) that has not been converted to a non-residential land use.

Prior to May 12, 2020, City staff had received complaints that a business had opened up at 1006 Ridge Road without receiving a Certificate of Occupancy (CO) or converting the property to accommodate a non-residential land use (*i.e. employees were parking on adjacent properties and on more than one* [1] occasion people accessing the property utilized the residential driveway on the property directly west of the subject property). Staff should also note that several phone calls between representatives of the business and staff had transpired prior to receiving these complaints and that staff had explained to the property owner what steps would be required to legally operate a business on the property. Based on this information, on May 12, 2020, City staff hand delivered a cease and desist letter to Mallory Laremore. This letter outlined the steps the property owner needed to complete prior to being able to commence operating the business on the subject property. In accordance with this letter, the applicant has submitted a site plan.

<u>PURPOSE</u>

The applicant -- *Mallory Laremore* -- is requesting the approval of a site plan for the purpose of converting an existing single-family home into an office in a Residential-Office (RO) District.

ADJACENT LAND USES AND ACCESS

The subject property is addressed as 1006 Ridge Road. The land uses adjacent to the subject property are as follows:

<u>North</u>: Directly north of the subject property is Summit Ridge Drive, which is identified as a *Minor Collector* on the City's Master Thoroughfare Plan contained within the OURHometown Vision 2040 Comprehensive Plan. Beyond this is a vacant 0.651-acre parcel of land (*i.e. Lot 3, Block A, Lee Rhoades Subdivision*) zoned Planned Development District 53 (PD-53) for Residential-Office (RO) District land uses. North of this parcel of land is the L & W Subdivision, which is zoned Single-Family 10 (SF-10) District and consists of 13 single-family residential lots.

- <u>South</u>: Directly south of the subject property are one (1) single-family home and eight (8) single-family homes that have been converted to office buildings (*i.e. Michael E. Goodman Attorney's Office, the Pregnancy Center, Gussio Law Office, Behavioral Transformations Counseling Center, Dyer Insurance Office, RTB Services, LLC, Allstate Insurance Office, and Rockwall Counseling and Wellness). All of these properties are zoned Planned Development District 53 (PD-53) for Residential-Office (RO) District land uses.*
- *East*: Directly east of the subject property is Ridge Road, which is identified as a M4U (*major collector, four [4] lane, undivided roadway*) on the City's Master Thoroughfare Plan contained in the OURHometown Vision 2040 Comprehensive Plan. Directly east of this is retail store with gasoline sales (*i.e. 7/11 Gas Station*) that is zoned Commercial (C) District. Beyond this is S. Goliad Street, which is designated as a P6D (*principal arterial, six [6] lane divided roadway*) on the City's Master Thoroughfare Plan.
- <u>West</u>: Directly west of the subject property is Ridge Road Village, which is zoned Single-Family 10 (SF-10) District and consists of 185 single-family residential lots on ~79.21-acres.

DENSITY AND DIMENSIONAL REQUIREMENTS

The applicant is proposing to convert the existing 1,254 SF single-family home into an office building. The site plan shows that the applicant will be constructing a 24-foot cross access easement extending from Summit Ridge Drive and connecting into the adjacent property (*i.e. 1008 Ridge Road*). Located off of the 24-foot cross access easement will be nine (9) parking spaces, which exceeds the required parking of one (1) parking space per 300 SF of building area (*i.e. required parking is five [5] parking spaces*). In addition, the applicant will be paving the remaining five (5) foot joint access drive located along the southern property line, and which is shared between the subject property and 1008 Ridge Road. The existing residential driveway, fronting onto Ridge Road, currently serving the single-family home on the subject property will be removed with this project.

With the exception of the variances being requested the submitted site plan and landscape plan generally conform to the technical requirements contained within the UDC for a property located within Planned Development District 53 (PD-53) and designated for Residential-Office (RO) District land uses. A summary of the density and dimensional requirements for the subject property are as follows:

Ordinance Provisions	Zoning District Standards	Conformance to the Standards
Minimum Lot Area	6,000 SF	14,374.80 SF; In Conformance
Minimum Lot Frontage	60'	50.49'; Lot of Record Conformance
Minimum Lot Depth	100′	170.78'; In Conformance
Minimum Front Yard Setback	25′	30.4'; In Conformance
Minimum Rear Yard Setback	30'	x>87'; In Conformance
Minimum Side Yard Setback	10′	16.6'; In Conformance
Minimum Side Yard Setback Adjacent to a Street	20'	13.5'; Legal Non-Conforming
Maximum Building Height	36′	28'; In Conformance
Max Building/Lot Coverage	40%	8.4%; In Conformance
Minimum Number of Parking Spaces	1/300 SF [5]	9 Parking Spaces; In Conformance
Minimum Landscaping Percentage	30%	52.31%; In Conformance
Maximum Impervious Coverage	75%-80%	38.60%; In Conformance

TREESCAPE PLAN

The proposed site plan does not show the removal of any existing trees on the subject property.

CONFORMANCE WITH THE CITY'S CODES

According to the Unified Development Code (UDC), "(t)he Residential-Office (RO) District is a zoning district intended to recognize the existence of older residential areas of the City, where larger houses have been or can be converted from single-family or multi-family residences to low-intensity office uses in order to extend the economic life of these structures, and to allow the owners to justify the expenditures for repairs and modernization." In this case, the single-family home at 1006 Ridge Road is situated on Ridge Road at the corner of Summit Ridge Drive and Ridge Road, which carries traffic volumes that are typically

higher than normal for a single-family home. In addition, the subject property is a part of Planned Development District 53 (PD-53), which was established to allow properties fronting onto Ridge Road the ability to convert to a low intensity office land use from a single-family land use. This flexibility was intended to extend the useful life of these properties while providing a lowintensity transition from a major roadway to an existing single-family neighborhood.

VARIANCES/EXCEPTIONS REQUESTED BY THE APPLICANT

The applicant is not requesting any variances or exceptions with this request; however, staff has asked the applicant to forego the required screening adjacent to the residential property directly west of the subject property to plant accent trees (*i.e. crape* myrtle) on five (5) foot centers along the western property line. According to Subsection 08.04, Non-Residential Fences, of Article 08, Landscape and Fence Standards, of the Unified Development Code (UDC), "... wood fences proposed in a Residential-Office (RO) District ... shall be permitted on properties that have adjacency with a residential zoning district, residentially used property, or a property that has an existing wood fence." The purpose behind staff's request is tied to an agreement that was made with the property owner at 109 Summit Ridge Drive during the site planning process for 1010 Ridge Road (Case No. SP2015-014). During this site plan case, staff met with the property owner at 109 Summit Ridge Drive to talk about issues that the property owner was having concerning vehicles using their residential driveway to access 1008 Ridge Road. To remedy this situation, the property owner asked the owners of 1010 Ridge Road to plant accent trees on five (5) foot centers along their western property line. The City also secured permission from the property owner at 1008 Ridge Road to continue this screening scheme to the edge of the property line at 1006 Ridge Road. At the time, the intent was to add this same screening scheme to 1006 Ridge Road when the property was converted to an office land use. Staff has recently spoke to the property owner at 1006 Ridge Road, who has stated that he would like the accent trees planted in lieu of the screening required by the Unified Development Code (UDC). With all this being said, staff does not have the ability to administratively grant this variance, and this request will require approval from the Planning and Zoning Commission.

CONFORMANCE WITH OURHOMETOWN VISION 2040 COMPREHENSIVE PLAN

According to the Future Land Use Plan contained in the OURHometown Vision 2040 Comprehensive Plan, the subject property is located within the <u>South Lakeshore District</u> and is designated for <u>Live/Work</u> land uses. According to the <u>District Strategies</u> for this district, "(t)he live/work designations in this district are intended to provide a low intensity transition from residential to office for properties that front onto Ridge Road [*FM-740*]." In this case, the applicant's request appears to conform with all applicable guidelines of the Comprehensive Plan.

ARCHITECTURAL REVIEW BOARD (ARB):

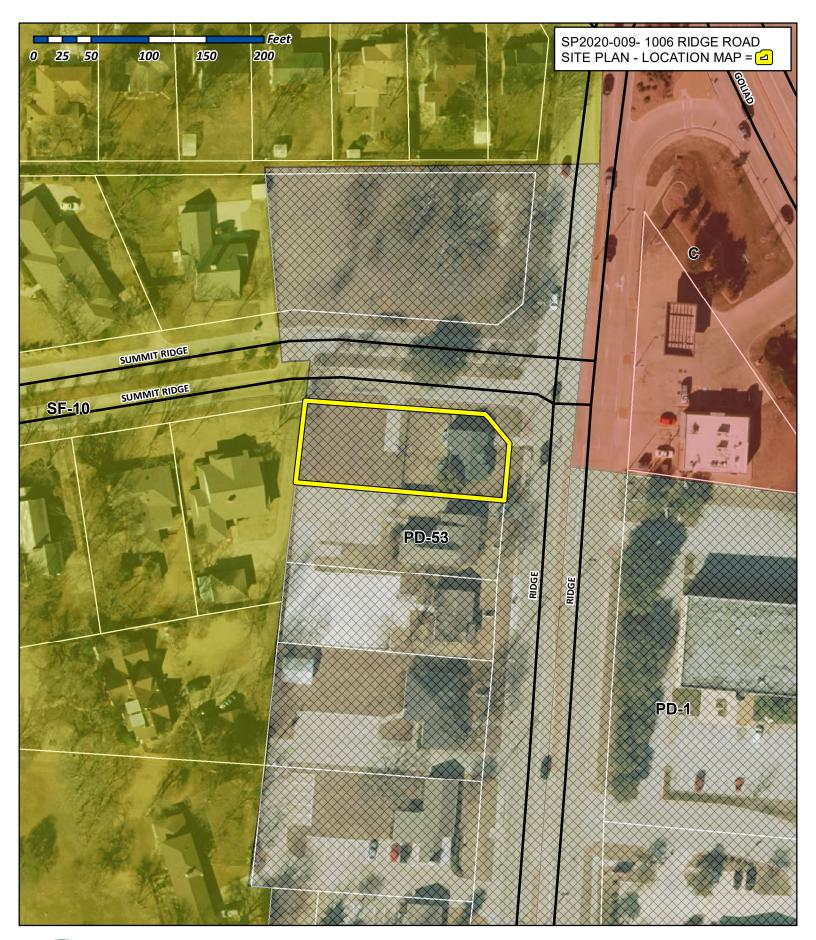
Since the applicant is not requesting to change the appearance of the existing single-family home no recommendation was required from the Architectural Review Board (ARB).

CONDITIONS OF APPROVAL

If the Planning and Zoning Commission chooses to recommend approval of the applicant's request for a site plan to convert a single-family home into an office building, then staff would propose the following conditions of approval:

- (1) Prior to the issuance of a Certificate of Occupancy (CO) the applicant will need to plat the property in conformance to the approved site plan and dedicate all the required access easements;
- (2) Any construction resulting from the approval of this site plan shall conform to the requirements set forth by the Unified Development Code (UDC), the International Building Code (IBC), the Rockwall Municipal Code of Ordinances, city adopted engineering and fire codes and with all other applicable regulatory requirements administered and/or enforced by the state and federal government.

DEVELOPME' T APPLICA City of Rockwall Planning and Zoning Department 385 S. Goliad Street Rockwall, Texas 75087	NOTE: THE APPLICATION IS NOT CONSIDERED ACCEPTED BY THE CITY UNTIL THE PLANNING DIRECTOR AND CITY ENGINEER HAVE					
Please check the appropriate box below to indicate the type of devel	opment request [SELECT ONLY ONE BOX]:					
Platting Application Fees: [] Master Plat (\$100.00 + \$15.00 Acre) ¹ [] Preliminary Plat (\$200.00 + \$15.00 Acre) ¹ [] Final Plat (\$300.00 + \$20.00 Acre) ¹ [] Replat (\$300.00 + \$20.00 Acre) ¹ [] Amending or Minor Plat (\$150.00) [] Plat Reinstatement Request (\$100.00) Site Plan Application Fees: [√] Site Plan (\$250.00 + \$20.00 Acre) ¹ [] Amended Site Plan/Elevations/Landscaping Plan (\$100.00)	<pre>Zoning Application Fees: [] Zoning Change (\$200.00 + \$15.00 Acre) ¹ [] Specific Use Permit (\$200.00 + \$15.00 Acre) ¹ [] PD Development Plans (\$200.00 + \$15.00 Acre) ¹ Other Application Fees: [] Tree Removal (\$75.00) [] Variance Request (\$100.00) Notes: ¹: In determining the fee, please use the exact acreage when multiplying by the per acre amount. For requests on less than one acre, round up to one (1) acre.</pre>					
PROPERTY INFORMATION [PLEASE PRINT]						
Address 1006 Richge Road Subdivision Richge Road Village Add	Lot 3 Block					
General Location						
ZONING, SITE PLAN AND PLATTING INFORMATION [PLEASI	E PRINT]					
Current Zoning Residential	Current Use Renorating for Office Use					
Proposed Zoning COmmercial	Proposed Use Office Bldg					
Acreage 30 Lots [Current]	Lots [Proposed]					
	the passage of <u>HB3167</u> the City no longer has flexibility with regard to its approval					
process, and failure to address any of staff's comments by the date provided on						
OWNER/APPLICANT/AGENT INFORMATION [PLEASE PRINT/CH						
[] Owner COY by Bell	[] Applicant					
Contact Person Manay Dorman 2	Contact Person Mallony Lavemore Address 1006 Richoje Road					
Address 1006 Richge Road	Address 1000 (LICIC) E ROAC					
City, State & Zip ROCKWAII, TX 75087 Phone 214 535 3382	City, State & Zip DOCKWAII, TX 75087 Phone 972 977 5442					
E-Mail Mandy & dormanbell. com	E-Mail Mallory @ Cttxeast. Com					
NOTARY VERIFICATION [REQUIRED] Before me, the undersigned authority, on this day personally appeared Corby Bell [Owner] the undersigned, who stated the information on this application to be true and certified the following:						
"I hereby certify that I am the owner for the purpose of this application; all information submitted herein is true and correct; and the application fee of $\frac{210^{\circ}}{200}$, to cover the cost of this application, has been paid to the City of Rockwall on this the 1 day of ADTIL, 2020. By signing this application, I agree that the City of Rockwall (i.e. "City") is authorized and permitted to provide information contained within this application to the public. The City is also authorized and permitted to reproduce any copyrighted information submitted in conjunction with this application, if such reproduction is associated or in response to a request for public information."						
Given under my hand and seal of office on this the $17+10$ day of $April$	Notary ID #130531192					
Owner's Signature	My Commission Expires February 12, 2024					
Notary Public in and for the State of Texas	My Commission Expires 02/12/2024					
DEVELOPMENT APPLICATION . CITY OF ROCKWALL . 385 SOUTH GOLIAD	STREET • ROCKWALL, TX 75087 • [P] (972) 771-7745 • [F] (972) 771-7727					





City of Rockwall

Planning & Zoning Department 385 S. Goliad Street Rockwall, Texas 75032 (P): (972) 771-7745 (W): www.rockwall.com The City of Rockwall GIS maps are continually under development and therefore subject to change without notice. While we endeavor to provide timely and accurate information, we make no guarantees. The City of Rockwall makes no warranty, express or implied, including warranties of merchantability and fitness for a particular purpose. Use of the information is the sole responsibility of the user.



